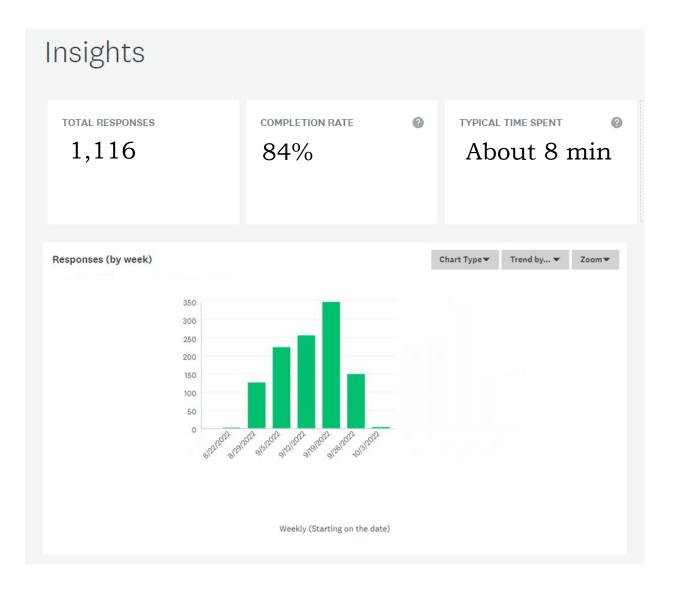
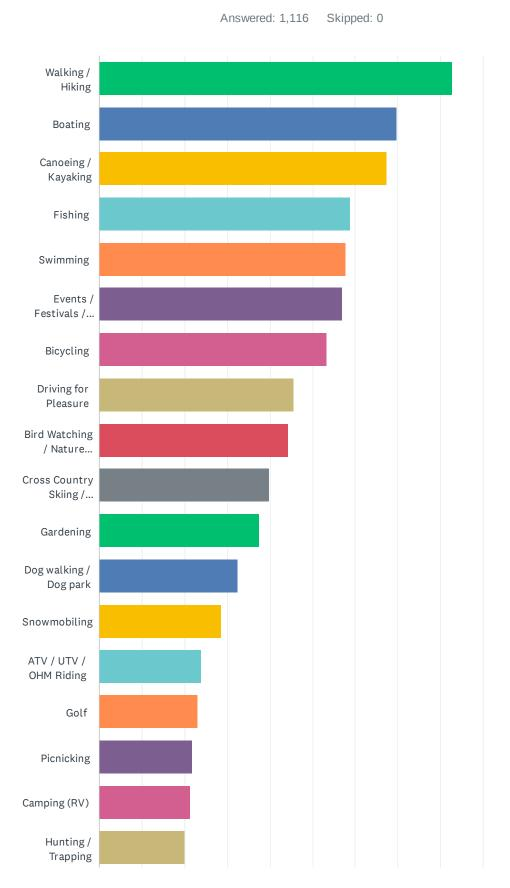
Vilas County 2022 Outdoor Recreation Plan Survey

## Summary of Survey Responses with Comments





# Q1 Which recreational activities did you participate in during 2021? (Choose all that apply.)





0%	10%	20%	30%	40%	50%	60%	70%	80%	90%	100%

ANSWER CHOICES	RESPONSES	
Walking / Hiking	82.80%	924
Boating	69.71%	778
Canoeing / Kayaking	67.38%	752
Fishing	58.78%	656
Swimming	57.71%	644
Events / Festivals / Fairs	56.99%	636
Bicycling	53.23%	594
Driving for Pleasure	45.61%	509
Bird Watching / Nature Viewing	44.27%	494
Cross Country Skiing / Snowshoeing	39.87%	445
Gardening	37.54%	419
Dog walking / Dog park	32.35%	361
Snowmobiling	28.49%	318
ATV / UTV / OHM Riding	23.84%	266
Golf	23.03%	257
Picnicking	21.77%	243
Camping (RV)	21.42%	239
Hunting / Trapping	20.07%	224
Water skiing	19.44%	217
Tennis / Pickleball	16.04%	179
Playground Usage	15.32%	171
Running	12.10%	135
Camping (tent)	12.10%	135
Downhill Skiing / Snowboarding	11.92%	133
Archery / Sport Shooting	11.83%	132
Sledding	11.56%	129
Ice Skating	9.95%	111
Horse Riding	8.60%	96
Camping (primitive)	6.09%	68
Winter fat biking	5.65%	63
Disc Golf	4.57%	51
Baseball / Softball / T-ball	4.39%	49

Basketball Geocaching / Letterboxing	2.60% 2.60%	29 29
Soccer	1.88%	21
Volleyball	1.70%	19
Pokémon GO	0.99%	11
Inline Skating	0.99%	11
Skateboarding	0.90%	10
Total Respondents: 1,116		

#	OTHER (PLEASE SPECIFY)	DATE
1	mountain biking and using the paved trails, snowshoeing	10/3/2022 9:59 AM
2	Improve facilities on Cranberry Island	10/1/2022 11:35 AM
3	None	10/1/2022 9:17 AM
4	Biking	10/1/2022 8:55 AM
5	Flea Market's and green markets	9/30/2022 3:09 PM
6	sailing	9/30/2022 10:38 AM
7	River tubing	9/28/2022 9:22 PM
8	Sailing	9/28/2022 8:24 PM
9	Sailing	9/28/2022 8:05 PM
10	stargazing (light pollution matters) paddleboarding concerts - outdoor sailing	9/28/2022 4:31 PM
11	Motorcycle riding	9/27/2022 12:31 PM
12	Lake water observation testing & chemistry	9/27/2022 9:47 AM
13	Dirt biking	9/25/2022 10:21 PM
14	Snowshoeing	9/25/2022 4:01 PM
15	Paddle boarding	9/25/2022 8:18 AM
16	historic destination	9/25/2022 7:40 AM
17	mushrooming	9/25/2022 7:32 AM
18	photography	9/24/2022 10:03 PM
19	botany - wildflowers	9/24/2022 7:40 PM
20	Snowmobile clubs could really use some help grading joint trails between ATV and snowmobile seasons. AT^V clubs just do not leave trails even remotely usable.	9/23/2022 10:44 AM
21	Canpfire cookingDid most of this at home.	9/22/2022 1:24 PM
22	Paddle Boarding, star gazing,	9/20/2022 8:01 PM
23	Snowshoeing	9/20/2022 3:45 PM
24	Fishing, Musky tournament	9/20/2022 3:00 PM
25	Sailing	9/20/2022 11:27 AM
26	Sailing	9/20/2022 9:33 AM
	Sailing	9/20/2022 9:20 AM
27	Samig	9/20/2022 9.20 AIVI

29	You missed Snowshoeing!	9/20/2022 8:36 AM
30	Mountain biking.	9/20/2022 7:41 AM
31	Photography of natural settings, wildlife, birds and lake/earth/sky combinations. I am frequently on lakes but any place where peacefulness, beauty and wildlife exists.	9/19/2022 11:22 PM
32	Sailing, Iceboating, biking	9/19/2022 9:41 PM
33	Rowing	9/19/2022 8:52 PM
34	Music in the park	9/19/2022 8:51 PM
35	ice fishing	9/19/2022 8:16 PM
36	Stand up paddle boarding	9/18/2022 9:23 PM
37	Monday flee market	9/18/2022 1:37 PM
38	More Pickleball courts please!	9/17/2022 8:06 PM
39	None	9/17/2022 7:43 PM
40	Enjoying the quiet, no motors	9/17/2022 7:32 PM
41	Shooting range	9/17/2022 5:25 PM
42	scuba diving	9/17/2022 5:16 PM
43	Astronomy	9/17/2022 4:47 PM
14	Climbing	9/17/2022 7:36 AM
15	Shooting sports	9/16/2022 7:11 PM
16	Roller skiing	9/16/2022 4:03 PM
17	Mountain biking	9/16/2022 2:05 PM
48	Sailing	9/16/2022 12:54 PM
19	Enjoying the natural sounds of the beautiful Northwoods!	9/16/2022 11:25 AM
50	Paddle boarding	9/16/2022 11:25 AM
51	Photography	9/16/2022 10:08 AM
52	Windsurfing and sailing	9/16/2022 8:38 AM
53	Biking ! There are so many wonderful biking trails and the roads are nice as well	9/15/2022 8:59 AM
54	Bird watching	9/14/2022 7:57 PM
55	Additional bike, snowshoe and x-country ski trails.	9/14/2022 7:13 PM
56	E-assist bikes	9/14/2022 3:25 PM
57	Horses r important on trails more people r getting involved. No problem with other vehicles on trails. I think visitors enjoy seeing the horses	9/13/2022 5:51 PM
58	Vacationing	9/12/2022 7:25 AM
59	Ohm at tamaracks but also dualsport in wider area. If ohm were allowed on more atv trails I'd frequent the area more	9/11/2022 6:39 PM
60	Photographing	9/10/2022 9:57 AM
61	silent sports	9/10/2022 8:20 AM
62	Horse camping	9/8/2022 6:28 PM
63	Dogsledding and skijoring	9/8/2022 10:40 AM

CE.	Single treek OLIM	0/7/2022 2:17 DM
65	Single track OHM	9/7/2022 2:17 PM
66	Kayaking	9/7/2022 12:52 PM
67	Photography	9/7/2022 10:32 AM
68	More trails for Horseback riding. Add bathrooms at horse camp sites.	9/7/2022 6:10 AM
69	Snorkeling	9/6/2022 7:01 PM
70	Shooting firearms such as trap skeet and Three gun competition.	9/6/2022 6:32 PM
71	Camping with horses at river rd equestrian	9/6/2022 3:59 PM
72	4th of July Parade! Pirate cruise ship Bowling	9/6/2022 1:30 PM
73	Stock our lakes with Walleye an musky	9/6/2022 12:05 PM
74	Mountain Biking	9/5/2022 4:43 PM
75	Biking	9/4/2022 10:04 AM
76	Standup paddle yoga, beach yoga stand up paddle boarding.	9/2/2022 10:24 PM
77	Mushroom picking.	9/2/2022 5:30 PM
78	Need more of the state parks with electric hook ups for camping.	9/2/2022 4:25 PM
79	Dual Sport Motorcycles	9/2/2022 3:54 PM
80	sitting along lakefronts and watching boats/water sporting	9/2/2022 1:25 PM

# Q2 What potential outdoor recreational opportunities should be developed in Vilas County?

Answered: 626 Skipped: 490

ANSWER CHOICES	RESPONSES	
1.	100.00%	626
2.	51.44%	322
3.	28.91%	181

#	1.	DATE
1	mountain biking	10/3/2022 10:13 AM
2	More groomed trail CC skiing	10/3/2022 9:57 AM
3	More public pier fishing- current places are horrible for fishing	10/3/2022 9:55 AM
4	Mountain Biking	10/3/2022 7:03 AM
5	Bike Trails	10/2/2022 3:38 PM
6	more atv trails	10/2/2022 12:31 PM
7	Possibly dedicated pickleball courts	10/2/2022 12:01 PM
8	More bike paths that don't follow highways	10/2/2022 10:02 AM
9	More walking trails along lake shores.	10/2/2022 9:56 AM
10	Biking	10/2/2022 9:54 AM
11	Less ATV's	10/2/2022 9:26 AM
12	None	10/1/2022 11:02 PM
13	More silent sports:walking/hiking trails & biking	10/1/2022 7:22 PM
14	None	10/1/2022 6:34 PM
15	Dog ParkEagle River	10/1/2022 3:41 PM
16	Internet access	10/1/2022 3:05 PM
17	Fat biking	10/1/2022 2:09 PM
18	Bike trails through beautiful natural areas not following roads or highways.	10/1/2022 12:04 PM
19	Maintain boat landings	10/1/2022 12:01 PM
20	Pickelball courts	10/1/2022 11:35 AM
21	Trail running	10/1/2022 10:48 AM
22	A biking/walking trail along 70 continuous from town to the east (Anvil Lake +).	10/1/2022 10:47 AM
23	Disc golf	10/1/2022 10:24 AM
24	More ATV/UTV Trails	10/1/2022 9:38 AM
25	Forest bathing	10/1/2022 9:17 AM
26	Horse trails	10/1/2022 8:55 AM
27	More places for silent sports	10/1/2022 8:25 AM

28	Zip lining	10/1/2022 8:18 AM
29	Quiet sports	10/1/2022 8:11 AM
30	don't do too much logging in forests Protect forests for hiking and learning about nature	9/30/2022 8:11 PM
31	No more	9/30/2022 7:06 PM
32	Xc skiing	9/30/2022 2:36 PM
33	Connect bike trail to Presque Isle	9/30/2022 1:31 PM
34	Bike/running trails	9/30/2022 10:56 AM
35	Bike paths	9/30/2022 10:39 AM
36	expand bike trails	9/30/2022 9:41 AM
37	Pickleball tennis courts	9/30/2022 8:02 AM
38	Less snowmobile road routes	9/30/2022 7:59 AM
39	Biking	9/30/2022 6:03 AM
40	All silent sports for all seasons	9/30/2022 12:37 AM
41	Continue developing biking & hiking trails	9/29/2022 11:05 PM
42	bike trails to connect to many different towns	9/29/2022 7:50 PM
43	None. We have plenty	9/29/2022 5:56 PM
44	More bike trails	9/29/2022 5:10 PM
45	More bike trails around Minocqua to AV and beyond.	9/29/2022 2:04 PM
46	More paved biking/walking trails	9/29/2022 1:50 PM
47	Create bike trails in Presqe Isle	9/29/2022 1:29 PM
48	Pickleball	9/29/2022 1:26 PM
49	Complete bike trail from woodruff to county hwys M/N	9/29/2022 11:26 AM
50	Xcountry ski tracking	9/29/2022 11:24 AM
51	More bike paths or bike lanes on Highway H in LdF so one can connect to the other bike paths	9/29/2022 11:08 AM
52	quiet sports	9/29/2022 5:40 AM
53	Biking	9/28/2022 10:33 PM
54	Disc golf	9/28/2022 9:36 PM
55	Dog sledding	9/28/2022 9:24 PM
56	Splash pad	9/28/2022 9:22 PM
57	hiking	9/28/2022 9:19 PM
58	More connections between the various bike trails	9/28/2022 8:24 PM
59	Continuation of the bicycle trail system	9/28/2022 6:40 PM
60	connecting bike trails	9/28/2022 4:31 PM
61	More ATV trails	9/28/2022 3:37 PM
62	snow shoe trails	9/28/2022 2:54 PM
63	hiking trails	9/28/2022 12:35 PM
64	Biking	9/27/2022 7:40 PM
65	Open roads to atv/UTV usage	9/27/2022 6:15 PM

66	Bicycling trails in eastern Vilas County	9/27/2022 5:52 PM
67	Hiking	9/27/2022 3:44 PM
68	More biking trails	9/27/2022 2:29 PM
69	direct bike trail linking sayner and st germain (not on hwy C)	9/27/2022 2:27 PM
70	Camping	9/27/2022 11:53 AM
71	Additional miles of snowmobile trails	9/27/2022 10:23 AM
72	Focus on making Vilas Count a silent sports destination	9/27/2022 9:47 AM
73	Mountain Biking	9/26/2022 8:39 PM
74	Ski trails	9/26/2022 8:37 PM
75	skating	9/26/2022 8:27 PM
76	bike trails that are connected	9/26/2022 8:04 PM
77	more / better outdoor ice rinks	9/26/2022 7:33 PM
78	Biking	9/26/2022 6:41 PM
79	Pickle ball courts	9/26/2022 5:12 PM
80	Pickleball	9/26/2022 5:05 PM
81	NOTHING ADDITIONAL - We don't have to be everything to everybody!	9/26/2022 4:04 PM
82	Hiking	9/26/2022 3:44 PM
83	Bicycling near Presque Isle	9/26/2022 11:25 AM
84	None	9/26/2022 10:26 AM
85	more bike trails	9/26/2022 8:44 AM
86	Additional miles of snowmobile trails	9/25/2022 11:25 PM
87	Additional mileage of snowmobile trails	9/25/2022 11:21 PM
88	Mountain biking	9/25/2022 10:00 PM
89	pickleball courts	9/25/2022 8:33 PM
90	Road Cycling-Shoulders to ride on	9/25/2022 7:54 PM
91	Biking	9/25/2022 7:29 PM
92	I think we have all we need and have to be mindful of not having activities that effect the environment.	9/25/2022 7:08 PM
93	Biking	9/25/2022 5:55 PM
94	Bicycling	9/25/2022 4:53 PM
95	More bike lanes on town and county roads where there are no trails to get from town to town	9/25/2022 4:01 PM
96	ATV/UTV	9/25/2022 3:28 PM
97	We need to slow down development	9/25/2022 3:01 PM
98	Skate Park	9/25/2022 1:23 PM
99	CANOEING	9/25/2022 9:19 AM
100	groomed cross country ski trails	9/25/2022 8:31 AM
101	More bike trails	9/25/2022 8:18 AM
102	Historic destination and heritage tourism	9/25/2022 7:40 AM
103	Bike trails	9/25/2022 7:36 AM

104	Pickleball	9/25/2022 7:22 AM
105	Pickleball	9/25/2022 1:44 AM
106	Winter camping	9/25/2022 12:35 AM
107	Keep wakeboats from ruining my kayaking!	9/24/2022 10:35 PM
108	it's good	9/24/2022 10:03 PM
109	Bike trails	9/24/2022 9:20 PM
110	Pickleball	9/24/2022 8:47 PM
111	Biking	9/24/2022 8:29 PM
112	cross country skiing	9/24/2022 8:09 PM
113	silent sport opportunities	9/24/2022 8:07 PM
114	More bike trails	9/24/2022 8:03 PM
115	bicycling	9/24/2022 7:42 PM
116	More hiking trails	9/24/2022 7:40 PM
117	Cycling	9/24/2022 7:31 PM
118	more bike trails	9/24/2022 7:08 PM
119	More atv utv trails	9/24/2022 1:49 PM
120	Golf Course	9/24/2022 8:37 AM
121	Extend paved bike trails throughout the county	9/23/2022 10:04 PM
122	biking	9/23/2022 5:59 PM
123	Dog park in the Eagle River area	9/23/2022 10:44 AM
124	Increasing bike trails	9/23/2022 9:36 AM
125	Connect more towns with paved bike trails	9/23/2022 8:14 AM
126	Nature trails	9/23/2022 7:43 AM
127	Ohm motorcycle trails	9/23/2022 7:23 AM
128	Bike trail hwy G	9/23/2022 6:36 AM
129	More snowshoe trails.	9/22/2022 6:39 PM
130	Horse trails	9/22/2022 4:22 PM
131	More bike trails	9/22/2022 3:39 PM
132	More bicycling trails	9/22/2022 3:30 PM
133	Xc skiing trails	9/22/2022 2:54 PM
134	More groomed cross country skiing locations	9/22/2022 2:06 PM
135	ADA accessible trails.	9/22/2022 1:24 PM
136	Bike trails	9/22/2022 1:21 PM
137	More bike trails	9/22/2022 12:59 PM
138	extending bicycling trails	9/22/2022 11:40 AM
139	bike trails	9/22/2022 10:36 AM
140	More art festivals	9/22/2022 8:46 AM
141	Mountain biking single track trails	9/22/2022 8:23 AM

142	Berm all forest roads to preserve hunting areas.	9/22/2022 7:58 AM
142	More bike trails	9/22/2022 7:38 AM
143	Bike Ped Trail Eagle River to St. Germain	9/22/2022 7:17 AM
145	Water park	9/21/2022 9:44 PM
146	Canoing	9/21/2022 9:35 PM
147	Disc Golf courses	9/21/2022 9:02 PM
148	More bicycle trails between the towns	9/21/2022 9:02 PM
140	I think we have a nice variety	9/21/2022 7:37 PM
149		9/21/2022 7:37 PM 9/21/2022 6:34 PM
	Keep quiet sports       Pickle ball courts or tennis courts	9/21/2022 6:32 PM
151		
152	More bike trails and ATV Ugg trails	9/21/2022 6:32 PM
153	All forms of silent sport activities	9/21/2022 6:08 PM
154	designated ATV/UTV trails	9/21/2022 5:10 PM
155	Cross Country skiing development	9/21/2022 4:49 PM
156	hummingbird festival	9/21/2022 4:36 PM
157	Please don't overdevelop. I enjoy the northwoods as is.	9/21/2022 4:01 PM
158	More bike paths connecting communities	9/21/2022 3:44 PM
159	Star gazing/ night sky watching	9/21/2022 3:40 PM
160	dog park	9/21/2022 2:53 PM
161	Continue improving silent sports	9/21/2022 2:53 PM
162	increase atv trails and access	9/21/2022 11:40 AM
163	Fishing! Fishing needs to be DEVELOPED! It has gone downhill for many reasons.	9/21/2022 10:48 AM
164	Hiking only trails	9/21/2022 10:03 AM
165	More paved bike trails	9/21/2022 7:46 AM
166	No suggestion	9/21/2022 7:37 AM
167	Finish the bike trail to Eagle River	9/21/2022 7:19 AM
168	silent sports	9/21/2022 6:52 AM
169	Bicycle paths	9/21/2022 6:07 AM
170	Pickleball	9/21/2022 12:08 AM
171	Developing a connector Bike trail from Eagle River to St. Germain which connects to Manitowish Waters, Boulder Junction and Mercer!	9/20/2022 10:21 PM
172	Bicycling	9/20/2022 10:16 PM
173	Pickleball	9/20/2022 9:47 PM
174	????	9/20/2022 8:56 PM
175	More off road paved bike trails connecting communities	9/20/2022 8:26 PM
176	Better connection of bicycle routes between Presque Isle and boulder Junction/Winchester/Mani Waters	9/20/2022 8:13 PM
177	hiking trails	9/20/2022 8:01 PM
178	More paved bike trails, especially in the Presque Isle area	9/20/2022 7:39 PM

179	Splash pad	9/20/2022 6:59 PM
180	it would be nice if there were more bike trails to hook up all the villages/towns	9/20/2022 5:48 PM
181	mountain biking	9/20/2022 5:28 PM
182	Shooting range/trap & skeet	9/20/2022 5:20 PM
183	just environmentally friendly eco friendly opportunities	9/20/2022 5:03 PM
184	Connect bike trails, preferably with asphalt	9/20/2022 4:21 PM
185	Bike trails	9/20/2022 4:07 PM
186	PICKLEBALL	9/20/2022 3:38 PM
187	Mountain biking	9/20/2022 3:14 PM
188	Skate Board Park	9/20/2022 3:06 PM
189	Walking and hiking trails	9/20/2022 2:49 PM
190	more bicycle trails	9/20/2022 2:10 PM
191	More hiking/snowshoeing trails	9/20/2022 1:41 PM
192	Cross-country skiing and snowshoeing	9/20/2022 1:35 PM
193	More bike trails	9/20/2022 1:09 PM
194	QuieySports	9/20/2022 12:21 PM
195	UTV/ATV trails	9/20/2022 11:54 AM
196	Kite Flying on Lake Ice	9/20/2022 11:48 AM
197	Bike path from Half mile to town park (safety)	9/20/2022 11:23 AM
198	Quiet sport activities	9/20/2022 10:24 AM
199	Rustic bike trails	9/20/2022 10:17 AM
200	Additional bike paths	9/20/2022 10:11 AM
201	Bike trail expansion	9/20/2022 10:09 AM
202	More Bike trails	9/20/2022 10:01 AM
203	Bicycling	9/20/2022 9:40 AM
204	more dirt bike trails	9/20/2022 9:40 AM
205	bike trails in presque isle	9/20/2022 9:40 AM
206	more bike trails	9/20/2022 9:33 AM
207	Snowmobiling Trails	9/20/2022 9:20 AM
208	please, no more development	9/20/2022 8:51 AM
209	More fat tire trails	9/20/2022 8:40 AM
210	Vilas County needs more campsites w/ electricity	9/20/2022 8:36 AM
211	More bike trails (Hwy P please!!)	9/20/2022 8:31 AM
212	Biking	9/20/2022 8:28 AM
213	hiking and biking trails	9/20/2022 8:19 AM
214	All quiet sports	9/20/2022 8:17 AM
215	Bike/hiking/cc ski trails	9/20/2022 8:09 AM
216	Silent sports lakes and rivers	9/20/2022 7:54 AM

217	None I Can Think Of At This Time	9/20/2022 7:44 AM
218	Extension of the bicycle trail from st Germain to eagle river	9/20/2022 7:41 AM
219	Hiking - more lake/stream trails	9/20/2022 7:41 AM
220	UTV TRAILS	9/20/2022 7:32 AM
221	Continued development of bike path to Presque Isle	9/20/2022 7:31 AM
222	Paved path / Road biking	9/20/2022 7:24 AM
223	Dog park in Phelps	9/20/2022 7:18 AM
224	Linking bike trails	9/20/2022 7:15 AM
225	Road bike route maps	9/20/2022 6:59 AM
226	Biking trails	9/20/2022 6:40 AM
227	Bicycling	9/20/2022 6:22 AM
228	Paddle tennis (platform tennis)	9/20/2022 4:19 AM
229	Hiking	9/20/2022 3:11 AM
230	Improved fishing and lake health	9/20/2022 2:40 AM
231	Expand mountain bike trail systems.	9/20/2022 1:30 AM
232	More silent sports/exploration/swimming areasneed more areas where noise is absent	9/19/2022 11:22 PM
233	Fishing restock lakes	9/19/2022 10:25 PM
234	Biking	9/19/2022 10:24 PM
235	Gravel biking	9/19/2022 10:02 PM
236	Extended hiking trails	9/19/2022 9:51 PM
237	Bike trails connecting Presque Isle to other trails	9/19/2022 9:47 PM
238	Snowmobiling	9/19/2022 9:41 PM
239	More bike trails thru Presque isle	9/19/2022 9:23 PM
240	Hiking trails	9/19/2022 9:16 PM
241	None	9/19/2022 9:02 PM
242	None - nature does it best	9/19/2022 8:55 PM
243	Silent sports	9/19/2022 8:52 PM
244	Free live bands	9/19/2022 8:51 PM
245	Biking	9/19/2022 8:40 PM
246	ATV/UTV trails	9/19/2022 8:40 PM
247	Peace	9/19/2022 8:39 PM
248	More bike trails	9/19/2022 8:38 PM
249	Canoeing	9/19/2022 8:38 PM
250	Love the biking, continue trail expansion	9/19/2022 8:38 PM
251	Tennis	9/19/2022 8:36 PM
252	Hiking trails - dog friendly	9/19/2022 8:34 PM
253	None. Why develop anything?	9/19/2022 8:33 PM
254	Additional bike trails	9/19/2022 8:31 PM

256         cycling         919/2022 8.30 PM           257         nothing more for me         919/2022 7.22 PM           258         bird watching         919/2022 7.22 PM           259         Ur nedds to be developed further         919/2022 7.42 PM           259         Ur nedds to be developed further         919/2022 6.48 PM           260         More permanent Pickleball courts         919/2022 3.50 PM           261         Bike trail from Eagle River to St. Germain.         919/2022 2.47 PM           263         More public beaches         919/2022 2.15 PM           264         Additional ATV trails not on roads         919/2022 1.15 PM           265         mountain biking         919/2022 1.15 PM           266         Adding more bike & hike trails to connect more of the towns         919/2022 1.15 PM           267         Adding more bike & hike trails to connect more of the towns         919/2022 1.15 PM           268         Reckpacking shetnes alone trails or established sites         919/2022 1.15 PM           270         Bike trail connecting ER and SG         919/2022 1.23 PM           271         Diss goting         919/2022 1.23 PM           272         cleaner lakes, especially invasives and summers itch removal         919/2022 1.13 AM           274         Bike trail<	255	More mountain biking trails	9/19/2022 8:31 PM
bid watching         919/2022 7:22 PM           259         Utv needs to be developed further         919/2022 6:48 PM           260         More permanent Pickkeball courts         919/2022 4:31 PM           261         Bike trail from Eagle River to St. Germain.         919/2022 3:50 PM           262         More public beaches         919/2022 2:51 PM           263         Mountain Biking         919/2022 1:31 PM           264         Additional ATV trails not on reads         919/2022 1:31 PM           265         mountain biking         919/2022 1:31 PM           266         Adding more bike & hike trails to connect more of the towns         919/2022 1:31 PM           267         Adding more bike & hike trails to connect more of the towns         919/2022 1:32 PM           268         Keep improving bike trails         919/2022 1:33 PM           269         Backpacking sheters alone trails or established sites         919/2022 1:23 PM           270         Bike trail connecting ER and SG         919/2022 1:23 PM           271         Disc gotting         919/2022 1:33 AM           272         cleaner lakes, especially invasives and swimmers itch removal         919/2022 1:33 AM           274         Bike trails         919/2022 1:03 AM           275         Cross country skiing <t< td=""><td>256</td><td>cycling</td><td>9/19/2022 8:30 PM</td></t<>	256	cycling	9/19/2022 8:30 PM
259Utv needs to be developed further919/2022 6.48 PM260More permanent Pickleball courts919/2022 4.31 PM261Bike trail from Eagle River to St. Germain.919/2022 3.50 PM262More public beaches919/2022 2.47 PM263Mountain Biking919/2022 2.47 PM264Additional ATV trails not on roads919/2022 1.41 PM265mountain biking919/2022 1.51 PM266Additional ATV trails not on roads919/2022 1.31 PM267Additional ATV trails to connect more of the towns919/2022 1.32 PM268Keep improving bike trails to connect more of the towns919/2022 1.32 PM269Backpacking shelters allon eralls or established sites919/2022 1.32 PM269Backpacking shelters allon eralls or established sites919/2022 1.32 PM270Bike trail connecting ER and SG919/2022 1.32 PM271Disc gaffing919/2022 1.32 AM272cleaner lakes, especially invasives and swimmers itch removal919/2022 1.32 AM274Bike trails919/2022 1.03 AM275Cross country sking919/2022 1.03 AM276Cycling trails919/2022 1.01 AM277Biko Walk router from St Germain to Eagle River919/2022 1.01 AM278More hiking paths919/2022 1.01 AM279safer bike trails / County Rd S919/2022 9.42 AM280Connect Conover biking trail with Eagle River919/2022 9.42 AM281Sice Hill in St. Germain919/2022 9.42 AM282Pic	257	nothing more for me	9/19/2022 8:16 PM
260         More permanent Pickleball courts         9/19/2022 4:31 PM           261         Bike trail from Eagle River to SL Germain.         9/19/2022 3:50 PM           262         More public beaches         9/19/2022 2:47 PM           263         Mountain Biking         9/19/2022 1:41 PM           264         Additional ATV trails not on roads         9/19/2022 1:41 PM           265         mountain biking         9/19/2022 1:41 PM           266         Adding more bike & hike trails to connect more of the towns         9/19/2022 1:21 PM           267         Adding more bike & hike trails to connect more of the towns         9/19/2022 1:23 PM           268         Keep improving bike trails         9/19/2022 1:23 PM           270         Bike trail connecting R and SG         9/19/2022 1:23 PM           271         Disc golfing         9/19/2022 1:24 PM           272         cleaner lakes, especially invasives and swimmers itch removal         9/19/2022 1:23 PM           273         Continuation of more extensive bike trails         9/19/2022 1:03 AM           274         Bike trails         9/19/2022 1:03 AM           275         Cross country sking         9/19/2022 1:03 AM           276         Cycling trails         9/19/2022 1:03 AM           277         BikeVValk route from SLG	258	bird watching	9/19/2022 7:22 PM
261Bike trail from Eagle River to St. Germain.9/19/2022 2:30 PM262More public beaches9/19/2022 2:47 PM263Mourtain Biking9/19/2022 2:27 PM264Additional ATV trails not on roads9/19/2022 1:51 PM265mountain Biking9/19/2022 1:51 PM266Adding more bike & hike trails to connect more of the towns9/19/2022 1:21 PM267Adding more bike & hike trails to connect more of the towns9/19/2022 1:21 PM268Keep improving bike trails9/19/2022 1:23 PM269Backpacking shelters alone trails or established sites9/19/2022 1:23 PM270Bike trail connecting ER and SG9/19/2022 1:23 PM271Disc golfing9/19/2022 1:23 PM272cleaner lakes, especially invasives and swimmers itch removal9/19/2022 1:23 PM273Continuation of more extensive bike trails9/19/2022 1:23 PM274Bike trails9/19/2022 1:23 PM275Cross country sking9/19/2022 1:03 AM276Cycling trails9/19/2022 1:03 AM277Bike/Walk route from St Germain to Eagle River9/19/2022 1:03 AM278More hiking paths9/19/2022 1:00 AM279safer bike trails / Country R S9/19/2022 9:24 AM280Connect Conover biking trail with Eagle River9/19/2022 9:22 AM281Sled Hill in St. Germain9/19/2022 9:23 AM284road bicycling9/19/2022 9:23 AM284Nore bike paths9/19/2022 9:23 AM285More bike paths	259	Utv needs to be developed further	9/19/2022 6:48 PM
262         More public beaches         9/19/2022 2:47 PM           263         Mountain Biking         9/19/2022 1:27 PM           264         Additional ATV trails not on roads         9/19/2022 1:51 PM           265         mountain biking         9/19/2022 1:41 PM           266         Adding more bike & hike trails to connect more of the towns         9/19/2022 1:21 PM           267         Adding more bike & hike trails to connect more of the towns         9/19/2022 1:21 PM           268         Keep improving bike trails to connect more of the towns         9/19/2022 1:23 PM           269         Backpacking shetters alone trails or established sites         9/19/2022 1:23 PM           270         Bike trail connecting ER and SG         9/19/2022 1:22 PM           271         Disc golling         9/19/2022 1:22 PM           272         Cleaner lakes, especially invasives and swimmers itch removal         9/19/2022 1:22 PM           273         Continuation of more extensive bike trails         9/19/2022 1:03 AM           274         Bike trails         9/19/2022 1:03 AM           275         Cross country skiing         9/19/2022 1:03 AM           276         Cycling trails         9/19/2022 1:03 AM           277         Bike/Walk route from S1 Germain to Eagle River         9/19/2022 1:03 AM	260	More permanent Pickleball courts	9/19/2022 4:31 PM
263         Mountain Biking         9/19/2022 2:27 PM           264         Additional ATV trails not on roads         9/19/2022 1:51 PM           265         mountain biking         9/19/2022 1:41 PM           266         Adding more bike & hike trails to connect more of the towns         9/19/2022 1:21 PM           267         Adding more bike & hike trails to connect more of the towns         9/19/2022 1:32 PM           268         Keep improving bike trails to connect more of the towns         9/19/2022 1:253 PM           269         Backpacking shelters alone trails or established sites         9/19/2022 1:253 PM           270         Bike trail connecting ER and SG         9/19/2022 1:23 PM           271         Disc golfing         9/19/2022 1:23 PM           272         cleaner lakes, especially invasives and swimmers itch removal         9/19/2022 1:23 PM           273         Continuation of more extensive bike trails         9/19/2022 1:03 AM           274         Bike trails         9/19/202 1:03 AM           275         Cross country skiing         9/19/2022 1:0:0 AM           276         Scountry Skiing         9/19/202 1:0:0 AM           277         Bike frails / Country Rd S         9/19/202 1:0:0 AM           278         Sefer bike trails / Country Rd S         9/19/202 1:0:0 AM	261	Bike trail from Eagle River to St. Germain.	9/19/2022 3:50 PM
264         Additional ATV trails not n roads         9/19/2022 1:51 PM           265         mountain biking         9/19/2022 1:41 PM           266         Adding more bike & hike trails to connect more of the towns         9/19/2022 1:21 PM           267         Adding more bike & hike trails to connect more of the towns         9/19/2022 1:30 PM           268         Keep improving bike trails         9/19/2022 1:33 PM           269         Backpacking shelters alone trails or established sites         9/19/2022 1:2:39 PM           270         Bike trail connecting ER and SG         9/19/2022 1:2:29 PM           271         Disc goting         9/19/2022 1:3:7 AM           272         cleaner lakes, especially invasives and swimmers lich removal         9/19/2022 1:2:29 PM           273         Bike trails         9/19/2022 1:3:3 AM           274         Bike trails         9/19/2022 1:3:3 AM           275         Cross country skiing         9/19/2022 1:0:3 AM           276         Cycling trails         9/19/2022 1:0:3 AM           277         Bike Walk route from St Germain to Eagle River         9/19/2022 1:0:3 AM           278         Connect Conover Diking trail with Eagle River         9/19/2022 1:0:0 AM           279         safer bike trails / Country RIS         9/19/2022 9:0:2 AM	262	More public beaches	9/19/2022 2:47 PM
265         mountain biking         9/19/2022 1:41 PM           266         Adding more bike & hike trails to connect more of the towns         9/19/2022 1:21 PM           267         Adding more bike & hike trails to connect more of the towns         9/19/2022 1:19 PM           268         Keep improving bike trails         9/19/2022 1:03 PM           269         Backpacking shelters alone trails or established sites         9/19/2022 1:2:3 PM           270         Bike trail connecting ER and SG         9/19/2022 1:2:2 PM           271         Disc golfing         9/19/2022 1:2:3 PM           272         cleaner lakes, especially invasives and swimmers itch removal         9/19/2022 1:2:9 PM           273         Continuation of more extensive bike trails         9/19/2022 1:0:3 AM           274         Bike trails         9/19/2022 1:0:3 AM           275         Cross country skiing         9/19/2022 1:0:3 AM           276         Cycling trails         9/19/2022 1:0:3 AM           277         Bike/Walk route from St Germain to Eagle River         9/19/2022 1:0:3 AM           278         Connect Conover biking trail with Eagle River         9/19/2022 9:2 AM           279         safer bike trails / Country Rd S         9/19/2022 9:2 AM           280         Connect Conover biking trail with Eagle River         9/19/2022	263	Mountain Biking	9/19/2022 2:27 PM
266         Adding more bike & hike trails to connect more of the towns         9/19/2022 1:21 PM           267         Adding more bike & hike trails to connect more of the towns         9/19/2022 1:19 PM           268         Keep improving bike trails or established sites         9/19/2022 1:25 PM           269         Backpacking shelters alone trails or established sites         9/19/2022 1:25 PM           270         Bike trail connecting ER and SG         9/19/2022 1:22 PM           271         Disc golfing         9/19/2022 1:23 PM           272         cleaner lakes, especially invasives and swimmers itch removal         9/19/2022 1:30 AM           274         Bike trails         9/19/2022 1:30 AM           275         Cross country skiing         9/19/2022 1:0:30 AM           276         Cycling trails         9/19/2022 1:0:30 AM           277         Bike/Walk route from St Germain to Eagle River         9/19/2022 1:0:1:A AM           278         More hiking paths         9/19/2022 1:0:0:A AM           279         safer bike trails / County Rd S         9/19/2022 1:0:0:A AM           279         safer bike trails / County Rd S         9/19/2022 9:24 AM           280         Connect Conover biking trail with Eagle River         9/19/2022 9:24 AM           281         Sled Hill in St. Germain         9/19/2022 9:24	264	Additional ATV trails not on roads	9/19/2022 1:51 PM
267         Adding more bike & hike trails to connect more of the towns         9/19/2021 1:19 PM           268         Keep improving bike trails         9/19/2021 1:33 PM           269         Backpacking shelters alone trails or established sites         9/19/2021 2:53 PM           270         Bike trail connecting ER and SG         9/19/2021 2:29 PM           271         Disc golfing         9/19/2021 1:29 PM           272         cleaner lakes, especially invasives and swimmers itch removal         9/19/2021 1:30 AM           273         Continuation of more extensive bike trails         9/19/2021 1:30 AM           274         Bike trails         9/19/2021 1:30 AM           275         Cross country skiing         9/19/2021 1:30 AM           276         Cycling trails         9/19/2021 1:30 AM           277         Bike/Walk route from St Germain to Eagle River         9/19/2021 0:01 AM           278         Kore hiking paths         9/19/2022 1:0:04 AM           279         safer bike trails / Country Rd S         9/19/2022 9:24 AM           281         Sleed Hill in St. Germain         9/19/2022 9:24 AM           282         Pickleball         9/19/2022 9:24 AM           283         More horse trails / Acount Ked.         9/19/2022 9:24 AM           284         road bicycling	265	mountain biking	9/19/2022 1:41 PM
268         Keep improving bike trails         9/19/2022 1:03 PM           269         Backpacking shelters alone trails or established sites         9/19/2022 12:53 PM           270         Bike trail connecting ER and SG         9/19/2022 12:29 PM           271         Disc goffing         9/19/2022 12:29 PM           272         cleaner lakes, especially invasives and swimmers itch removal         9/19/2022 12:30 AM           273         Continuation of more extensive bike trails         9/19/2022 10:43 AM           274         Bike trails         9/19/2022 10:30 AM           275         Cross country sking         9/19/2022 10:13 AM           276         Cycling trails         9/19/2022 10:13 AM           277         Bike/Walk route from St Germain to Eagle River         9/19/2022 10:10 AM           278         Kore hiking paths         9/19/2022 10:10 AM           279         safer bike trails / Country Rd S         9/19/2022 9:52 AM           280         Connect Conover biking trail with Eagle River         9/19/2022 9:52 AM           281         Sled Hill in St. Germain         9/19/2022 9:24 AM           282         Pickleball         9/19/2022 9:24 AM           283         More horse trails fhat are well marked.         9/19/2022 9:24 AM           284         road bicycling	266	Adding more bike & hike trails to connect more of the towns	9/19/2022 1:21 PM
269         Backpacking shelters alone trails or established sites         9/19/2022 12:53 PM           270         Bike trail connecting ER and SG         9/19/2022 12:46 PM           271         Disc golfing         9/19/2022 12:29 PM           272         cleaner lakes, especially invasives and swimmers itch removal         9/19/2022 11:37 AM           273         Continuation of more extensive bike trails         9/19/2022 11:30 AM           274         Bike trails         9/19/2022 10:43 AM           275         Cross country skiing         9/19/2022 10:30 AM           276         Cycling trails         9/19/2022 10:13 AM           277         Bike/Walk route from St Germain to Eagle River         9/19/2022 10:01 AM           278         More hiking paths         9/19/2022 10:00 AM           279         safer bike trails / County Rd S         9/19/2022 9:52 AM           280         Connect Conover biking trail with Eagle River         9/19/2022 9:24 AM           281         Sled Hill in St. Germain         9/19/2022 9:24 AM           282         Pickleball         9/19/2022 9:24 AM           283         More bike paths         9/19/2022 9:24 AM           284         road bicycling         9/19/2022 9:24 AM           285         More horse trails that are well marked.	267	Adding more bike & hike trails to connect more of the towns	9/19/2022 1:19 PM
270Bike trail connecting ER and SG9/19/2021 22:46 PM271Disc golfing9/19/2021 21:29 PM272cleaner lakes, especially invasives and swimmers itch removal9/19/2021 11:37 AM273Continuation of more extensive bike trails9/19/2021 11:30 AM274Bike trails9/19/2021 01:43 AM275Cross country skiing9/19/2021 01:43 AM276Cycling trails9/19/2021 01:30 AM277Bike/Walk route from St Germain to Eagle River9/19/2022 10:01 AM278More hiking paths9/19/2022 10:01 AM279safer bike trails / Country Rd S9/19/2022 10:00 AM279Safer bike trails / Country Rd S9/19/2022 10:02 AM280Connect Conover biking trail with Eagle River9/19/2022 9:22 AM281Sled Hill in St. Germain9/19/2022 9:24 AM282Pickleball9/19/2022 9:24 AM283More bike paths9/19/2022 9:24 AM284road bicycling9/19/2022 9:24 AM285More horse trails that are well marked.9/19/2022 9:24 AM286Hockey Rink9/19/2022 9:24 AM287Pickleball courts9/19/2022 9:24 AM288Snowmobling9/19/2022 9:24 AM289Nore water trails that are well marked.9/19/2022 9:23 AM289Snowmobling9/19/2022 9:23 PM289Nore water trails, river access points9/19/2022 9:23 PM290More off road bike trails9/19/202 9:23 PM291Expansion of the Heat of Vilas Bike-Ped Trail S	268	Keep improving bike trails	9/19/2022 1:03 PM
271         Disc golfing         9/19/2022 12:29 PM           272         cleaner lakes, especially invasives and swimmers itch removal         9/19/2022 11:37 AM           273         Continuation of more extensive bike trails         9/19/2022 11:30 AM           274         Bike trails         9/19/2022 10:30 AM           275         Cross country skiing         9/19/2022 10:30 AM           276         Cycling trails         9/19/2022 10:30 AM           277         Bike trails         9/19/2022 10:30 AM           278         Cross country skiing         9/19/2022 10:30 AM           277         Bike/Walk route from St Germain to Eagle River         9/19/2022 10:30 AM           278         More hiking paths         9/19/2022 10:01 AM           279         Safer bike trails / County Rd S         9/19/2022 10:00 AM           280         Connect Conover biking trail with Eagle River         9/19/2022 9:24 AM           281         Sled Hill In St. Germain         9/19/2022 9:24 AM           282         Pickleball         9/19/2022 9:24 AM           283         More bike paths         9/19/2022 9:23 AM           284         road bicycling         9/19/2022 8:20 AM           285         More braits that are well marked.         9/19/2022 8:20 AM           286 </td <td>269</td> <td>Backpacking shelters alone trails or established sites</td> <td>9/19/2022 12:53 PM</td>	269	Backpacking shelters alone trails or established sites	9/19/2022 12:53 PM
272cleaner lakes, especially invasives and swimmers itch removal9/19/2021 1:37 AM273Continuation of more extensive bike trails9/19/2022 11:30 AM274Bike trails9/19/2022 10:33 AM275Cross country skiing9/19/2022 10:30 AM276Cycling trails9/19/2022 10:30 AM277Bike/Walk route from St Germain to Eagle River9/19/2022 10:01 AM278More hiking paths9/19/2022 10:00 AM279safer bike trails / Country Rd S9/19/2022 9:52 AM280Connect Conover biking trail with Eagle River9/19/2022 9:24 AM281Sled Hill in St. Germain9/19/2022 9:24 AM282Pickleball9/19/2022 9:24 AM283More bike paths9/19/2022 9:24 AM284road bicycling9/19/2022 9:24 AM285More horse trails that are well marked.9/19/2022 9:23 AM286Hockey Rink9/19/2022 8:07 AM287Pickleball courts9/19/2022 6:59 AM288Snowmobling9/19/2022 6:59 AM289more water trails, river access points9/19/2022 9:23 PM290More off read bike trails9/18/2022 9:23 PM291Expansion of the Heart of Vilas Bike-Ped Trail System9/18/2022 9:23 PM291Expansion of the Heart of Vilas Bike-Ped Trail System9/18/2022 6:52 PM	270	Bike trail connecting ER and SG	9/19/2022 12:46 PM
273         Continuation of more extensive bike trails         9/19/2022 11:30 AM           274         Bike trails         9/19/2022 10:43 AM           275         Cross country skiing         9/19/2022 10:30 AM           276         Cycling trails         9/19/2022 10:30 AM           277         Bike/Walk route from St Germain to Eagle River         9/19/2022 10:13 AM           278         More hiking paths         9/19/2022 10:00 AM           279         safer bike trails / Country Rd S         9/19/2022 9:52 AM           280         Connect Conover biking trail with Eagle River         9/19/2022 9:42 AM           281         Sled Hill in St. Germain         9/19/2022 9:42 AM           282         Pickleball         9/19/2022 9:42 AM           283         More bike paths         9/19/2022 9:42 AM           284         Sled Hill in St. Germain         9/19/2022 9:24 AM           283         More bike paths         9/19/2022 9:23 AM           284         road bicycling         9/19/2022 8:02 AM           285         More horse trails that are well marked.         9/19/2022 8:07 AM           286         Hockey Rink         9/19/2022 8:07 AM           287         Pickleball courts         9/19/2022 6:59 AM           288         Snownobling	271	Disc golfing	9/19/2022 12:29 PM
274Bike trails9/19/2022 10:43 AM275Cross country skiing9/19/2022 10:30 AM276Cycling trails9/19/2022 10:18 AM277Bike/Walk route from St Germain to Eagle River9/19/2022 10:01 AM278More hiking paths9/19/2022 10:00 AM279safer bike trails / County Rd S9/19/2022 9:52 AM280Connect Conover biking trail with Eagle River9/19/2022 9:52 AM281Sled Hill in St. Germain9/19/2022 9:42 AM282Pickleball9/19/2022 9:24 AM283More bike paths9/19/2022 9:24 AM284road bicycling9/19/2022 9:23 AM285More horse trails that are well marked.9/19/2022 9:23 AM286Hockey Rink9/19/2022 8:10 AM287Pickleball courts9/19/2022 8:07 AM288Snowmobling9/19/2022 8:07 AM289more water trails, river access points9/18/2022 9:23 PM290More off road bike trails9/18/2022 9:23 PM291Expansion of the Heart of Vilas Bike-Ped Trail System9/18/2022 9:23 PM	272	cleaner lakes, especially invasives and swimmers itch removal	9/19/2022 11:37 AM
275Cross country skiing9/19/2022 10:30 AM276Cycling trails9/19/2022 10:13 AM277Bike/Walk route from St Germain to Eagle River9/19/2022 10:1 AM278More hiking paths9/19/2022 10:00 AM279safer bike trails / Country Rd S9/19/2022 9:52 AM280Connect Conover biking trail with Eagle River9/19/2022 9:52 AM281Sled Hill in St. Germain9/19/2022 9:42 AM282Pickleball9/19/2022 9:42 AM283More bike paths9/19/2022 9:24 AM284road bicycling9/19/2022 9:23 AM285More horse trails that are well marked.9/19/2022 9:20 AM286Hockey Rink9/19/2022 8:10 AM287Pickleball courts9/19/2022 8:10 AM288Snowmobling9/19/2022 8:20 AM289more water trails, river access points9/19/2022 9:23 AM289More off road bike trails9/19/2022 9:23 AM289More off road bike trails9/19/2022 9:23 PM290More off road bike trails9/18/2022 9:23 PM291Expansion of the Heart of Vilas Bike-Ped Trail System9/18/2022 6:52 PM	273	Continuation of more extensive bike trails	9/19/2022 11:30 AM
276Cycling trails9/19/2022 10:18 AM277Bike/Walk route from St Germain to Eagle River9/19/2022 10:01 AM278More hiking paths9/19/2022 10:00 AM279safer bike trails / County Rd S9/19/2022 9:52 AM280Connect Conover biking trail with Eagle River9/19/2022 9:42 AM281Sled Hill in St. Germain9/19/2022 9:42 AM282Pickleball9/19/2022 9:24 AM283More bike paths9/19/2022 9:23 AM284road bicycling9/19/2022 9:23 AM285More horse trails that are well marked.9/19/2022 8:10 AM286Hockey Rink9/19/2022 8:10 AM287Pickleball courts9/19/2022 8:07 AM288Snowmobling9/19/2022 10:00 AM289more water trails, river access points9/18/2022 9:23 PM290More off road bike trails9/18/2022 7:18 PM291Expansion of the Heart of Vilas Bike-Ped Trail System9/18/2022 6:52 PM	274	Bike trails	9/19/2022 10:43 AM
277Bike/Walk route from St Germain to Eagle River9/19/2022 10:01 AM278More hiking paths9/19/2022 10:00 AM279safer bike trails / County Rd S9/19/2022 9:52 AM280Connect Conover biking trail with Eagle River9/19/2022 9:42 AM281Sled Hill in St. Germain9/19/2022 9:42 AM282Pickleball9/19/2022 9:24 AM283More bike paths9/19/2022 9:23 AM284road bicycling9/19/2022 9:23 AM285More horse trails that are well marked.9/19/2022 8:20 AM286Hockey Rink9/19/2022 8:20 AM287Pickleball courts9/19/2022 8:07 AM288Snowmobling9/19/2022 8:07 AM289more water trails, river access points9/18/2022 9:23 PM290More off road bike trails9/18/2022 7:18 PM291Expansion of the Heart of Vilas Bike-Ped Trail System9/18/2022 6:52 PM	275	Cross country skiing	9/19/2022 10:30 AM
278More hiking paths9/19/2022 10:00 AM279safer bike trails / County Rd S9/19/2022 9:52 AM280Connect Conover biking trail with Eagle River9/19/2022 9:42 AM281Sled Hill in St. Germain9/19/2022 9:40 AM282Pickleball9/19/2022 9:24 AM283More bike paths9/19/2022 9:23 AM284road bicycling9/19/2022 9:23 AM285More horse trails that are well marked.9/19/2022 8:20 AM286Hockey Rink9/19/2022 8:07 AM287Pickleball courts9/19/2022 8:07 AM288Snowmobling9/19/2022 6:59 AM289more water trails, river access points9/18/2022 9:23 PM290More off road bike trails9/18/2022 7:18 PM291Expansion of the Heart of Vilas Bike-Ped Trail System9/18/2022 6:52 PM	276	Cycling trails	9/19/2022 10:18 AM
279safer bike trails / County Rd S9/19/2022 9:52 AM280Connect Conover biking trail with Eagle River9/19/2022 9:42 AM281Sled Hill in St. Germain9/19/2022 9:40 AM282Pickleball9/19/2022 9:24 AM283More bike paths9/19/2022 9:23 AM284road bicycling9/19/2022 9:23 AM285More horse trails that are well marked.9/19/2022 8:20 AM286Hockey Rink9/19/2022 8:07 AM287Pickleball courts9/19/2022 8:07 AM288Snowmobling9/19/2022 6:59 AM289more water trails, river access points9/18/2022 9:23 PM290More off road bike trails9/18/2022 7:18 PM291Expansion of the Heart of Vilas Bike-Ped Trail System9/18/2022 6:52 PM	277	Bike/Walk route from St Germain to Eagle River	9/19/2022 10:01 AM
280Connect Conover biking trail with Eagle River9/19/2022 9:42 AM281Sled Hill in St. Germain9/19/2022 9:40 AM282Pickleball9/19/2022 9:24 AM283More bike paths9/19/2022 9:24 AM284road bicycling9/19/2022 9:23 AM285More horse trails that are well marked.9/19/2022 8:20 AM286Hockey Rink9/19/2022 8:10 AM287Pickleball courts9/19/2022 8:07 AM288Snowmobling9/19/2022 6:59 AM289more water trails, river access points9/18/2022 9:23 PM290More off road bike trails9/18/2022 7:18 PM291Expansion of the Heart of Vilas Bike-Ped Trail System9/18/2022 6:52 PM	278	More hiking paths	9/19/2022 10:00 AM
281Sled Hill in St. Germain9/19/2022 9:40 AM282Pickleball9/19/2022 9:24 AM283More bike paths9/19/2022 9:23 AM284road bicycling9/19/2022 8:20 AM285More horse trails that are well marked.9/19/2022 8:20 AM286Hockey Rink9/19/2022 8:07 AM287Pickleball courts9/19/2022 6:59 AM288Snownobling9/19/2022 6:59 AM289more water trails, river access points9/18/2022 9:23 PM290More off road bike trails9/18/2022 7:18 PM291Expansion of the Heart of Vilas Bike-Ped Trail System9/18/2022 6:52 PM	279	safer bike trails / County Rd S	9/19/2022 9:52 AM
282Pickleball9/19/2022 9:24 AM283More bike paths9/19/2022 9:23 AM284road bicycling9/19/2022 8:20 AM285More horse trails that are well marked.9/19/2022 8:10 AM286Hockey Rink9/19/2022 8:07 AM287Pickleball courts9/19/2022 6:59 AM288Snowmobling9/19/2022 2:30 AM289more water trails, river access points9/18/2022 9:23 PM290More off road bike trails9/18/2022 7:18 PM291Expansion of the Heart of Vilas Bike-Ped Trail System9/18/2022 6:52 PM	280	Connect Conover biking trail with Eagle River	9/19/2022 9:42 AM
283More bike paths9/19/2022 9:23 AM284road bicycling9/19/2022 8:20 AM285More horse trails that are well marked.9/19/2022 8:10 AM286Hockey Rink9/19/2022 8:07 AM287Pickleball courts9/19/2022 6:59 AM288Snowmobling9/19/2022 2:30 AM289more water trails, river access points9/18/2022 9:23 PM290More off road bike trails9/18/2022 7:18 PM291Expansion of the Heart of Vilas Bike-Ped Trail System9/18/2022 6:52 PM	281	Sled Hill in St. Germain	9/19/2022 9:40 AM
284road bicycling9/19/2022 8:20 AM285More horse trails that are well marked.9/19/2022 8:10 AM286Hockey Rink9/19/2022 8:07 AM287Pickleball courts9/19/2022 6:59 AM288Snowmobling9/19/2022 2:30 AM289more water trails, river access points9/18/2022 9:23 PM290More off road bike trails9/18/2022 7:18 PM291Expansion of the Heart of Vilas Bike-Ped Trail System9/18/2022 6:52 PM	282	Pickleball	9/19/2022 9:24 AM
285More horse trails that are well marked.9/19/2022 8:10 AM286Hockey Rink9/19/2022 8:07 AM287Pickleball courts9/19/2022 6:59 AM288Snowmobling9/19/2022 2:30 AM289more water trails, river access points9/18/2022 9:23 PM290More off road bike trails9/18/2022 7:18 PM291Expansion of the Heart of Vilas Bike-Ped Trail System9/18/2022 6:52 PM	283	More bike paths	9/19/2022 9:23 AM
286Hockey Rink9/19/2022 8:07 AM287Pickleball courts9/19/2022 6:59 AM288Snowmobling9/19/2022 2:30 AM289more water trails, river access points9/18/2022 9:23 PM290More off road bike trails9/18/2022 7:18 PM291Expansion of the Heart of Vilas Bike-Ped Trail System9/18/2022 6:52 PM	284	road bicycling	9/19/2022 8:20 AM
287Pickleball courts9/19/2022 6:59 AM288Snowmobling9/19/2022 2:30 AM289more water trails, river access points9/18/2022 9:23 PM290More off road bike trails9/18/2022 7:18 PM291Expansion of the Heart of Vilas Bike-Ped Trail System9/18/2022 6:52 PM	285	More horse trails that are well marked.	9/19/2022 8:10 AM
288Snowmobling9/19/2022 2:30 AM289more water trails, river access points9/18/2022 9:23 PM290More off road bike trails9/18/2022 7:18 PM291Expansion of the Heart of Vilas Bike-Ped Trail System9/18/2022 6:52 PM	286	Hockey Rink	9/19/2022 8:07 AM
289more water trails, river access points9/18/2022 9:23 PM290More off road bike trails9/18/2022 7:18 PM291Expansion of the Heart of Vilas Bike-Ped Trail System9/18/2022 6:52 PM	287	Pickleball courts	9/19/2022 6:59 AM
290More off road bike trails9/18/2022 7:18 PM291Expansion of the Heart of Vilas Bike-Ped Trail System9/18/2022 6:52 PM	288	Snowmobling	9/19/2022 2:30 AM
291Expansion of the Heart of Vilas Bike-Ped Trail System9/18/2022 6:52 PM	289	more water trails, river access points	9/18/2022 9:23 PM
	290	More off road bike trails	9/18/2022 7:18 PM
292         More fat tire trails         9/18/2022 6:28 PM	291	Expansion of the Heart of Vilas Bike-Ped Trail System	9/18/2022 6:52 PM
	292	More fat tire trails	9/18/2022 6:28 PM

293	Bike trail from St Germain.	9/18/2022 6:10 PM
294	Snowmobiling	9/18/2022 6:05 PM
295	gardening	9/18/2022 4:38 PM
296	ATV-UTV trails	9/18/2022 3:42 PM
297	More UTV/ATV trails	9/18/2022 3:29 PM
298	More bike trails, in particular connecting them all	9/18/2022 2:25 PM
299	Eliminate ATVs	9/18/2022 2:18 PM
300	More non-motorized trails	9/18/2022 1:39 PM
301	Events	9/18/2022 1:37 PM
302	community gardens	9/18/2022 1:36 PM
303	Basketball courts	9/18/2022 11:48 AM
304	Bike trail east toward Eagle River	9/18/2022 11:20 AM
305	ATV/UTV/OHM Riding	9/18/2022 11:14 AM
306	expand bicycling opportunities	9/18/2022 10:49 AM
307	Water sports	9/18/2022 10:30 AM
308	County Marching Band	9/18/2022 10:25 AM
309	Basketball	9/18/2022 10:04 AM
310	Community Gardens	9/18/2022 9:39 AM
311	Cross country ski trails and maintenance	9/18/2022 9:11 AM
312	Better bike trails in eagle river	9/18/2022 9:05 AM
313	Pickleball	9/18/2022 8:34 AM
314	Picked ball	9/18/2022 8:15 AM
315	Expand ATV trails	9/18/2022 8:14 AM
316	Pickelball	9/18/2022 8:10 AM
317	Expand ATV trails	9/18/2022 8:10 AM
318	Weekend groups to get together to do activities. Get to meet new people	9/18/2022 8:08 AM
319	Ice skating rink like the snowflakes rink	9/18/2022 8:05 AM
320	Bike trails	9/18/2022 7:38 AM
321	XC sking	9/18/2022 7:32 AM
322	XC Skiing	9/18/2022 7:06 AM
323	Fishing	9/18/2022 7:04 AM
324	atv/utv trails	9/18/2022 6:01 AM
325	Trails for cycling and walkingj	9/18/2022 5:52 AM
326	Shooting Range	9/17/2022 11:04 PM
327	Sled hill	9/17/2022 10:54 PM
328	Sledding Hill	9/17/2022 10:41 PM
329	Indoor Walking Track	9/17/2022 10:34 PM
330	More nature education programs for adults	9/17/2022 10:24 PM

331	Outdoor skating rink	9/17/2022 10:08 PM
332	Continous biking trails	9/17/2022 9:44 PM
333	More bicycle/walking trails and connect them.	9/17/2022 9:08 PM
334	extend bike trail from St Germain to Eagle River	9/17/2022 8:56 PM
335	Skateparks	9/17/2022 8:46 PM
336	ATVs utv	9/17/2022 8:44 PM
337	More ATV trails	9/17/2022 8:35 PM
338	Increased winter trails for fat tire biking	9/17/2022 8:31 PM
339	Bike trails	9/17/2022 8:26 PM
340	Hiking	9/17/2022 8:10 PM
341	Pickleball	9/17/2022 8:06 PM
342	More diverse biking trails	9/17/2022 7:43 PM
343	Fish stocking	9/17/2022 7:38 PM
344	Keep on with the bike trails	9/17/2022 7:32 PM
345	Cross country ski trails	9/17/2022 7:28 PM
346	Something that is not aimed at the tourists- we live here year round!	9/17/2022 7:15 PM
347	bike trails (on and off road biking)	9/17/2022 6:58 PM
348	bike trails (on and off road biking)	9/17/2022 6:56 PM
349	More snow she and xcountry skiing	9/17/2022 6:40 PM
350	More groomed cross-country ski trails	9/17/2022 6:33 PM
351	Expansion of Vilas County bike trail system	9/17/2022 6:03 PM
352	Disc Golf	9/17/2022 5:42 PM
353	Mountain Biking	9/17/2022 5:37 PM
354	Biking	9/17/2022 5:33 PM
355	Shooting ranges	9/17/2022 5:25 PM
356	Biking	9/17/2022 5:04 PM
357	Pickleball	9/17/2022 4:57 PM
358	ARCHERY RANGE	9/17/2022 4:47 PM
359	More ATV/UTV trails	9/17/2022 4:45 PM
360	Atv trails	9/17/2022 4:44 PM
361	Extend bicycle trail from Eagle River to St Germain trails	9/17/2022 3:25 PM
362	dedicated Pickleball courts	9/17/2022 12:06 PM
363	Ice fishing jamboree	9/17/2022 10:21 AM
364	Organized kayak tours	9/17/2022 8:25 AM
365	Open County Trunk Roads for ATV/UTV	9/17/2022 7:36 AM
366	more interconnected bike & walking trails	9/16/2022 9:18 PM
367	More hiking/cross country ski trails	9/16/2022 8:22 PM
368	More Atv Utv trails	9/16/2022 6:34 PM

369	more Pickleball courts	9/16/2022 6:25 PM
370	Upgrade public boat landings and docs	9/16/2022 6:22 PM
371	Expanded bike trails	9/16/2022 6:11 PM
372	Expanded bike trails	9/16/2022 6:05 PM
373	Bicycling	9/16/2022 5:23 PM
374	More bike connections	9/16/2022 4:42 PM
375	Quiet nature trails	9/16/2022 4:30 PM
376	Silent sports	9/16/2022 4:23 PM
377	Nordic skiing	9/16/2022 4:03 PM
378	Horse camping & trails	9/16/2022 3:40 PM
379	ALL NON-MOTORIZED ACTIVITIES	9/16/2022 2:47 PM
380	More one-way ATV/UTV, snowmobile trails	9/16/2022 2:32 PM
381	Mountain bike trails	9/16/2022 2:05 PM
382	More bike trails	9/16/2022 1:28 PM
383	A better kids park in Presque isle	9/16/2022 1:18 PM
384	Sandy swimming beaches	9/16/2022 1:12 PM
385	canoe/kayak-in campsites	9/16/2022 12:48 PM
386	Pickleball	9/16/2022 12:40 PM
387	More utv trailsespecially boulder junction	9/16/2022 12:37 PM
388	More XC skiing	9/16/2022 12:31 PM
389	Motocross	9/16/2022 12:28 PM
390	Golf	9/16/2022 12:24 PM
391	None	9/16/2022 12:12 PM
392	Any silent sport	9/16/2022 12:05 PM
393	More dedicated bike trails especially along B from M to Presque Isle	9/16/2022 11:25 AM
394	continue to improve bike paths	9/16/2022 11:25 AM
395	More bike trail	9/16/2022 11:04 AM
396	Snowshoeing	9/16/2022 10:43 AM
397	More bike interconnected trails	9/16/2022 10:14 AM
398	More walking/running/biking paths	9/16/2022 10:13 AM
399	Dog park for Boulder Junction, Presque Isle, MW, Winchester	9/16/2022 10:08 AM
400	Handy cap improved walking trails	9/16/2022 10:06 AM
401	Rustic Road Rally - to include Sayner, Star Lake and Boulder Junction.	9/16/2022 9:45 AM
402	More bicycling - Especially paved trails off road	9/16/2022 9:03 AM
403	More bike trails, especially single track mountain bike	9/16/2022 8:38 AM
404	Definitely NOT more ATV related activities or trails - bad for environment.	9/16/2022 8:33 AM
405	State park camping with electric at site.	9/16/2022 7:55 AM
406	state park electric campsite	9/16/2022 7:55 AM

407	Mountain Bike trails	9/16/2022 6:44 AM
408	Outdoor Music Fest	9/15/2022 9:23 PM
409	Equine Trails	9/15/2022 9:22 PM
410	More snowmobile trails off roads	9/15/2022 7:59 PM
411	Dog access to parks on leash. With mandatory clean up after pet signage	9/15/2022 12:25 PM
412	more river and stream designated access sites for non-motorized boats	9/15/2022 11:11 AM
413	Mountain biking	9/15/2022 10:54 AM
414	Silent sports that promote a healthy contribution to reducing global emissions and protecting the lakes and woods	9/15/2022 8:59 AM
415	swimming pool/outdoor	9/14/2022 9:30 PM
416	Off road ATV/UTV trails	9/14/2022 3:59 PM
417	Continuous bike trails	9/14/2022 3:25 PM
418	Bike paths	9/14/2022 2:23 PM
419	Bike trails	9/14/2022 12:35 PM
420	None at this time! I will be watching.	9/14/2022 11:42 AM
421	complete the bike trail between Eagle River and St Germain	9/14/2022 11:06 AM
422	Atv	9/14/2022 10:56 AM
423	More bike trails	9/14/2022 1:06 AM
424	UTV trails	9/13/2022 9:19 PM
425	More bike trails	9/13/2022 9:12 PM
426	Dog park	9/13/2022 5:51 PM
427	Better off-road ATV trails	9/13/2022 2:06 PM
428	Better off-road ATV trails	9/13/2022 2:01 PM
429	Bike trial from eagle river to st.germain	9/13/2022 10:21 AM
430	Dog parks	9/13/2022 10:02 AM
431	Bicycling	9/13/2022 9:51 AM
432	More ATV and biking Trails	9/12/2022 8:24 PM
433	Atv trails	9/12/2022 6:50 PM
434	Paved biking trails	9/12/2022 6:49 PM
435	More horseback riding/camping opportunities	9/12/2022 3:16 PM
436	Biking	9/12/2022 3:10 PM
437	Mountain bike trails close to Eagle River	9/12/2022 1:28 PM
438	More snow shoeing trails	9/12/2022 12:28 PM
439	More diverse biking trails	9/12/2022 8:28 AM
440	Snowmobiling	9/12/2022 7:25 AM
441	Snowmobile Trails	9/11/2022 8:12 PM
442	More UTV trails off town roads	9/11/2022 7:09 PM
443	Dualsport routes, ohm trails, ohm access to existing atv	9/11/2022 6:39 PM
444	Bike trail separated from the road on HWY 70. Like Boulder Junction has.	9/11/2022 4:51 PM

445	Walking trails	9/11/2022 1:36 PM
446	help move ATV's off road and on to trails where possi	9/11/2022 12:36 PM
447	Bicycling	9/11/2022 12:02 PM
448	Of-Road Family friendly paved Bike Trails	9/11/2022 11:09 AM
449	Bike trails	9/11/2022 8:56 AM
450	Bike trails	9/11/2022 8:43 AM
451	Birdwatching	9/10/2022 9:26 PM
452	Dog park	9/10/2022 9:08 PM
453	ATV / UTV / OHM Riding	9/10/2022 8:09 PM
454	more swimming beaches	9/10/2022 5:16 PM
455	More "Silent Sports"	9/10/2022 1:19 PM
456	More pickleball courts	9/10/2022 12:59 PM
457	Pickleball	9/10/2022 12:48 PM
458	Dog walking paths	9/10/2022 11:31 AM
459	Artarama	9/10/2022 10:53 AM
460	Silent sports	9/10/2022 10:44 AM
461	ATV, UTV riding trails	9/10/2022 9:57 AM
462	Hiking	9/10/2022 8:44 AM
463	reduce noise pollution on lakes and trails	9/10/2022 8:20 AM
464	OHM trails	9/10/2022 8:19 AM
465	Bike trails	9/10/2022 8:10 AM
466	ATV trails	9/10/2022 8:08 AM
467	Disc golf	9/9/2022 11:18 PM
468	Rejuvenate hunting/ fishing culture	9/9/2022 9:48 PM
469	Electric and water hookups at River Road equestrian campground.	9/9/2022 8:20 AM
470	More disc golf	9/9/2022 8:18 AM
471	More equine trails, with less primative camping. Fix enterance road into equestrian campground	9/8/2022 8:00 PM
472	Expansion of the Heart of Vilas Bike-Ped Trail System	9/8/2022 2:31 PM
473	More bike trails like Boulder	9/8/2022 2:03 PM
474	Kayaking and canoeing	9/8/2022 1:43 PM
475	MTB single track trails	9/8/2022 12:21 PM
476	Equine camping and trails	9/8/2022 11:42 AM
477	Dog friendly beaches	9/8/2022 11:08 AM
478	ATV trail to connect st germain to downtown eagle river!!	9/8/2022 10:47 AM
479	Skijoring trails!	9/8/2022 10:40 AM
480	More horseback riding trails	9/8/2022 9:35 AM
481	horse trails	9/8/2022 9:28 AM
482	More single track horse trails	9/8/2022 7:28 AM

483	equine horse trails camping	9/8/2022 5:22 AM
484	Horse camping and trails.	9/7/2022 9:10 PM
485	Horseback trails	9/7/2022 7:54 PM
486	Horseback riding	9/7/2022 7:44 PM
487	Horse riding and camping	9/7/2022 7:37 PM
488	Silent sports	9/7/2022 5:46 PM
489	Cross county ski trails	9/7/2022 5:37 PM
490	Walking hiking	9/7/2022 4:20 PM
491	OHM Riding	9/7/2022 2:17 PM
492	Horse trails	9/7/2022 1:59 PM
493	None	9/7/2022 12:52 PM
494	Expanded ATV trails	9/7/2022 12:23 PM
495	more ATV trails	9/7/2022 12:16 PM
496	More atv utv trails	9/7/2022 11:07 AM
497	More horse trails	9/7/2022 11:06 AM
498	Horse trails	9/7/2022 10:50 AM
499	Horse Riding	9/7/2022 10:39 AM
500	Horseback riding	9/7/2022 10:33 AM
501	Horse Trails	9/7/2022 10:32 AM
502	Suggested Brewery tours	9/7/2022 10:22 AM
503	Equestrian Trails	9/7/2022 10:18 AM
504	add bathrooms at Horse camp sites.	9/7/2022 6:10 AM
505	UTV	9/7/2022 5:42 AM
506	Paved bike trails	9/6/2022 10:19 PM
507	Winter ice skating	9/6/2022 9:46 PM
508	Hiking	9/6/2022 9:23 PM
509	Zip lining	9/6/2022 9:16 PM
510	Expanded UTV trails	9/6/2022 8:49 PM
511	Public playground on catfish lake	9/6/2022 8:26 PM
512	Additional pickle ball courts	9/6/2022 8:22 PM
513	more Kayak/canoe accesses to area lakes	9/6/2022 7:17 PM
514	Pickleball	9/6/2022 7:05 PM
515	Forestry	9/6/2022 6:41 PM
516	Equestrian Single track trails and obstacle courses	9/6/2022 6:32 PM
517	More kids activities and playgrounds	9/6/2022 6:11 PM
518	More horse one way trails	9/6/2022 5:53 PM
519	Better ATV access	9/6/2022 5:46 PM
520	more pickleball courts	9/6/2022 5:22 PM

521	More dog friendly parks	9/6/2022 4:45 PM
522	Bicycle trails forming connection between communities	9/6/2022 4:21 PM
523	More horse trails separate from multi use	9/6/2022 3:59 PM
524	Bike trails	9/6/2022 3:53 PM
525	OHV trails	9/6/2022 3:30 PM
526	Swimming beaches	9/6/2022 2:53 PM
527	Roadside picnic areas/parks with toilets	9/6/2022 2:52 PM
528	Paved Bike trail that connects to Eagle River	9/6/2022 2:16 PM
529	Horseback Riding Trails	9/6/2022 1:51 PM
530	Better UTV trail's	9/6/2022 1:50 PM
531	Horseback Riding Trails	9/6/2022 1:42 PM
532	Ice skating	9/6/2022 1:39 PM
533	Sporting clays course	9/6/2022 1:30 PM
534	Ice Skating Rink	9/6/2022 1:24 PM
535	ATV park	9/6/2022 12:56 PM
536	Boating	9/6/2022 12:42 PM
537	More atv friendly roads and trails	9/6/2022 12:42 PM
538	Stock walleye	9/6/2022 12:05 PM
539	Hiking trails	9/6/2022 11:51 AM
540	More bike trails - conover to eagle river and conover to Land o lakes	9/6/2022 11:03 AM
541	Bike trails	9/6/2022 10:43 AM
542	FISHING PIERS W/ HANDICAP ACCESS	9/6/2022 7:59 AM
543	Utv/atv	9/6/2022 7:53 AM
544	Continue to improve snowmobile trails	9/6/2022 7:48 AM
545	Expanded bike trails	9/6/2022 7:48 AM
546	Camping	9/6/2022 7:40 AM
547	Snowmobile trails	9/6/2022 7:29 AM
548	atv trails	9/6/2022 7:12 AM
549	Additional ATV trails between towns not using asphalt roads	9/6/2022 7:04 AM
550	ATV / UTV trails	9/6/2022 6:52 AM
551	Snowmobile trails	9/6/2022 6:48 AM
552	More camping like Torch Lake. Our favorite	9/6/2022 6:41 AM
553	ATV Trails	9/6/2022 6:04 AM
554	Less ATV/UTV trails	9/6/2022 6:02 AM
555	Additional tent camping	9/5/2022 11:08 PM
556	Single track off road motorcycle trails	9/5/2022 9:16 PM
557	Additional horse trails, possibly in the Nicolet forest	9/5/2022 7:43 PM
558	Campgrounds	9/5/2022 7:37 PM

559	Atv/utv	9/5/2022 7:21 PM
560	More horse trails, make an effort to relocate trails off RR grade	9/5/2022 6:00 PM
561	Splash pad	9/5/2022 4:43 PM
562	more community gardening	9/5/2022 4:29 PM
563	ATV/UTV/OHM Riding throughout entire County	9/5/2022 12:36 PM
564	Kayaking	9/5/2022 9:48 AM
565	Connecting Torch Lake Campground to bike trail. Using major highway is not safe.	9/5/2022 8:08 AM
566	Seem OK for now .	9/4/2022 10:23 PM
567	Dog park	9/4/2022 4:55 PM
568	ATV+UTV	9/4/2022 10:34 AM
569	Quality dog park	9/4/2022 1:09 AM
570	Better County fair	9/3/2022 9:48 PM
571	OHM single track trails	9/3/2022 9:48 PM
572	More RV campsites	9/3/2022 9:34 PM
573	More bike trails.	9/3/2022 6:31 PM
574	Off highway motorcycle trails	9/3/2022 4:59 PM
575	Dog park in eagle river	9/3/2022 4:27 PM
576	trail systems for all sports	9/3/2022 12:39 PM
577	Bicycling trails	9/3/2022 10:56 AM
578	Bike trails	9/3/2022 7:42 AM
579	Bike maps for road bikes/ trails	9/3/2022 6:19 AM
580	More water trails for nonmotorized vessels. 5 to 6 mile segments, easy access launching	9/2/2022 10:24 PM
581	ban the UTV's, they are ruining the northwoods	9/2/2022 8:49 PM
582	Silent Sports	9/2/2022 6:20 PM
583	Fly fishing	9/2/2022 5:49 PM
584	ATV/UTV usage in ALL townships.	9/2/2022 5:43 PM
585	Would love to see more publicly owned ohm trails!!!	9/2/2022 5:09 PM
586	Dog Swim area at Torch Lake Campground	9/2/2022 4:47 PM
587	OHM use on all ATV. Trials	9/2/2022 4:42 PM
588	Would love to see more OHM shared trails	9/2/2022 4:41 PM
589	Off Highway Motorcycle trails	9/2/2022 4:39 PM
590	Shared use trails for OHM, let dirtbikes ride hiking / horse trials 2-4 weekends a year and charge for use to maintain trials	9/2/2022 4:29 PM
591	Electric hook ups at State parks	9/2/2022 4:25 PM
592	More OHM trails	9/2/2022 4:19 PM
593	improve public parks	9/2/2022 4:02 PM
594	Access to atv trails for dual sport motorcycles like counties around you.	9/2/2022 3:54 PM
595	OHM riding	9/2/2022 3:44 PM
596	Dog park	9/2/2022 3:43 PM

and any interprint of Eagle River         92/2022 23 04 PM           598         Safe bike router from SL. Germain to Eagle River         92/2022 23 04 PM           599         ATV/UTV         92/2022 23 04 PM           600         Public river beaches         92/2022 135 PM           601         Atv/utv         92/2022 135 PM           602         Biking trails         92/2022 137 PM           603         riverwalks         92/2022 123 PM           604         Paved bike trails         92/2022 123 PM           605         Public pool with kid features         92/2022 123 PM           606         More RV Parks for big rigs         92/2022 123 PM           607         More dog parks         92/2022 123 PM           608         More dog parks         92/2022 123 PM           609         Additional printitive or low amentities campgrounds         92/2022 123 PM           610         Camping         92/2022 123 PM           611         More campgrounds         92/2022 123 PM           612         Motorcycle trails         92/2022 123 PM           613         Nature programs with guided hikes         92/2022 1148 AM           614         UTV         92/2022 1148 AM           615         Bike trail connetting to SI Ge	597	More off-highway motorcycle trails.	9/2/2022 3:39 PM
599ATV/UTV9/2/2022 1:51 PM600Public river beaches9/2/2022 1:41 PM601Atv/utv9/2/2022 1:35 PM602Biking trails9/2/2022 1:25 PM603riverwalks9/2/2022 1:25 PM604Paved bike trails9/2/2022 1:23 PM605Public pool with kid features9/2/2022 1:23 PM606More RV Parks for big rigs9/2/2022 1:23 PM607Bike trails by Torch Lake campground9/2/2022 1:23 PM608More Gog parks9/2/2022 1:23 PM609Additional primitive or low amenities campgrounds9/2/2022 1:21 BA610Camping9/2/2022 1:158 AM611More campgrounds9/2/2022 1:158 AM612Motorcycle trails9/2/2022 1:16 AM613Nature programs with guided hikes9/2/2022 1:16 AM614UTV9/2/2022 1:16 AM615Better parks in Eagle River - neighboring communities have beautiful parks that include the basechal diamonds and playground equipment9/2/2022 1:16 AM618Nature programs with guided hikes9/2/2022 1:16 AM9/2/2022 1:16 AM619Norter ATV Trails9/2/2022 1:16 AM9/2/2022 1:16 AM619Nourdain hike trails9/2/2022 1:16 AM9/2/2022 1:16 AM619Nourdain hike trails9/2/2022 1:16 AM9/2/2022 1:16 AM619Nourdain hike trails9/2/2022 1:16 AM9/2/2022 1:16 AM620Mourdain hike trails9/2/2022 1:16 AM9/2/2022 1:16 AM621Mourdain hike trails			
600Public river beaches92/2022 1.41 PM601Atviuv92/2022 1.35 PM602Biking trails92/2022 1.25 PM603riverwalks92/2022 1.25 PM604Paved bike trails92/2022 1.23 PM605Public pool with ki features92/2022 1.23 PM606More RV Parks for big rigs92/2022 1.23 PM607Bike trails by Torch Lake campground92/2022 1.23 PM608More dog parks92/2022 1.23 PM609Additional primitive or low amenities campgrounds92/2022 1.153 AM6110More dog parks92/2022 1.153 AM61210More dog parks92/2022 1.153 AM61311More dog parks92/2022 1.153 AM61411More dog parks92/2022 1.153 AM61521Batter parks in Eagle River - neighboring communities have beautiful parks that include the gaz22 1.153 AM61541Pickbelal Courts92/2022 1.153 AM61542Nouneain bike trails92/2022 1.153 AM61643Pickbelal Courts92/2022 1.153 AM6174Atture programs with guided hikes92/2022 1.153 AM61844Batter parks in Eagle River - neighboring communities have beautiful parks that include the gaz22 1.153 AM92/2022 1.153 AM6194Normecnity of St Germaine92/2022 1.153 AM6194Pickbelal Courts92/2022 1.153 AM6194Normecnity of St Germaine92/2022 1.153 AM6204Nountain bike trails92/2022 1.153 AM6214Mountain bike trails92/2022 1.153			
602Biking trails9/2/2022 1.27 PM603riverwalks9/2/2022 1.23 PM604Paved bike trails9/2/2022 1.23 PM605Public pool with kid features9/2/2022 1.23 PM606More RV Parks for big rigs9/2/2022 1.23 PM607Bike trails by Torch Lake campground9/2/2022 1.23 PM608More dog parks9/2/2022 1.23 PM609Additional primitive or low amentites campgrounds9/2/2022 1.13 RAM610Camping9/2/2022 1.13 RAM611More campgrounds9/2/2022 1.13 RAM612Motorcycle trails9/2/2022 1.14 AAM613Nature programs with guided hikes9/2/2022 1.13 RAM614UTV9/2/2022 1.14 AAM615Bake trail connecting to St Germaine9/2/2022 1.13 RAM616Nortur programs with guided hikes9/2/2022 1.13 AM617ATV/UTV9/2/2022 1.13 AM618Pickleball Courts9/2/2022 1.13 AM619Dometring to St Germaine9/2/2022 1.13 AM610Norturin bike trails9/2/2022 1.13 AM611On motorized activities9/2/2022 1.13 AM612Mourtain bike trails9/2/2022 1.13 AM613Pickleball Courts9/2/2022 1.13 AM614On motorized activities9/2/2022 1.13 AM615Bike trails in Arbor Vitae9/2/2022 1.13 AM626Mourtain bike trails9/2/2022 1.13 AM621Miner ATV Trails8/2/2022 3.23 PM622AtVitage Activities are updat	600	Public river beaches	
603rivewalks9/2/2022 1:25 PM604Paved bike trails9/2/2022 1:23 PM605Public pool with kid features9/2/2022 1:23 PM606More RV Parks for big rigs9/2/2022 1:24 PM607Bike trails by Torch Lake campground9/2/2022 1:23 PM608More dog parks9/2/2022 1:23 PM609Additional primitive or low amenities campgrounds9/2/2022 1:153 AM610Camping9/2/2022 11:45 AM611More campgrounds9/2/2022 11:46 AM612More royce trails9/2/2022 11:46 AM613Nature programs with guided hikes9/2/2022 11:46 AM614UTV9/2/2022 11:46 AM615Bike trail connecting to St Germaine9/2/2022 11:46 AM616Bike trail connecting to St Germaine9/2/2022 11:46 AM617ATV/UTV9/2/2022 10:58 AM618Pickleball Courts9/2/2022 10:58 AM619Dickleball Courts9/2/2022 10:58 AM619Nontaria bike trails9/2/2022 10:58 AM619Dickleball Courts9/2/2022 10:59 AM619Dickleball Courts9/2/2022 10:59 AM619Dickleball Courts9/2/2022 10:59 AM610Mourtain bike trails9/2/2022 10:59 AM611Bike trails in Arbor Vitae8/3/2022 10:29 PM612Bike Trails in Arbor Vitae8/3/2022 10:39 PM613Artv Trails8/3/2022 10:39 PM614Arut Trails8/3/2022 10:39 PM615Bike Trails in Arbor Vitae <td< td=""><td>601</td><td>Atv/utv</td><td>9/2/2022 1:35 PM</td></td<>	601	Atv/utv	9/2/2022 1:35 PM
603rivewalks9/2/2022 1:25 PM604Paved bike trails9/2/2022 1:23 PM605Public pool with kid features9/2/2022 1:23 PM606More RV Parks for big rigs9/2/2022 1:24 PM607Bike trails by Torch Lake campground9/2/2022 1:23 PM608More dog parks9/2/2022 1:23 PM609Additional primitive or low amenities campgrounds9/2/2022 1:153 AM610Camping9/2/2022 11:45 AM611More campgrounds9/2/2022 11:46 AM612More royce trails9/2/2022 11:46 AM613Nature programs with guided hikes9/2/2022 11:46 AM614UTV9/2/2022 11:46 AM615Bike trail connecting to St Germaine9/2/2022 11:46 AM616Bike trail connecting to St Germaine9/2/2022 11:46 AM617ATV/UTV9/2/2022 10:58 AM618Pickleball Courts9/2/2022 10:58 AM619Dickleball Courts9/2/2022 10:58 AM619Nontaria bike trails9/2/2022 10:58 AM619Dickleball Courts9/2/2022 10:59 AM619Dickleball Courts9/2/2022 10:59 AM619Dickleball Courts9/2/2022 10:59 AM610Mourtain bike trails9/2/2022 10:59 AM611Bike trails in Arbor Vitae8/3/2022 10:29 PM612Bike Trails in Arbor Vitae8/3/2022 10:39 PM613Artv Trails8/3/2022 10:39 PM614Arut Trails8/3/2022 10:39 PM615Bike Trails in Arbor Vitae <td< td=""><td>602</td><td>Biking trails</td><td></td></td<>	602	Biking trails	
655Public pool with kid features9/2/2022 1:23 PM666More RV Parks for big rigs9/2/2022 12:20 PM667Bike trails by Torch Lake campground9/2/2022 12:20 PM608More dog parks9/2/2022 11:58 AM609Additional primitive or low amenities campgrounds9/2/2022 11:58 AM610Camping9/2/2022 11:58 AM611More campgrounds9/2/2022 11:58 AM612More campgrounds9/2/2022 11:48 AM613Nature programs with guided hikes9/2/2022 11:48 AM614UTV9/2/2022 11:43 AM615Better parks in Eagle River - neighboring communities have beautiful parks that include the basebal diamonds and playground equipment9/2/2022 11:16 AM616Better parks in Eagle River - neighboring communities have beautiful parks that include the basebal diamonds and playground equipment9/2/2022 11:26 AM617ATV/UTV9/2/2022 11:36 AM9/2/2022 11:36 AM618Better parks in Eagle River - neighboring communities have beautiful parks that include the basebal diamonds and playground equipment9/2/2022 11:26 AM619Nontorized activities9/2/2022 11:26 AM9/2/2022 11:26 AM619Nontorized activities9/2/2022 11:26 AM9/2/2022 11:26 AM620Mountain bike trails9/2/2022 11:26 AM9/2/2022 11:26 AM621None snowmobile trails9/2/2022 11:26 AM9/2/2022 11:26 AM622Attri/UTV Trails8/2/2022 10:25 AM9/2/2022 11:26 AM623Attri/UT Trails8/2/2022 2:24 PM9/2	603		
666More RV Parks for big rigs9/2/2022 12:42 PM607Bike trails by Torch Lake campground9/2/2022 12:15 PM608More dog parks9/2/2022 12:15 PM609Additional primitive or low amenities campgrounds9/2/2022 11:53 AM610Camping9/2/2022 11:33 AM611More campgrounds9/2/2022 11:43 AM612Motorcycle trails9/2/2022 11:44 AM613Nature programs with guided hikes9/2/2022 11:44 AM614UTV9/2/2022 11:43 AM615Better parks in Eagle River - neighboring communities have beautiful parks that include the baseball diamonds and playground equipment9/2/2022 11:16 AM616Bike trail connecting to St Germaine9/2/2022 10:58 AM617ATV/UTV9/2/2022 10:58 AM618Pickleball Courts9/2/2022 10:58 AM619norn motized activities9/2/2022 10:59 PM620Mountain bike trails9/1/2022 10:59 PM621Morter ATV Trails8/31/2022 30:2 PM622Bike Trails in Arbor Vitae8/31/2022 30:2 PM623more snownobile trails8/21/2022 11:3 PM624Improve all and Do Not build until facilities are updated8/21/2022 11:3 PM625ATV & UTV Trails8/21/2022 11:3 PM626atving8/21/2022 11:3 PM627Atvi & UTV Trails8/21/2022 11:3 PM628atving8/21/2022 11:3 PM629Atvi & UTV Trails8/21/2022 11:3 PM621Qitonal forest lake campground launch ramps need	604	Paved bike trails	9/2/2022 1:23 PM
666More RV Parks for big rigs9/2/2022 12:42 PM607Bike trails by Torch Lake campground9/2/2022 12:15 PM608More dog parks9/2/2022 12:15 PM609Additional primitive or low amenities campgrounds9/2/2022 11:53 AM610Camping9/2/2022 11:33 AM611More campgrounds9/2/2022 11:43 AM612Motorcycle trails9/2/2022 11:44 AM613Nature programs with guided hikes9/2/2022 11:44 AM614UTV9/2/2022 11:43 AM615Better parks in Eagle River - neighboring communities have beautiful parks that include the baseball diamonds and playground equipment9/2/2022 11:16 AM616Bike trail connecting to St Germaine9/2/2022 10:58 AM617ATV/UTV9/2/2022 10:58 AM618Pickleball Courts9/2/2022 10:58 AM619norn motized activities9/2/2022 10:59 PM620Mountain bike trails9/1/2022 10:59 PM621Morter ATV Trails8/31/2022 30:2 PM622Bike Trails in Arbor Vitae8/31/2022 30:2 PM623more snownobile trails8/21/2022 11:3 PM624Improve all and Do Not build until facilities are updated8/21/2022 11:3 PM625ATV & UTV Trails8/21/2022 11:3 PM626atving8/21/2022 11:3 PM627Atvi & UTV Trails8/21/2022 11:3 PM628atving8/21/2022 11:3 PM629Atvi & UTV Trails8/21/2022 11:3 PM621Qitonal forest lake campground launch ramps need	605	Public pool with kid features	9/2/2022 1:23 PM
607Bike trails by Torch Lake campground9/2/2022 12:20 PM608More dog parks9/2/2022 12:18 PM609Additional primitive or low amenities campgrounds9/2/2022 11:53 AM610Camping9/2/2022 11:63 AM611More campgrounds9/2/2022 11:44 AM612Motorcycle trails9/2/2022 11:44 AM613Nature programs with guided hikes9/2/2022 11:44 AM614UTV9/2/2022 11:43 AM615Biket rails connecting to St Germaine9/2/2022 11:43 AM616Bike trail connecting to St Germaine9/2/2022 10:58 AM617ATV/UTV9/2/2022 10:58 AM618Pickeball Courts9/2/2022 10:58 AM619norn motrized activities9/2/2022 10:59 PM620Mountain bike trails9/1/2022 10:59 PM621Winter ATV Trails8/31/2022 302 PM622Bike Trails in Arbor Vitae8/31/2022 302 PM623more snownobile trails8/31/2022 302 PM624improve all and Do Not build until facilities are updated8/21/2022 11:3 PM625ATV & UTV Trails8/21/2022 11:3 PM626alving8/21/2022 11:3 PM627103/2022 2:0 SP103/2022 2:0 SP628alving103/2022 2:0 SP629alving103/2022 2:0 SP621improve all and Do Not build until facilities are updated8/21/2022 1:13 PM622improve all and Do Not build until facilities are updated piers regardless of campground bier103/2022 1:0:3 AM626	606		9/2/2022 12:42 PM
688More dog parks9/2/2022 12:18 PM690Additional primitive or low amenities campgrounds9/2/2022 11:58 AM610Camping9/2/2022 11:53 AM611More campgrounds9/2/2022 11:48 AM612Motorcycle trails9/2/2022 11:46 AM613Nature programs with guided hikes9/2/2022 11:44 AM614UTV9/2/2022 11:43 AM615Better parks in Eagle River - neighboring communities have beautiful parks that include the9/2/2022 11:43 AM616Bike trail connecting to St Germaine9/2/2022 10:58 AM617AT/VUTV9/2/2022 10:58 AM618Pickleball Courts9/2/2022 10:59 AM619non motorized activities9/2/2022 10:59 PM620Mountain bike trails9/2/2022 10:59 PM621More ATV Trails8/31/2022 302 PM622Bike Trails in Arbor Vitae8/31/2022 302 PM623more snowmobile trails8/29/2022 7:13 PM624Improve all and Do Not build until facilities are updated8/29/2022 7:13 PM625ATV & UTV Trails8/29/2022 7:13 PM626atving10/3/2022 10:13 AM627grade cores10/3/2022 10:13 AM628popen or not.10/3/2022 10:13 AM629atving10/3/2022 10:13 AM621Gravel Biking10/3/2022 10:13 AM622Gravel Biking10/3/2022 10:32 AM623Gravel Biking10/3/2022 10:32 AM624Attore Stake campground launch ramps need piers regardiess of campgr	607		9/2/2022 12:20 PM
609Additional primitive or low amenities campgrounds9/2/2022 11:58 AM610Camping9/2/2022 11:53 AM611More campgrounds9/2/2022 11:48 AM612Motorcycle trails9/2/2022 11:46 AM613Nature programs with guided hikes9/2/2022 11:44 AM614UTV9/2/2022 11:43 AM615Better parks in Eagle River - neighboring communities have beautiful parks that include the9/2/2022 11:16 AM616Bike trail connecting to St Germaine9/2/2022 10:58 AM617ATV/UTV9/2/2022 10:58 AM618Pickleball Courts9/2/2022 10:59 PM619non motorized activities9/2/2022 10:59 PM620Mountain bike trails9/2/2022 10:29 PM621Mountain bike trails8/31/2022 10:29 PM622Bike Trails in Arbor Vitae8/31/2022 10:29 PM623more snowmobile trails8/29/2022 7:13 PM624improve all and Do Not build until facilities are updated8/29/2022 7:13 PM625ATV & UTV Trails8/29/2022 7:13 PM626aving4/27/2022 8:19 AM627aving10/3/2022 10:13 AM628Atro or Sonomobile trails8/29/2022 7:13 PM629aving10/3/2022 10:32 AP71cyclo cross10/3/2022 10:33 AP72JJJ73Gravel Biking10/3/2022 10:32 AM74UTV Trails10/3/2022 10:32 AM75JJJ76Gravel Biking10/3/2022 10:3	608		9/2/2022 12:18 PM
610Camping9/2/2021 11:53 AM611More campgrounds9/2/2021 11:48 AM612Motorcycle trails9/2/2021 11:46 AM613Nature programs with guided hikes9/2/2021 11:46 AM614UTV9/2/2021 11:43 AM615Bitter parks in Eagle River - neighboring communities have beautiful parks that include the baseball diamonds and playground equipment9/2/2021 11:16 AM616Bike trail connecting to St Germaine9/2/2021 11:16 AM617ATV/UTV9/2/2022 10:158 AM618Non motorized activities9/2/2022 10:158 AM619non motorized activities9/2/2022 10:158 AM619Non motorized activities9/2/2022 10:158 AM620Motarcy Trails9/2/2022 10:158 AM621Sike trails in Abor Vitae9/2/2022 10:158 AM622Bike trails in Abor Vitae9/2/2022 10:159 PM623Bike trails in Abor Vitae9/2/2022 10:159 PM624Motare ATV Trails9/2/2022 10:159 PM625Bike Trails in Abor Vitae9/2/2022 10:159 PM626Motare ATV Trails9/2/2022 10:12 AM627Bike Trails in Abor Vitae9/2/2022 10:12 AM628atrong Constantion8/2/2022 10:12 AM629ATV & UTV Trails8/2/2022 10:12 AM621Att & UTV Trails8/2/2022 10:12 AM7 <b>2</b> Ord10/2/2022 10:12 AM7Att & UTV Trails10/2/2022 10:12 AM7Att & UTV Trails10/2/2022 10:12 AM7Att & UTV Trai	609		9/2/2022 11:58 AM
611More campgrounds9/2/2022 11:48 AM612Motorcycle trails9/2/2022 11:46 AM613Nature programs with guided hikes9/2/2022 11:46 AM614UTV9/2/2022 11:43 AM615Better parks in Eagle River - neighboring communities have beautiful parks that include the baseball diamonds and playground equipment9/2/2022 11:16 AM616Bike trail connecting to St Germaine9/2/2022 10:58 AM617ATV/UTV9/2/2022 01:16 AM618Pickleball Courts9/2/2022 01:16 AM619non motorized activities9/2/2022 01:16 AM619non motorized activities9/2/2022 01:16 AM619Nontain bike trails9/2/2022 01:16 AM619Nontain bike trails9/2/2022 01:16 AM620Mountain bike trails9/2/2022 01:16 AM621Nontorized activities9/1/2022 01:05 PM622Bike Trails in Arbor Vitae9/1/2022 10:15 PM623More snownobile trails8/31/2022 10:21 AM624Minor ATV Trails8/21/2022 10:32 AM625ATV & UTV Trails8/21/2022 10:32 PM626Airing8/21/2022 10:32 PM627Atria Ind Do Not build until facilities are updated8/21/2022 10:32 AM628Atro & UTV Trails10/3/2022 10:31 AM629Atro & Other10/3/2022 10:31 AM621Atro & Standard And And And And And And And And And An			
612Motorcycle trails9/2/2022 11:46 AM613Nature programs with guided hikes9/2/2022 11:43 AM614UTV9/2/2022 11:43 AM615Better parks in Eagle River - neighboring communities have beautiful parks that include the baseball diamonds and playground equipment9/2/2022 11:16 AM616Bike trail connecting to St Germaine9/2/2022 10:58 AM617ATV/UTV9/2/2022 9:01 AM618Pickleball Courts9/2/2022 9:01 AM619non motorized activities9/2/2022 9:01 AM619non motorized activities9/1/2022 9:01 AM619Nontari bike trails9/1/2022 9:01 AM620Mountain bike trails9/1/2022 9:01 AM621Winter ATV Trails9/1/2022 9:01 AM622Bike Trails in Arbor Vitae9/1/2022 9:01 AM623more snownobile trails9/1/2022 9:01 AM624Improve all and Do Not build until facilities are updated9/2/2022 9:01 AM625ATV & UTV Trails9/2/2022 9:01 AM626atving9/2/2022 9:01 AM627atving9/2/2022 9:01 AM628atving9/2/2022 9:01 AM629atving0/2/2022 9:02 AM620ATV & UTV Trails9/2/2022 9:02 AM621give all and Do Not build until facilities are updated9/2/2022 9:03 AM625ATV & UTV Trails10/3/2022 10:13 AM626given or not.10/3/2022 9:05 AM7Juional forest lake campground launch ramps need piers regardless of campground being gin	611		
613Nature programs with guided hikes9/2/2022 11:44 AM614UTV9/2/2022 11:43 AM615Better parks in Eagle River - neighboring communities have beautiful parks that include the baseball diamonds and playground equipment9/2/2022 11:16 AM616Bike trail connecting to St Germaine9/2/2022 10:58 AM617ATV/UTV9/2/2022 9:01 AM618Pickleball Courts9/2/2022 9:01 AM619non motorized activities9/2/2022 10:59 PM620Mountain bike trails9/1/2022 10:59 PM621Winter ATV Trails9/1/2022 10:59 PM622Bike Trails in Arbor Vitae9/3/2022 6:14 PM623Bike Trails in Arbor Vitae8/3/2022 6:14 PM624Bike Trails in Arbor Vitae8/3/2022 3:02 PM625Atv UTV Trails8/3/2022 3:32 PM626Atving8/2/2022 7:13 PM627Atv Germanic8/2/2022 7:13 PM628Atving8/2/2022 7:13 PM629Atving8/2/2022 7:13 PM621Atving8/2/2022 7:13 PM622Atving8/2/2022 7:13 PM623Atving8/2/2022 3:33 PM624Atving8/2/2022 7:13 PM625Atving8/2/2022 7:13 PM626Atving10/3/2022 10:13 AM627Atving10/3/2022 10:13 AM628Atving10/3/2022 9:55 AM73Gravel Biking10/3/2022 7:03 AM74AneNone10/3/2022 7:03 AM74NoeNone10/	612		9/2/2022 11:46 AM
614UTV9/2/202 11:43 AM615Better parks in Eagle River - neighboring communities have beautiful parks that include the baseball diamonds and playground equipment9/2/202 11:16 AM616Bike trail connecting to St Germaine9/2/202 10:58 AM617ATV/UTV9/2/202 9:01 AM618Pickleball Courts9/2/202 8:11 AM619non motorized activities9/1/202 10:59 PM620Mountain bike trails9/1/202 7:12 AM621Winter ATV Trails8/31/202 6:14 PM622Bike Trails in Arbor Vitae8/31/202 6:14 PM623more snownobile trails8/31/202 7:13 PM624improve all and Do Not build until facilities are updated8/29/202 7:13 PM625ATV & UTV Trails8/27/202 8:13 AM626atving8/27/202 8:19 AM720.010.01/202 9:01 AM626atving0.02/202 9:01 AM627Store snownobile trails8/29/202 7:13 PM628Atv & UTV Trails8/29/202 2:48 PM629atving0.01/202 10:13 AM72National forest lake campground launch ramps need piers regardless of campground being10/3/202 9:55 AM3Gravel Biking10/3/202 7:03 AM10/3/202 7:03 AM4None10/3/202 11:02 PM10/3/202 11:02 PM5Tails along the river/lake10/1/202 3:41 PM	613		9/2/2022 11:44 AM
baseball diamonds and playground equipment           616         Bike trail connecting to St Germaine         9/2/022 10:58 AM           617         ATV/UTV         9/2/022 9:01 AM           618         Pickleball Courts         9/2/022 10:59 PM           619         Pickleball Courts         9/2/022 10:59 PM           620         Non motorized activities         9/1/2022 10:59 PM           621         Non motorized activities         9/1/2022 10:59 PM           622         Muntain bike trails         9/1/2022 7:12 AM           623         Moutain bike trails         9/1/2022 7:13 PM           624         Bike Trails in Arbor Vitae         8/31/2022 3:02 PM           625         More snowmobile trails         8/31/2022 7:13 PM           626         Improve all and Do Not build until facilities are updated         8/29/2022 7:13 PM           627         Improve all and Do Not build until facilities are updated         8/29/2022 7:13 PM           628         ATV & UTV Trails         8/21/2022 1:32 AM           629         atria do no for stilla in Arbor Vitae         8/21/2022 1:32 AM           629         atria do no for stilla in Arbor Vitae         8/21/2022 1:32 AM           621         atria do no for stilla in Arbor Vitae         8/21/2022 1:32 AM           622	614	UTV	9/2/2022 11:43 AM
617ATV/UTV9/2/202 9:01 AM618Pickleball Courts9/2/202 9:01 AM619non motorized activities9/2/202 10:59 PM620Mountain bike trails9/1/2022 10:59 PM621Winter ATV Trails9/1/2022 7:12 AM622Bike Trails in Arbor Vitae8/31/2022 6:14 PM623more snowmobile trails8/31/2022 3:02 PM624Improve all and Do Not build until facilities are updated8/29/2022 7:13 PM625ATV & UTV Trails8/29/2022 7:13 PM626atving8/29/2022 2:48 PM627g.2010 cross10/3/2022 10:13 AM7Q.10 cross10/3/2022 10:13 AM1cyclo cross10/3/2022 10:13 AM2National forest lake campground launch ramps need piers regardless of campground being10/3/2022 9:55 AM3Gravel Biking10/3/2022 10:03 AM4None10/1/2022 11:02 PM5Trails along the river/lake10/1/2022 11:02 PM	615		9/2/2022 11:16 AM
618Pickleball Courts9/2/2028 6.11 AM619non motorized activities9/1/2022 10:59 PM620Mountain bike trails9/1/2022 7:12 AM621Winter ATV Trails8/31/2022 6:14 PM622Bike Trails in Arbor Vitae8/31/2022 3:02 PM623more snowmobile trails8/29/2022 7:13 PM624improve all and Do Not build until facilities are updated8/29/2022 3:33 PM625ATV & UTV Trails8/29/2022 2:48 PM626atving8/27/2022 8:19 AM72Otoross10/3/2022 0:13 AM1cyclo cross10/3/2022 0:13 AM2National forest lake campground launch ramps need piers regardless of campground being10/3/2022 9:55 AM3Gravel Biking10/3/2022 11:02 PM4None10/1/2022 11:02 PM5Trails along the river/lake10/1/2022 11:02 PM	616	Bike trail connecting to St Germaine	9/2/2022 10:58 AM
619non motorized activities9/1/2022 10:59 PM620Mountain bike trails9/1/2022 7:12 AM621Winter ATV Trails8/31/2022 6:14 PM622Bike Trails in Arbor Vitae8/31/2022 6:14 PM623more snowmobile trails8/31/2022 3:02 PM624improve all and Do Not build until facilities are updated8/29/2022 7:13 PM625ATV & UTV Trails8/29/2022 2:48 PM626atving8/29/2022 2:48 PM627atving0/27/2022 8:19 AM7cyclo cross10/3/2022 10:13 AM1cyclo cross10/3/2022 10:13 AM2National forest lake campground launch ramps need piers regardless of campground being open or not.10/3/2022 9:55 AM3Gravel Biking10/3/2022 10:20 AM4None10/1/2022 11:02 PM5Trails along the river/lake10/1/2022 11:02 PM	617	ATV/UTV	9/2/2022 9:01 AM
620Mountain bike trails9/1/2022 7:12 AM621Winter ATV Trails8/31/2022 6:14 PM622Bike Trails in Arbor Vitae8/31/2022 3:02 PM623more snownobile trails8/29/2022 7:13 PM624improve all and Do Not build until facilities are updated8/29/2022 3:33 PM625ATV & UTV Trails8/29/2022 2:48 PM626atving8/27/2022 8:19 AM <b># 10</b> cyclo cross101/2022 10:13 AM1cyclo cross10/3/2022 10:13 AM2National forest lake campground launch ramps need piers regardless of campground being open or not.10/3/2022 9:55 AM3Gravel Biking10/3/2022 10:13 AM4None10/1/2022 11:02 PM5Tails along the river/lake10/1/2022 11:02 PM	618	Pickleball Courts	9/2/2022 8:11 AM
621Winter ATV Trails8/31/2022 6:14 PM622Bike Trails in Arbor Vitae8/31/2022 3:02 PM623more snownobile trails8/29/2022 7:13 PM624improve all and Do Not build until facilities are updated8/29/2022 3:33 PM625ATV & UTV Trails8/29/2022 2:48 PM626atving8/27/2022 8:19 AM7cyclo cross10/3/2022 10:13 AM1cyclo cross10/3/2022 10:13 AM2National forest lake campground launch ramps need piers regardless of campground being open or not.10/3/2022 9:55 AM3Gravel Biking10/3/2022 7:03 AM4None10/1/2022 11:02 PM5Trails along the river/lake10/1/2022 3:41 PM	619	non motorized activities	9/1/2022 10:59 PM
622Bike Trails in Arbor Vitae8/31/2022 3:02 PM623more snowmobile trails8/29/2022 7:13 PM624improve all and Do Not build until facilities are updated8/29/2022 3:33 PM625ATV & UTV Trails8/29/2022 2:48 PM626atving8/27/2022 8:19 AM72.DATE1cyclo cross10/3/2022 10:13 AM2National forest lake campground launch ramps need piers regardless of campground being open or not.10/3/2022 9:55 AM3Gravel Biking10/3/2022 7:03 AM4None10/1/2022 11:02 PM5Trails along the river/lake10/1/2022 3:41 PM	620	Mountain bike trails	9/1/2022 7:12 AM
623more snowmobile trails8/29/2022 7:13 PM624improve all and Do Not build until facilities are updated8/29/2022 3:33 PM625ATV & UTV Trails8/29/2022 2:48 PM626atving8/27/2022 8:19 AM#2.DATE1cyclo cross10/3/2022 10:13 AM2National forest lake campground launch ramps need piers regardless of campground being open or not.10/3/2022 9:55 AM3Gravel Biking10/3/2022 7:03 AM4None10/1/2022 11:02 PM5Trails along the river/lake10/1/2022 3:41 PM	621	Winter ATV Trails	8/31/2022 6:14 PM
624improve all and Do Not build until facilities are updated8/29/2022 3:33 PM625ATV & UTV Trails8/29/2022 2:48 PM626atving8/27/2022 8:19 AM#2.DATE1cyclo cross10/3/2022 10:13 AM2National forest lake campground launch ramps need piers regardless of campground being open or not.10/3/2022 9:55 AM3Gravel Biking10/3/2022 7:03 AM4None10/1/2022 11:02 PM5Trails along the river/lake10/1/2022 3:41 PM	622	Bike Trails in Arbor Vitae	8/31/2022 3:02 PM
625ATV & UTV Trails8/29/202 2:48 PM626atving8/27/2022 8:19 AM#2.DATE1cyclo cross10/3/2022 10:13 AM2National forest lake campground launch ramps need piers regardless of campground being open or not.10/3/2022 9:55 AM3Gravel Biking10/3/2022 7:03 AM4None10/1/2022 11:02 PM5Trails along the river/lake10/1/2022 3:41 PM	623	more snowmobile trails	8/29/2022 7:13 PM
626aving8/27/2022 8:19 AM#2.DATE1cyclo cross10/3/2022 10:13 AM2National forest lake campground launch ramps need piers regardless of campground being open or not.10/3/2022 9:55 AM3Gravel Biking10/3/2022 7:03 AM4None10/1/2022 11:02 PM5Trails along the river/lake10/1/2022 3:41 PM	624	improve all and Do Not build until facilities are updated	8/29/2022 3:33 PM
#2.DATE1cyclo cross10/3/2022 10:13 AM2National forest lake campground launch ramps need piers regardless of campground being open or not.10/3/2022 9:55 AM3Gravel Biking10/3/2022 7:03 AM4None10/1/2022 11:02 PM5Trails along the river/lake10/1/2022 3:41 PM	625	ATV & UTV Trails	8/29/2022 2:48 PM
1cyclo cross10/3/2022 10:13 AM2National forest lake campground launch ramps need piers regardless of campground being open or not.10/3/2022 9:55 AM3Gravel Biking10/3/2022 7:03 AM4None10/1/2022 11:02 PM5Trails along the river/lake10/1/2022 3:41 PM	626	atving	8/27/2022 8:19 AM
2National forest lake campground launch ramps need piers regardless of campground being open or not.10/3/2022 9:55 AM3Gravel Biking10/3/2022 7:03 AM4None10/1/2022 11:02 PM5Trails along the river/lake10/1/2022 3:41 PM	#	2.	DATE
open or not.Indext definition3Gravel Biking10/3/2022 7:03 AM4None10/1/2022 11:02 PM5Trails along the river/lake10/1/2022 3:41 PM	1	cyclo cross	10/3/2022 10:13 AM
4         None         10/1/2022 11:02 PM           5         Trails along the river/lake         10/1/2022 3:41 PM	2		10/3/2022 9:55 AM
5 Trails along the river/lake 10/1/2022 3:41 PM	3	Gravel Biking	10/3/2022 7:03 AM
	4	None	10/1/2022 11:02 PM
6 Bike trails 10/1/2022 12:01 PM	5	Trails along the river/lake	10/1/2022 3:41 PM
	6	Bike trails	10/1/2022 12:01 PM

7	Boating safety by removing down trees in Cranberry/Catfish thoroughfare	10/1/2022 11:35 AM
8	Road crews in the winter that appreciate snowmobiling and do not scrape the road shoulders to the bare ground. Not going to be the snowmobile capital of the world if the current practice continues.	10/1/2022 10:47 AM
9	Treetop Obstacle Courses	10/1/2022 8:18 AM
10	Quiet sports	10/1/2022 8:11 AM
11	Snowshoeing	9/30/2022 2:36 PM
12	More cross country ski trails	9/30/2022 1:31 PM
13	Prevention of ATV on roads	9/30/2022 10:56 AM
14	work with DNR and towns to improve boat launches	9/30/2022 9:41 AM
15	Mountain bike trails	9/30/2022 8:02 AM
16	Hiking	9/30/2022 6:03 AM
17	Cross Country ski trails	9/29/2022 11:05 PM
18	Safe biking on rural roads	9/29/2022 7:50 PM
19	More hiking trails	9/29/2022 5:10 PM
20	More bike trails from St Germain to Eagle River.	9/29/2022 2:04 PM
21	Improved boat landing parking	9/29/2022 1:50 PM
22	Kayaking	9/28/2022 10:33 PM
23	Pickleball	9/28/2022 9:36 PM
24	Sledding hill	9/28/2022 9:22 PM
25	biking	9/28/2022 9:19 PM
26	More hiking trails	9/28/2022 8:24 PM
27	bird watching/nature viewing	9/28/2022 4:31 PM
28	More public boat launchs	9/28/2022 3:37 PM
29	off leash dog areas	9/28/2022 12:35 PM
30	Hiking	9/27/2022 7:40 PM
31	Biking	9/27/2022 3:44 PM
32	Festivals	9/27/2022 2:29 PM
33	Long Distance hiking trails	9/27/2022 11:53 AM
34	Continued support and expansion of the bike trail system	9/27/2022 10:23 AM
35	Back Country Cross Country Skiing	9/26/2022 8:39 PM
36	Extend paved bike trails	9/26/2022 8:37 PM
37	sprint triatholons	9/26/2022 8:27 PM
38	walking / hiking / ski trails	9/26/2022 8:04 PM
39	Kayaking	9/26/2022 6:41 PM
40	Bike trails	9/26/2022 5:12 PM
41	Kayaking	9/26/2022 3:44 PM
42	Snow shoeing	9/25/2022 10:00 PM
43	more hiking trails	9/25/2022 8:33 PM

45Atv9425/2022 7:29 PM46Kayaking9425/2022 7:55 PM47Cross country skiing9425/2022 8:55 PM48More bike paths - connect Mantowish Waters to Minocqua9425/2022 1:23 PM49Basketball court9425/2022 1:23 PM50bicycling9425/2022 1:33 PM51More waking trails9425/2022 1:33 PM52Or coss country ski trails9425/2022 1:33 PM53Cross country ski trails9425/2022 1:33 AM54Pickleball9425/2022 1:33 AM55Snowshoeing9425/2022 1:33 AM56Bike trail rom Boulder Junction to Presque Isle9426/2022 1:35 PM57Hiking9424/2022 1:35 PM58Bilong9424/2022 1:35 PM59Increased bicycle trail connection across the country9424/2022 1:35 PM59Increased bicycle trail connection across the country9424/2022 1:35 PM59Increased bicycle trail connection across the country9424/2022 1:35 PM50biking9424/2022 1:35 PM51More bicycling paths9424/2022 1:36 PM52consoling and padding maps of good routes9424/2022 1:36 PM53Cross country sking9424/2022 1:36 PM54Hiking'sonwohore trails9424/2022 1:36 PM55Kate park9424/2022 1:36 PM56Italis9424/2022 1:36 PM57Hiking'sonwohore trails9424/2022 1:36 PM58Bird sanctuary9424/2022 1:36 PM59Hiking'sonw	44	More dog parks	9/25/2022 7:54 PM
47Cross country sking925/2022 4:33 PM48More bike paths - connect Manitowish Waters to Minoequa925/2022 3:28 PM49Basketball court925/2022 1:23 PM50bicycling925/2022 1:34 PM51More waking trails925/2022 7:40 AM52Hiking and padding to natural and cultural resources in the Northwoods925/2022 7:32 AM53Cross country ski trails925/2022 7:22 AM54Pickleball925/2022 7:22 AM55Sonoshoring925/2022 7:22 AM56Bike trail from Boulder Junction to Presque Isle924/2022 1:35 PM57Hiking924/2022 1:03 FPM58biking924/2022 8:07 PM59increased bicycle trail connection across the country924/2022 8:07 PM60hiking trails924/2022 7:32 PM61More bicycling paths924/2022 7:32 PM62Cross country sking924/2022 7:32 PM63Canoeing and padding maps of good routes924/2022 7:31 PM64Hiking/snowshoe trails923/2022 3:35 PM65trails922/2022 1:34 AM67More community-sponsored outdoor music events923/2022 3:30 PM68Bird sanctury922/2022 1:32 AM79Quiet Iking trails922/2022 1:32 AM71Pickle ball922/2022 1:32 AM72Bird sanctury922/2022 1:32 AM73extending cross country ski trails922/2022 1:32 AM74Pickle ball922/2022 1:30 AM75Expa	45	Atv	9/25/2022 7:29 PM
48More bike paths - connect Manitowish Waters to Minocqua925/2022 3:28 PM49Basketball court9/25/2022 1:23 PM50bicycling9/25/2022 9:19 AM51More walking trails9/25/2022 9:19 AM52Hiking and paddling to natural and cultural resources in the Northwoods9/25/2022 7:40 AM53Cross country skil trails9/25/2022 7:36 AM54Pickleball9/25/2022 7:36 AM55Snowshoeing9/25/2022 7:36 AM56Bike trail from Boulder Junction to Presque Isle9/24/2022 10:35 PM57Hiking9/24/2022 10:35 PM58biking9/24/2022 8:39 PM59Increased bicycle trail connection across the country9/24/2022 8:30 PM60hiking trails9/24/2022 7:40 PM61More bicycling paths9/24/2022 7:40 PM62Cross country skiling9/24/2022 7:40 PM63canceing and paddling maps of good routes9/24/2022 7:40 PM64Skate park9/24/2022 7:40 PM65HikingSnowshoe trails9/24/2022 7:40 PM66HikingSnowshoe trails9/24/2022 7:40 PM67More community-sponsored outdoor music events9/24/2022 7:40 PM68Bird sanctuary9/24/2022 1:40 PM69Camping facilities for horses9/22/2022 3:30 PM61HikingSnowshoe trails9/22/2022 1:40 PM62Gamping facilities for horses9/22/2022 1:40 PM73Bird sanctuary9/22/2022 1:40 PM74Neck brail from	46	Kayaking	9/25/2022 5:55 PM
49Basketball court9/25/2022 1:23 PM50bicycling9/25/2022 9:19 AM51More walking trails9/25/2022 8:18 AM52Hiking and paddling to natural and cultural resources in the Northwoods9/25/2022 7:20 AM53Cross country ski trails9/25/2022 7:22 AM54Pickleball9/25/2022 7:22 AM55Snowshoeing9/25/2022 1:35 AM56Bike trail from Boulder Junction to Presque Isle9/24/2022 1:03 SPM57Hiking9/24/2022 1:03 SPM58biking9/24/2022 1:03 SPM59Increased bicycle trail connection across the country9/24/2022 1:02 PM61More bicycling paths9/24/2022 7:40 PM62Cross country skiling9/24/2022 7:40 PM63canceing and paddling maps of good routes9/24/2022 7:40 PM64Skate park9/24/2022 7:40 PM65Hikingsnowshoe trails9/24/2022 7:40 PM66Hikingsnowshoe trails9/24/2022 7:40 PM67More community-sponsored outdoor music events9/24/2022 7:40 PM68Bird sanctuary9/23/2022 5:94 AM69Camping facilities for horses9/23/2022 1:40 PM61More community-sponsored outdoor music events9/23/2022 1:42 PM70Quet hiking trails9/22/2022 1:43 PM71Pickle ball9/22/2022 1:43 PM72Bike trail from Win Man to Presque Isle9/22/2022 1:43 PM73extending cross country ski trails9/22/2022 1:42 PM74 <td< td=""><td>47</td><td>Cross country skiing</td><td>9/25/2022 4:53 PM</td></td<>	47	Cross country skiing	9/25/2022 4:53 PM
Interval         Interval           50         bicycling         9/25/2022 9:19 AM           51         More walking trails         9/25/2022 8:18 AM           52         Hiking and paddling to natural and cultural resources in the Northwoods         9/25/2022 7:26 AM           53         Cross country ski trails         9/25/2022 7:26 AM           54         Pickleball         9/25/2022 7:25 AM           55         Snowshoeing         9/25/2022 1:25 SM           56         Bite trail from Boulder Junction to Presque Isle         9/24/2022 1:25 SPM           57         Hiking         9/24/2022 1:25 PM           58         Inking         9/24/2022 1:29 CM           59         increased bicycle trail connection across the country         9/24/2022 8:09 PM           59         increased bicycle trail connection across the country         9/24/2022 7:42 PM           61         More bicycling paths         9/24/2022 7:42 PM           62         Cross country skiing         9/24/2022 7:42 PM           63         canoeing and padding maps of good routes         9/24/2022 7:42 PM           64         Skate park         9/24/2022 7:42 PM           65         trails         9/24/2022 7:42 PM           66         Hiking/snowshoe trails         9/24/2022 1:4	48	More bike paths - connect Manitowish Waters to Minocqua	9/25/2022 3:28 PM
51More walking trails9/25/2022 8:18 AM52Hiking and paddling to natural and cultural resources in the Northwoods9/25/2022 7:40 AM53Cross country ski trails9/25/2022 7:36 AM54Pickleball9/25/2022 7:22 AM55Snowshoeing9/25/2022 1:23 S AM56Bike trail from Boulder Junction to Presque Isle9/24/2022 1:0:35 PM57Hiking9/24/2022 1:0:35 PM58biking9/24/2022 1:0:35 PM59increased bicycle trail connection across the country9/24/2022 1:0:37 PM59increased bicycle trail connection across the country9/24/2022 7:42 PM61More bicycling paths9/24/2022 7:42 PM62Cross country skiing9/24/2022 7:39 PM63canoeing and paddling maps of good routes9/24/2022 7:30 PM64Skate park9/24/2022 7:30 PM65trails9/22/2022 1:03 FM66Hiking/snowshoe trails9/22/2022 1:03 FM67More community-sponsored outdoor music events9/23/2022 1:49 FM68Bird sanctuary9/22/2022 1:25 PM79Quiet hiking trails9/22/2022 1:25 PM71Pickle ball9/22/2022 1:25 PM72Bike trail from Win Man to Presque Isle9/22/2022 1:25 PM73extending cross country ski trails9/22/2022 1:25 PM74Niking trails9/22/2022 1:03 AM75Expand bike trails in eastem Vilas Cty9/22/2022 1:25 PM74Niking trails9/22/2022 1:03 AM <td< td=""><td>49</td><td>Basketball court</td><td>9/25/2022 1:23 PM</td></td<>	49	Basketball court	9/25/2022 1:23 PM
52         Hiking and paddling to natural and cultural resources in the Northwoods         9/25/2022 7:40 AM           53         Cross country ski trails         9/25/2022 7:36 AM           54         Pickleball         9/25/2022 7:22 AM           55         Snowshoeing         9/25/2022 12:35 AM           56         Bike trail from Boulder Junction to Presque Isle         9/24/2022 10:35 PM           57         Hiking         9/24/2022 8:09 PM           58         biking         9/24/2022 8:09 PM           59         increased bicycle trail connection across the county         9/24/2022 8:09 PM           59         hiking trails         9/24/2022 8:09 PM           51         More bicycling paths         9/24/2022 7:40 PM           52         Cross country skiing         9/24/2022 7:40 PM           53         canceing and paddling maps of good routes         9/24/2022 7:08 PM           54         Skate park         9/24/202 1:49 PM           55         trails         9/23/2022 5:59 PM           56         frails sanctuary         9/23/2022 5:59 PM           57         Hiking/snowshote trails         9/23/2022 5:30 PM           58         Bird sanctuary         9/23/2022 1:43 AM           59         Camping facititites for horses <td< td=""><td>50</td><td>bicycling</td><td>9/25/2022 9:19 AM</td></td<>	50	bicycling	9/25/2022 9:19 AM
53         Cross country ski trails         9/25/202 7:36 AM           54         Picklebal         9/25/202 7:22 AM           55         Snowshoeing         9/25/202 12:35 AM           56         Bike trail from Boulder Junction to Presque Isle         9/24/202 12:35 PM           57         Hiking         9/24/202 8:09 PM           58         biking         9/24/202 8:09 PM           59         increased bicycle trail connection across the county         9/24/202 8:09 PM           59         increased bicycle trail connection across the county         9/24/202 8:07 PM           60         hiking trails         9/24/202 7:42 PM           61         More bicycling paths         9/24/202 7:40 PM           62         Cross country skiing         9/24/202 7:08 PM           63         canoeing and paddling maps of good routes         9/24/202 7:09 PM           64         Skate park         9/24/202 7:08 PM           65         trails         9/24/202 7:08 PM           66         Hiking/snowshoe trails         9/23/202 7:08 PM           67         More community-sponsored outdoor music events         9/23/202 2:03 AM           69         Camping facilities for horses         9/22/202 2:140 PM           71         Pickle bal         9/22/202 2:	51	More walking trails	9/25/2022 8:18 AM
54Pickleball9/25/2022 7:22 AM55Snowshoeing9/25/2022 12:35 AM56Bike trail from Boulder Junction to Presque Isle9/24/2022 10:35 PM57Hiking9/24/2022 8:29 PM58biking9/24/2022 8:29 PM59increased bicycle trail connection across the county9/24/2022 8:07 PM60hiking trails9/24/2022 7:42 PM61More bicycling paths9/24/2022 7:42 PM62Cross country skiing9/24/2022 7:40 PM63canceing and paddling maps of good routes9/24/2022 7:43 PM64Skate park9/24/2022 7:48 PM65trails9/22/2022 7:89 PM66Hiking/snowshoe trails9/23/2022 5:59 PM67More community-sponsored outdoor music events9/23/2022 5:59 PM68Bird sanctuary9/23/2022 7:43 AM69Camping facilities for horses9/23/2022 7:43 PM71Pickle ball9/22/2022 7:43 PM72Bike trail from Win Man to Presque Isle9/22/2022 7:43 PM73extending cross country ski trails9/22/2022 7:59 PM74hiking trails9/22/2022 7:59 AM75Expand bike trails in eastern Vilas Cty9/22/2022 7:40 AM76Reduce ATV traffic.9/22/2022 7:18 AM77More waiking/hiking trails9/22/2022 7:18 AM78Kayaking9/21/2022 7:18 AM79bicycle trails9/21/2022 7:18 AM78Kayaking9/21/2022 7:18 AM79bicycle trails	52	Hiking and paddling to natural and cultural resources in the Northwoods	9/25/2022 7:40 AM
Simulation         Distribution           55         Snowshoeing         925/2022 10:35 PM           56         Bike trail from Boulder Junction to Presque Isle         924/2022 8:29 PM           57         Hiking         924/2022 8:29 PM           58         biking         924/2022 8:09 PM           59         increased bicycle trail connection across the county         924/2022 8:09 PM           59         increased bicycle trail connection across the county         924/2022 7:42 PM           61         More bicycling paths         924/2022 7:31 PM           62         Cross country skiing         924/2022 7:31 PM           63         canoeing and paddling maps of good routes         924/2022 7:08 PM           64         Skate park         924/2022 7:08 PM           65         trails         924/2022 7:31 PM           66         Hiking/snowshoe trails         924/2022 7:49 PM           67         Kate park         924/2022 7:49 PM           68         Skate park         924/2022 7:49 PM           69         Trails         923/2022 7:49 PM           69         More community-sponsored outdoor music events         923/2022 9:30 PM           69         Camping facilities for horses         922/2022 7:43 AM           69 <td>53</td> <td>Cross country ski trails</td> <td>9/25/2022 7:36 AM</td>	53	Cross country ski trails	9/25/2022 7:36 AM
56         Bike trail from Boulder Junction to Presque Isle         9/24/2022 10:35 PM           57         Hiking         9/24/2022 8:29 PM           58         biking         9/24/2022 8:09 PM           59         increased bicycle trail connection across the county         9/24/2022 8:07 PM           60         hiking trails         9/24/2022 7:42 PM           61         More bicycling paths         9/24/2022 7:40 PM           62         Cross country skiing         9/24/2022 7:31 PM           63         caneeing and paddling maps of good routes         9/24/2022 7:08 PM           64         Skate park         9/24/2022 7:08 PM           65         trails         9/24/2022 7:31 PM           66         Hiking/snowshoe trails         9/24/2022 7:34 PM           67         More community-sponsored outdoor music events         9/23/2022 9:36 AM           68         Bird sanctuary         9/23/2022 9:36 AM           69         Camping facilities for horses         9/22/2022 1:43 PM           69         Camping facilities for horses         9/22/2022 1:24 PM           71         Pickle ball         9/22/2022 1:25 PM           72         Bike trail from Win Man to Presque Isle         9/22/2022 1:25 PM           73         extending cross country ski	54	Pickleball	9/25/2022 7:22 AM
57         Hiking         9/24/2028 8:29 PM           58         biking         9/24/2028 8:09 PM           59         increased bicycle trail connection across the county         9/24/2028 8:07 PM           60         hiking trails         9/24/2028 8:07 PM           61         More bicycling paths         9/24/2027 7:42 PM           61         More bicycling paths         9/24/2027 7:31 PM           62         Cross country skiing         9/24/2022 7:31 PM           63         canoeing and paddling maps of good routes         9/24/2022 7:30 PM           64         Skate park         9/24/2022 1:49 PM           65         trails         9/24/2022 7:30 PM           66         Hiking/snowshoe trails         9/23/2022 5:59 PM           67         More community-sponsored outdoor music events         9/23/2022 9:36 AM           68         Bird sanctuary         9/23/2022 1:43 AM           69         Camping facilities for horses         9/22/2022 1:29 PM           71         Pickle ball         9/22/2022 1:29 PM           72         Bike trail from Win Man to Presque Isle         9/22/2022 1:29 PM           73         extending cross country ski trails         9/22/2022 1:30 AM           74         hiking trails         9/22/2022 1:30 AM <td>55</td> <td>Snowshoeing</td> <td>9/25/2022 12:35 AM</td>	55	Snowshoeing	9/25/2022 12:35 AM
bit         pi/24/2022 8:09 PM           59         increased bicycle trail connection across the county         9/24/2022 8:07 PM           60         hiking trails         9/24/2022 7:42 PM           61         More bicycling paths         9/24/2022 7:31 PM           62         Cross county sking         9/24/2022 7:31 PM           63         canoeing and paddling maps of good routes         9/24/2022 7:39 PM           64         Skate park         9/24/2022 1:49 PM           65         trails         9/23/2022 5:59 PM           66         Hiking/snowshoe trails         9/23/2022 9:36 AM           67         More community-sponsored outdoor music events         9/23/2022 7:43 AM           68         Bird sanctuary         9/23/2022 7:43 AM           69         Camping facilities for horses         9/22/202 1:40 AM           71         Pickle ball         9/22/202 2:33 DPM           72         Bike trail from Win Man to Presque Isle         9/22/202 2:54 PM           73         extending cross country ski trails         9/22/202 2:59 PM           74         Niking trails         9/22/202 2:54 PM           75         Expand bike trails in eastern Vilas Cty         9/22/202 2:54 PM           76         More walking/hiking trails         9/22/202 2	56	Bike trail from Boulder Junction to Presque Isle	9/24/2022 10:35 PM
59increased bicycle trail connection across the county9/24/2022 8:07 PM60hiking trails9/24/2022 7:42 PM61More bicycling paths9/24/2022 7:40 PM62Cross county skiing9/24/2022 7:31 PM63canoeing and paddling maps of good routes9/24/2022 7:08 PM64Skate park9/24/2022 1:49 PM65trails9/22/2022 5:59 PM66Hiking/snowshoe trails9/23/2022 9:36 AM67More community-sponsored outdoor music events9/23/2022 9:36 AM68Bird sanctuary9/23/2022 7:43 AM69Camping facilities for horses9/22/2022 1:29 PM70Quiet hiking trails9/22/2022 1:29 PM71Pickle ball9/22/2022 1:259 PM72Bike trail from Win Man to Presque Isle9/22/2022 1:259 PM73extending cross country ski trails9/22/2022 1:259 PM74hiking trails9/22/2022 1:259 PM75Expand bike trails in eastern Vilas Cty9/22/2022 1:259 PM76Reduce ATV traffic.9/22/2022 1:36 AM77More walking/hiking trails9/22/2022 1:38 AM78Kayaking9/22/2022 1:38 PM79bicycle trails in eastern Vilas Cty9/22/2022 1:38 AM78Kayaking9/21/2022 9:35 PM79bicycle trails9/21/2022 9:35 PM79bicycle trails9/21/2022 9:35 PM79bicycle trails9/21/2022 9:35 PM71State for brises for brises9/21/2022 9:35 PM73 </td <td>57</td> <td>Hiking</td> <td>9/24/2022 8:29 PM</td>	57	Hiking	9/24/2022 8:29 PM
60hiking trails9/24/2022 7:42 PM61More bicycling paths9/24/2022 7:30 PM62Cross county skiing9/24/2022 7:31 PM63canoeing and paddling maps of good routes9/24/2022 7:08 PM64Skate park9/24/2022 1:49 PM65trails9/22/2022 9:36 AM66Hiking/snowshoe trails9/23/2022 9:36 AM67More community-sponsored outdoor music events9/23/2022 9:36 AM68Bird sanctuary9/23/2022 9:36 AM69Camping facilities for horses9/22/2022 1:42 PM70Quiet hiking trails9/22/2022 1:42 PM71Pickle ball9/22/2022 1:32 PM72Bike trail from Win Man to Presque Isle9/22/2022 1:25 PM73extending cross country ski trails9/22/2022 1:25 PM74hiking trails9/22/2022 1:25 PM75Expand bike trails in eastern Vilas Cty9/22/2022 1:140 AM76Reduce ATV traffic.9/22/2022 1:36 AM77More walking/hiking trails9/22/2022 1:38 AM78Kayaking9/22/2022 1:38 AM79bicycle trails9/21/2022 1:35 PM79bicycle trails9/21/2022 1:35 PM71State and from Win Kan to Presque Isle9/21/2022 1:36 AM76Reduce ATV traffic.9/22/2022 1:36 AM77Kayaking9/21/2022 1:35 PM78Kayaking9/21/2022 1:35 PM79bicycle trails9/21/2022 1:35 PM79bicycle trails9/21/2022 1:35 PM<	58	biking	9/24/2022 8:09 PM
61More bicycling paths9/24/2022 7:40 PM62Cross country skiing9/24/2022 7:31 PM63canoeing and paddling maps of good routes9/24/2022 7:08 PM64Skate park9/24/2022 1:49 PM65trails9/23/2022 5:59 PM66Hiking/snowshoe trails9/23/2022 9:36 AM67More community-sponsored outdoor music events9/23/2022 8:14 AM68Bird sanctuary9/23/2022 7:43 AM69Camping facilities for horses9/22/2022 4:22 PM70Quiet hiking trails9/22/2022 4:22 PM71Pickle ball9/22/2022 3:30 PM72Bike trail from Win Man to Presque Isle9/22/2022 2:59 PM73extending cross country ski trails9/22/2022 1:40 AM74hiking trails in eastern Vilas Cty9/22/2022 1:203 6 AM75Expand bike trails in eastern Vilas Cty9/22/2022 1:36 AM76Reduce ATV traffic.9/22/2022 1:36 AM77More walking/hiking trails9/22/2022 1:36 AM78Kayaking9/22/2022 1:36 AM79bicycle trails in eastern Vilas Cty9/22/2022 1:36 AM79bicycle trails in eastern Vilas Cty9/22/2022 1:36 AM78Kayaking9/21/2022 9:35 PM79bicycle trails9/21/2022 9:35 PM79bicycle trails9/21/2022 9:35 PM79bicycle trails for shids from shore9/21/2022 6:52 AM	59	increased bicycle trail connection across the county	9/24/2022 8:07 PM
62Cross country skiing9/24/2022 7:31 PM63canoeing and paddling maps of good routes9/24/2022 7:08 PM64Skate park9/24/2022 1:49 PM65trails9/23/2022 5:59 PM66Hiking/snowshoe trails9/23/2022 9:36 AM67More community-sponsored outdoor music events9/23/2022 8:14 AM68Bird sanctuary9/23/2022 7:43 AM69Camping facilities for horses9/22/2022 4:22 PM70Quiet hiking trails9/22/2022 4:22 PM71Pickle ball9/22/2022 2:59 PM72Bike trail from Win Man to Presque Isle9/22/2022 1:25 PM73extending cross country ski trails9/22/2022 1:25 PM74hiking trails9/22/2022 1:36 AM75Expand bike trails in eastern Vilas Cty9/22/2022 1:36 AM76Reduce ATV traffic.9/22/2022 7:58 AM77More walking/hiking trails9/22/2022 7:88 AM78Kayaking9/22/2022 7:88 AM79bicycle trails9/21/2022 9:35 PM79bicycle trails9/21/2022 9:35 PM79bicycle trails9/21/2022 9:35 PM70fishing opportunities for kids from shore9/21/2022 6:52 AM	60	hiking trails	9/24/2022 7:42 PM
63canoeing and paddling maps of good routes9/24/2022 7:08 PM64Skate park9/24/2022 1:49 PM65trails9/23/2022 5:59 PM66Hiking/snowshoe trails9/23/2022 9:36 AM67More community-sponsored outdoor music events9/23/2022 8:14 AM68Bird sanctuary9/23/2022 7:43 AM69Camping facilities for horses9/22/2022 4:22 PM70Quiet hiking trails9/22/2022 4:22 PM71Pickle ball9/22/2022 2:54 PM72Bike trail from Win Man to Presque Isle9/22/2022 1:259 PM73extending cross country ski trails9/22/2022 1:259 PM74hiking trails9/22/2022 1:259 PM75Expand bike trails in eastern Vilas Cty9/22/2022 1:259 PM76Reduce ATV traffic.9/22/2022 1:36 AM77More walking/hiking trails9/22/2022 7:58 AM78Kayaking9/22/2022 7:58 PM79bicycle trails9/21/2022 9:35 PM78Kayaking9/21/2022 9:35 PM79bicycle trails9/21/2022 6:52 AM	61	More bicycling paths	9/24/2022 7:40 PM
64         Skate park         9/24/2022 1:49 PM           65         trails         9/23/2022 5:59 PM           66         Hiking/snowshoe trails         9/23/2022 9:36 AM           67         More community-sponsored outdoor music events         9/23/2022 8:14 AM           68         Bird sanctuary         9/23/2022 7:43 AM           69         Camping facilities for horses         9/22/2022 1:202           70         Quiet hiking trails         9/22/2022 3:30 PM           71         Pickle ball         9/22/2022 2:54 PM           72         Bike trail from Win Man to Presque Isle         9/22/2022 1:2:59 PM           73         extending cross country ski trails         9/22/2022 1:2:59 PM           74         hiking trails         9/22/2022 1:2:59 PM           75         Expand bike trails in eastern Vilas Cty         9/22/2022 1:2:59 PM           76         Reduce ATV traffic.         9/22/2022 1:36 AM           77         More walking/hiking trails         9/22/2022 1:36 AM           78         Kayaking         9/22/2022 7:18 AM           79         bicycle trails         9/21/2022 9:35 PM           79         bicycle trails         9/21/2022 4:49 PM           79         bicycle trails from shore         9/21/2022 6:52 AM     <	62	Cross country skiing	9/24/2022 7:31 PM
65         trails         9/23/2022 5:59 PM           66         Hiking/snowshoe trails         9/23/2022 9:36 AM           67         More community-sponsored outdoor music events         9/23/2022 8:14 AM           68         Bird sanctuary         9/23/2022 7:43 AM           69         Camping facilities for horses         9/22/2022 4:22 PM           70         Quiet hiking trails         9/22/2022 3:30 PM           71         Pickle ball         9/22/2022 3:30 PM           72         Bike trail from Win Man to Presque Isle         9/22/2022 12:59 PM           73         extending cross country ski trails         9/22/2022 12:59 PM           74         hiking trails         9/22/2022 12:59 PM           75         Expand bike trails in eastern Vilas Cty         9/22/2022 10:36 AM           76         Reduce ATV traffic.         9/22/2022 10:36 AM           77         More walking/hiking trails         9/22/2022 10:36 AM           78         Kayaking         9/22/2022 10:36 AM           79         bicycle trails         9/22/2022 10:36 PM           79         bicycle trails         9/22/2022 10:36 AM           79         bicycle trails         9/22/2022 10:36 PM           79         bicycle trails         9/21/2022 9:35 PM <td>63</td> <td>canoeing and paddling maps of good routes</td> <td>9/24/2022 7:08 PM</td>	63	canoeing and paddling maps of good routes	9/24/2022 7:08 PM
66Hiking/snowshoe trails9/23/2022 9:36 AM67More community-sponsored outdoor music events9/23/2022 9:36 AM68Bird sanctuary9/23/2022 8:14 AM69Camping facilities for horses9/23/2022 7:43 AM69Camping facilities for horses9/22/2022 4:22 PM70Quiet hiking trails9/22/2022 3:30 PM71Pickle ball9/22/2022 2:54 PM72Bike trail from Win Man to Presque Isle9/22/2022 12:59 PM73extending cross country ski trails9/22/2022 10:36 AM74hiking trails9/22/2022 10:36 AM75Expand bike trails in eastern Vilas Cty9/22/2022 10:36 AM76Reduce ATV traffic.9/22/2022 7:58 AM77More walking/hiking trails9/22/2022 7:18 AM78Kayaking9/21/2022 4:49 PM79bicycle trails9/21/2022 4:49 PM80fishing opportunities for kids from shore9/21/2022 6:52 AM	64	Skate park	9/24/2022 1:49 PM
67More community-sponsored outdoor music events9/23/2022 8:14 AM68Bird sanctuary9/23/2022 7:43 AM69Camping facilities for horses9/22/2022 4:22 PM70Quiet hiking trails9/22/2022 3:30 PM71Pickle ball9/22/2022 2:54 PM72Bike trail from Win Man to Presque Isle9/22/2022 1:259 PM73extending cross country ski trails9/22/2022 1:259 PM74hiking trails9/22/2022 1:40 AM75Expand bike trails in eastern Vilas Cty9/22/2022 8:46 AM76Reduce ATV traffic.9/22/2022 7:58 AM77More walking/hiking trails9/22/2022 7:18 AM78Kayaking9/21/2022 9:35 PM79bicycle trails for kids from shore9/21/2022 6:52 AM	65	trails	9/23/2022 5:59 PM
68Bird sanctuary9/23/2022 7:43 AM69Camping facilities for horses9/22/2022 4:22 PM70Quiet hiking trails9/22/2022 3:30 PM71Pickle ball9/22/2022 2:54 PM72Bike trail from Win Man to Presque Isle9/22/2022 1:259 PM73extending cross country ski trails9/22/2022 11:40 AM74hiking trails9/22/2022 10:36 AM75Expand bike trails in eastern Vilas Cty9/22/2022 10:36 AM76Reduce ATV traffic.9/22/2022 7:58 AM77More walking/hiking trails9/22/2022 7:18 AM78Kayaking9/21/2022 9:35 PM79bicycle trails for kids from shore9/21/2022 6:52 AM	66	Hiking/snowshoe trails	9/23/2022 9:36 AM
69Camping facilities for horses9/22/2022 4:22 PM70Quiet hiking trails9/22/2022 3:30 PM71Pickle ball9/22/2022 2:54 PM72Bike trail from Win Man to Presque Isle9/22/2022 1:259 PM73extending cross country ski trails9/22/2022 11:40 AM74hiking trails9/22/2022 10:36 AM75Expand bike trails in eastern Vilas Cty9/22/2022 10:36 AM76Reduce ATV traffic.9/22/2022 7:58 AM77More walking/hiking trails9/22/2022 7:18 AM78Kayaking9/21/2022 9:35 PM79bicycle trails for kids from shore9/21/2022 4:49 PM80fishing opportunities for kids from shore9/21/2022 6:52 AM	67	More community-sponsored outdoor music events	9/23/2022 8:14 AM
70Quiet hiking trails9/22/2022 3:30 PM71Pickle ball9/22/2022 2:54 PM72Bike trail from Win Man to Presque Isle9/22/2022 12:59 PM73extending cross country ski trails9/22/2022 11:40 AM74hiking trails9/22/2022 10:36 AM75Expand bike trails in eastem Vilas Cty9/22/2022 8:46 AM76Reduce ATV traffic.9/22/2022 7:58 AM77More walking/hiking trails9/22/2022 7:18 AM78Kayaking9/21/2022 9:35 PM79bicycle trails9/21/2022 4:49 PM80fishing opportunities for kids from shore9/21/2022 6:52 AM	68	Bird sanctuary	9/23/2022 7:43 AM
71Pickle ball9/22/2022 2:54 PM72Bike trail from Win Man to Presque Isle9/22/2022 12:59 PM73extending cross country ski trails9/22/2022 11:40 AM74hiking trails9/22/2022 10:36 AM75Expand bike trails in eastern Vilas Cty9/22/2022 8:46 AM76Reduce ATV traffic.9/22/2022 7:58 AM77More walking/hiking trails9/22/2022 7:18 AM78Kayaking9/21/2022 9:35 PM79bicycle trails9/21/2022 4:49 PM80fishing opportunities for kids from shore9/21/2022 6:52 AM	69	Camping facilities for horses	9/22/2022 4:22 PM
72Bike trail from Win Man to Presque Isle9/22/2022 12:59 PM73extending cross country ski trails9/22/2022 11:40 AM74hiking trails9/22/2022 10:36 AM75Expand bike trails in eastern Vilas Cty9/22/2022 8:46 AM76Reduce ATV traffic.9/22/2022 7:58 AM77More walking/hiking trails9/22/2022 7:18 AM78Kayaking9/21/2022 9:35 PM79bicycle trails9/21/2022 4:49 PM80fishing opportunities for kids from shore9/21/2022 6:52 AM	70	Quiet hiking trails	9/22/2022 3:30 PM
73extending cross country ski trails9/22/2022 11:40 AM74hiking trails9/22/2022 10:36 AM75Expand bike trails in eastern Vilas Cty9/22/2022 8:46 AM76Reduce ATV traffic.9/22/2022 7:58 AM77More walking/hiking trails9/22/2022 7:18 AM78Kayaking9/21/2022 9:35 PM79bicycle trails9/21/2022 4:49 PM80fishing opportunities for kids from shore9/21/2022 6:52 AM	71	Pickle ball	9/22/2022 2:54 PM
74hiking trails9/22/2022 10:36 AM75Expand bike trails in eastern Vilas Cty9/22/2022 8:46 AM76Reduce ATV traffic.9/22/2022 7:58 AM77More walking/hiking trails9/22/2022 7:18 AM78Kayaking9/21/2022 9:35 PM79bicycle trails9/21/2022 4:49 PM80fishing opportunities for kids from shore9/21/2022 6:52 AM	72	Bike trail from Win Man to Presque Isle	9/22/2022 12:59 PM
75Expand bike trails in eastern Vilas Cty9/22/2022 8:46 AM76Reduce ATV traffic.9/22/2022 7:58 AM77More walking/hiking trails9/22/2022 7:18 AM78Kayaking9/21/2022 9:35 PM79bicycle trails9/21/2022 4:49 PM80fishing opportunities for kids from shore9/21/2022 6:52 AM	73	extending cross country ski trails	9/22/2022 11:40 AM
76Reduce ATV traffic.9/22/2022 7:58 AM77More walking/hiking trails9/22/2022 7:18 AM78Kayaking9/21/2022 9:35 PM79bicycle trails9/21/2022 4:49 PM80fishing opportunities for kids from shore9/21/2022 6:52 AM	74	hiking trails	9/22/2022 10:36 AM
77More walking/hiking trails9/22/2022 7:18 AM78Kayaking9/21/2022 9:35 PM79bicycle trails9/21/2022 4:49 PM80fishing opportunities for kids from shore9/21/2022 6:52 AM	75	Expand bike trails in eastern Vilas Cty	9/22/2022 8:46 AM
78Kayaking9/21/2022 9:35 PM79bicycle trails9/21/2022 4:49 PM80fishing opportunities for kids from shore9/21/2022 6:52 AM	76	Reduce ATV traffic.	9/22/2022 7:58 AM
79bicycle trails9/21/2022 4:49 PM80fishing opportunities for kids from shore9/21/2022 6:52 AM	77	More walking/hiking trails	9/22/2022 7:18 AM
80fishing opportunities for kids from shore9/21/2022 6:52 AM	78	Kayaking	9/21/2022 9:35 PM
	79	bicycle trails	9/21/2022 4:49 PM
81 Hiking 9/20/2022 10:16 PM	80	fishing opportunities for kids from shore	9/21/2022 6:52 AM
	81	Hiking	9/20/2022 10:16 PM

82	Restoration of the lakes in Pipke Park in Presque Isle	9/20/2022 8:13 PM
83	bicycle trails	9/20/2022 8:01 PM
84	Pickleball courts	9/20/2022 7:39 PM
85	Park on the lake	9/20/2022 6:59 PM
86	groomed cross country snow trails	9/20/2022 5:48 PM
87	more hiking options	9/20/2022 5:28 PM
88	"Chill Day": NO POWER BOATING one day a week!!!	9/20/2022 5:20 PM
89	Tennis	9/20/2022 3:14 PM
90	Safe canoing on our lakes	9/20/2022 2:49 PM
91	more hiking trails	9/20/2022 2:10 PM
92	More atv trails	9/20/2022 1:41 PM
93	Triathalons	9/20/2022 1:09 PM
94	Hiking Trails	9/20/2022 12:21 PM
95	Hike and Bike trails	9/20/2022 11:54 AM
96	utilization of snowmobile trails for mt bike trails (keep trimmed)	9/20/2022 11:23 AM
97	Off road motorcycle trail	9/20/2022 10:17 AM
98	Cross country ski trail expansion	9/20/2022 10:09 AM
99	More hiking trails	9/20/2022 10:01 AM
100	Hiking	9/20/2022 9:40 AM
101	Biking Trails	9/20/2022 9:20 AM
102	Youth hands on wildlife display	9/20/2022 8:40 AM
103	birdwatching and view points	9/20/2022 8:19 AM
104	walking and biking trails	9/20/2022 8:17 AM
105	More non motorized wilderness designations.	9/20/2022 7:54 AM
106	Snowmobile trails	9/20/2022 7:32 AM
107	Trail / mountain biking	9/20/2022 7:24 AM
108	More hiking trails	9/20/2022 6:40 AM
109	Cross Country Skiing	9/20/2022 6:22 AM
110	Dirt bike trail riding	9/20/2022 3:11 AM
111	Improved hunting and forest health	9/20/2022 2:40 AM
112	Expand cross country skiing trails.	9/20/2022 1:30 AM
113	Hiking trails	9/19/2022 10:24 PM
114	Biking	9/19/2022 9:41 PM
115	Bike trails	9/19/2022 9:16 PM
116	Hiking	9/19/2022 8:40 PM
117	Quiet	9/19/2022 8:39 PM
118	More cross country ski trails	9/19/2022 8:38 PM
119	Hiking trails	9/19/2022 8:38 PM

120	Keeping rivers like the Presque isle clear for canoeing and kayaking	9/19/2022 8:38 PM
121	Cross country skiing and snow shoeing trails	9/19/2022 8:34 PM
122	Atv/utv trails	9/19/2022 8:31 PM
123	wildlife watching	9/19/2022 8:30 PM
124	Additional off road bike trails	9/19/2022 4:31 PM
125	Improved public boat launches	9/19/2022 2:47 PM
126	Pickleball Courts	9/19/2022 2:27 PM
127	Additional bike trails	9/19/2022 1:51 PM
128	The elimination of ATV trails	9/19/2022 1:03 PM
129	Primitive camping	9/19/2022 12:53 PM
130	Mountain biking	9/19/2022 12:29 PM
131	no atv/utv usage on county roads	9/19/2022 11:37 AM
132	Enhancement of lake access points	9/19/2022 11:30 AM
133	Atv trails	9/19/2022 10:43 AM
134	Mountain biking	9/19/2022 10:30 AM
135	Xc skiing trails	9/19/2022 10:18 AM
136	More mountain bike trails in St. Germain	9/19/2022 9:40 AM
137	mountain biking	9/19/2022 8:20 AM
138	Atv trails	9/19/2022 6:59 AM
139	Bicycling	9/19/2022 2:30 AM
140	Children's fish camps or instruction days	9/18/2022 7:18 PM
141	connecting towns with bike/hike trails	9/18/2022 6:52 PM
142	Bike trail from St. Germain to Eagle River	9/18/2022 6:28 PM
143	ATV/UTV TRAIL INTO TOWN FROM 70 WEST.	9/18/2022 6:10 PM
144	Hunting	9/18/2022 6:05 PM
145	cross country skiing	9/18/2022 4:38 PM
146	Pickleball	9/18/2022 2:25 PM
147	Eliminate jet skis	9/18/2022 2:18 PM
148	Music	9/18/2022 1:37 PM
149	better playgrounds	9/18/2022 1:36 PM
150	Exercise facility	9/18/2022 11:20 AM
151	walking/bike paths	9/18/2022 11:14 AM
152	expand ATV/UTV/OHM opportunities	9/18/2022 10:49 AM
153	Snowmobiling	9/18/2022 10:30 AM
154	Shoveling Snow	9/18/2022 10:25 AM
155	Continue to expand bike trails	9/18/2022 9:11 AM
156	North Twin Lake's boat landing on Lakota Rd needs a total makeover	9/18/2022 8:14 AM
157	North Twin Lake total makeover of boat landing on Lakota Rd	9/18/2022 8:10 AM

158	Public basketball courts	9/18/2022 8:05 AM
159	Pickle ball courts	9/18/2022 7:38 AM
160	Hiking	9/18/2022 7:32 AM
161	Kayaking	9/18/2022 7:04 AM
162	Outdoor Gym	9/17/2022 11:04 PM
163	Ski hill	9/17/2022 10:54 PM
164	Basketball	9/17/2022 10:41 PM
165	Workout Equipment	9/17/2022 10:34 PM
166	More area historical tours	9/17/2022 10:24 PM
167	Mountain bike skills course	9/17/2022 10:08 PM
168	No motor boats after 8pm on the lakes chain	9/17/2022 9:44 PM
169	More canoe camping trails	9/17/2022 9:08 PM
170	Recreation outdoor ice rinks	9/17/2022 8:46 PM
171	Snowmobling	9/17/2022 8:44 PM
172	More paved bike/walking trails	9/17/2022 8:35 PM
173	Orienteering	9/17/2022 8:31 PM
174	Hiking	9/17/2022 8:26 PM
175	Snowmobile	9/17/2022 8:10 PM
176	Pickleball	9/17/2022 8:06 PM
177	Linking Eagle River to the bike trail in St. Germain (HOV)	9/17/2022 7:43 PM
178	More tennis courts	9/17/2022 7:38 PM
179	More cross country ski trails	9/17/2022 7:32 PM
180	Dog parks	9/17/2022 7:28 PM
181	high quality outdoor event/music venues	9/17/2022 6:58 PM
182	high quality outdoor event/music venues	9/17/2022 6:56 PM
183	Expansion of the bike trail system to Eagle River	9/17/2022 6:33 PM
184	Outdoor lighted basketball courts	9/17/2022 5:42 PM
185	Fishing	9/17/2022 5:37 PM
186	Grouse Habitat	9/17/2022 5:33 PM
187	Pickle ball	9/17/2022 5:25 PM
188	Hiking	9/17/2022 5:04 PM
189	ATV/UTV TRAILS	9/17/2022 4:47 PM
190	Opening all roads to ATV/UTV traffic	9/17/2022 4:45 PM
191	Upkeep of boAt launches and piers	9/17/2022 4:44 PM
192	Indoor Pickleball	9/17/2022 8:25 AM
193	Garden Outdoor Railway Venues in Parks	9/17/2022 7:36 AM
194	access to undeveloped "wilderness" areas (not via motorized or developed infrascructure)	9/16/2022 9:18 PM
195	Expand bike trail	9/16/2022 8:22 PM

196	Expanded XC ski trails	9/16/2022 6:11 PM
197	Canoe/kayak routes	9/16/2022 6:05 PM
198	Walking trails	9/16/2022 5:23 PM
199	Would be nice to see a collaborative project with LdF for a trail with Indian History.	9/16/2022 4:30 PM
200	Pickle ball	9/16/2022 4:03 PM
201	Biking trails	9/16/2022 3:40 PM
202	Improved lake/stream access, public fishing piers	9/16/2022 2:32 PM
203	cross-country ski routes	9/16/2022 12:48 PM
204	Well paved roads for road biking	9/16/2022 12:31 PM
205	More bike paths or walking paths	9/16/2022 12:05 PM
206	More natural areas for birding & observing wildlife	9/16/2022 11:25 AM
207	Picnic areas maintained or improved	9/16/2022 11:25 AM
208	Hiking	9/16/2022 10:43 AM
209	Snowshoe Trails	9/16/2022 10:14 AM
210	Dog park	9/16/2022 8:38 AM
211	Mow two-track trails for walking and biking	9/16/2022 7:55 AM
212	Fishing tournament	9/15/2022 9:23 PM
213	Equine Campgrounds	9/15/2022 9:22 PM
214	More UTV trails in the woods	9/15/2022 7:59 PM
215	Hiking trails around trout lake campground	9/15/2022 12:25 PM
216	dog parks	9/15/2022 11:11 AM
217	Cross Country Skiing	9/15/2022 10:54 AM
218	More kyaking and canoeing on the lakes, snowshoeing, cross country skiing, biking etc	9/15/2022 8:59 AM
219	Adult Volleyball Leagues	9/14/2022 3:59 PM
220	groomed cross country ski trails	9/14/2022 3:25 PM
221	Snowmobile	9/14/2022 10:56 AM
222	Hard surface bike trails	9/13/2022 9:19 PM
223	Bike trial from st. Germain to eagle river	9/13/2022 10:21 AM
224	Snowshoe/ski trails	9/13/2022 10:02 AM
225	Hiking	9/13/2022 9:51 AM
226	Hiking	9/12/2022 3:10 PM
227	Swimming pool (indoor)	9/12/2022 1:28 PM
228	Linking Eagle River to the bike trail in St. Germain	9/12/2022 8:28 AM
229	Cabin Rental	9/12/2022 7:25 AM
230	Boating	9/11/2022 8:12 PM
231	More snowmobile trails off town roads	9/11/2022 7:09 PM
232	Campground improvements to support ohm	9/11/2022 6:39 PM
233	More dogs allowed on hiking paths as long as they are on leash.	9/11/2022 4:51 PM

234	Hiking trails	9/11/2022 1:36 PM
235	Help with planning more Bike trails	9/11/2022 12:36 PM
236	Winter fat biking	9/11/2022 12:02 PM
237	Dog park	9/11/2022 8:56 AM
238	Dog park	9/11/2022 8:43 AM
239	Wildlife viewing	9/10/2022 9:26 PM
240	Hiking trail for seniors with exercise stations	9/10/2022 9:08 PM
241	Walking / Hiking	9/10/2022 8:09 PM
242	More day use parks	9/10/2022 11:31 AM
243	More hiking trails	9/10/2022 10:53 AM
244	Camping	9/10/2022 9:57 AM
245	Nature appreciation	9/10/2022 8:44 AM
246	add outhouses to boat landing areas	9/10/2022 8:20 AM
247	Disc golf courses	9/10/2022 8:19 AM
248	Dog parks	9/9/2022 11:18 PM
249	community /group experiences	9/9/2022 9:48 PM
250	Alternative route to Ski hill trail for horses.	9/9/2022 8:20 AM
251	Better established canoe routes	9/9/2022 8:18 AM
252	More seeded hunting trails for goruse and turkey habitat	9/8/2022 8:00 PM
253	Groomed fat bike trails	9/8/2022 12:21 PM
254	Camp ground	9/7/2022 9:10 PM
255	Trails that allow dogs	9/7/2022 7:54 PM
256	Canine sports	9/7/2022 7:44 PM
257	ski trails	9/7/2022 7:37 PM
258	Extension of UTV trails from Chain o Lakes road into town	9/7/2022 5:37 PM
259	Nature viewing	9/7/2022 4:20 PM
260	Kayaking	9/7/2022 10:39 AM
261	Camping with horses	9/7/2022 10:33 AM
262	RV Camping	9/7/2022 10:32 AM
263	Suggested Waterfall tours	9/7/2022 10:22 AM
264	4x4 Jeep trails	9/7/2022 10:18 AM
265	walking trails	9/7/2022 5:42 AM
266	Less 4 wheelers on the toads	9/6/2022 10:19 PM
267	Improve expand bike trails	9/6/2022 9:46 PM
268	Kayaking	9/6/2022 9:23 PM
269	Mushroom hunting	9/6/2022 9:16 PM
270	Disc golf	9/6/2022 8:49 PM
271	Painting /arts crafts kid friendly	9/6/2022 8:26 PM

272	paddling opportunities in non- motorized lakes	9/6/2022 7:17 PM
273	Camping (more Campgrounds )	9/6/2022 7:05 PM
274	Land management	9/6/2022 6:41 PM
275	Enhancing Firing ranges for more competitive shooting/sporting opportunities	9/6/2022 6:32 PM
276	More senior activities	9/6/2022 6:11 PM
277	Restaurants that aren't always packed or closed	9/6/2022 5:46 PM
278	Improved boat ramps with piers	9/6/2022 4:21 PM
279	Pickle ball courts	9/6/2022 3:53 PM
280	Mountain biking	9/6/2022 3:30 PM
281	Playgrounds for older kids	9/6/2022 2:53 PM
282	Food truck parks	9/6/2022 2:52 PM
283	Dog Parks	9/6/2022 2:16 PM
284	Shooting range's	9/6/2022 1:50 PM
285	Dirt biking	9/6/2022 1:39 PM
286	Some sort of interactive web guided auto or walking tour	9/6/2022 1:30 PM
287	Golf practice area (putting green/sand bunkers)	9/6/2022 1:24 PM
288	Skating	9/6/2022 12:42 PM
289	Stock musky	9/6/2022 12:05 PM
290	More festivals	9/6/2022 7:53 AM
291	Continue to improve Atv trails	9/6/2022 7:48 AM
292	Expanded snowmobile trails	9/6/2022 7:48 AM
293	Bike paths	9/6/2022 7:29 AM
294	snowmobile trails	9/6/2022 7:12 AM
295	ATV trails	9/6/2022 6:48 AM
296	Better Trail Route Signage	9/6/2022 6:04 AM
297	Snowshoeing	9/5/2022 7:37 PM
298	Snowmobiling	9/5/2022 7:21 PM
299	Events	9/5/2022 9:48 AM
300	Difficult to find bike trail on S off of K, better signage.	9/5/2022 8:08 AM
301	snowmobile	9/4/2022 10:34 AM
302	Buy more waterfront property	9/4/2022 1:09 AM
303	Torch Lake proves there's a market for more campsites.	9/3/2022 6:31 PM
304	Bike trails in eagle river	9/3/2022 4:27 PM
305	Kayaking	9/3/2022 10:56 AM
306	Cross country skiing	9/3/2022 6:19 AM
307	Improve grass in Campground so it's not muddy when it rains	9/2/2022 4:47 PM
308	Shared use for hiking / horse and OHM a few weeks a year	9/2/2022 4:42 PM
309	Would also love to see some more OHM Single-Track trails	9/2/2022 4:41 PM

310	Added snowmobile trails	9/2/2022 4:29 PM
311	expand bike trails	9/2/2022 4:02 PM
312	Forest County has a town tagged as the dual sport capital of the world	9/2/2022 3:54 PM
313	RV camping	9/2/2022 3:44 PM
314	Hiking trails	9/2/2022 1:27 PM
315	Zip lining	9/2/2022 1:23 PM
316	Additional ATV/UTV trails	9/2/2022 12:42 PM
317	More campground	9/2/2022 12:18 PM
318	Public Hunting	9/2/2022 11:53 AM
319	An community outdoor ice skating rink (the ERRA no longer has any open skate)	9/2/2022 11:16 AM
320	Community Skiing/Snowshoe events	9/2/2022 9:01 AM
321	More paved bike trails	9/2/2022 8:11 AM
322	Winter fat bike trails	9/1/2022 7:12 AM
#	3.	DATE
1	No trail bikes EVER on trails meant for noisy-enough ATVs	10/3/2022 9:55 AM
2	Camping	10/3/2022 7:03 AM
3	None	10/1/2022 11:02 PM
4	New/maintain pickleball courts	10/1/2022 12:01 PM
5	Quiet sports	10/1/2022 8:11 AM
6	Hiking	9/30/2022 2:36 PM
7	More bike routes	9/30/2022 1:31 PM
8	Community clean up of trash in county and local roads	9/30/2022 10:56 AM
9	Sledding hill ice rink warming house and not a baby hill or tiny rink	9/30/2022 8:02 AM
10	Kayaking	9/30/2022 6:03 AM
11	Well marked hiking trails with facilities	9/29/2022 7:50 PM
12	Improvement to snowshoeing trails.	9/29/2022 2:04 PM
13	Sandy beach development	9/29/2022 1:50 PM
14	Hiking	9/28/2022 10:33 PM
15	More ATV Trails	9/28/2022 9:22 PM
16	xc skiing	9/28/2022 9:19 PM
17	More groomed cross country ski trails	9/28/2022 8:24 PM
18	more connected bike trails between towns	9/28/2022 12:35 PM
19	More playgrounds for toddlers	9/27/2022 3:44 PM
20	Any silent sport	9/27/2022 2:29 PM
21	Primitive Camping	9/27/2022 11:53 AM
22	Hiking	9/26/2022 8:39 PM
23	10k and other short races	9/26/2022 8:27 PM
24	Boating	9/26/2022 6:41 PM

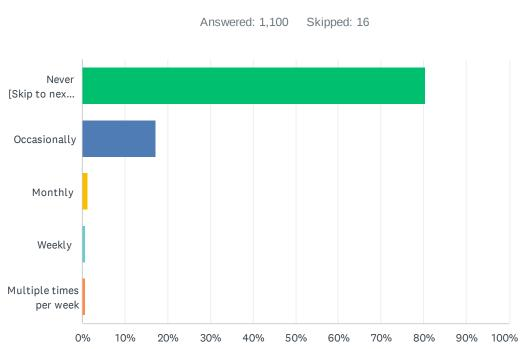
25	X country ski trails	9/26/2022 5:12 PM
26	Skiing	9/25/2022 10:00 PM
27	Public wheelchair accessible fishing pier's	9/25/2022 7:54 PM
28	Boating	9/25/2022 5:55 PM
29	Hiking	9/25/2022 4:53 PM
30	skate park	9/25/2022 1:23 PM
31	swimming	9/25/2022 9:19 AM
32	More snow shoeing trails	9/25/2022 8:18 AM
33	Pickleball	9/25/2022 7:22 AM
34	Nordic skating	9/25/2022 12:35 AM
35	Camping	9/24/2022 8:29 PM
36	hiking	9/24/2022 8:09 PM
37	x country ski trails	9/24/2022 7:42 PM
38	More portage trails between lakes	9/24/2022 7:40 PM
39	Kayaking	9/24/2022 7:31 PM
40	Hiking trails	9/24/2022 7:08 PM
41	Pickle ball courts and disc golf courses	9/23/2022 9:36 AM
42	Fix Pipke Park	9/23/2022 8:14 AM
43	Water access picnic areas	9/23/2022 7:43 AM
44	Quiet sports	9/22/2022 12:59 PM
45	additional pickleball courts	9/22/2022 11:40 AM
46	community gardens	9/22/2022 10:36 AM
47	Gravel County Forest Roads.	9/22/2022 7:58 AM
48	More cross country/snowshoeing trails	9/22/2022 7:18 AM
49	Nature appreciation	9/21/2022 9:35 PM
50	hiking trails	9/21/2022 4:49 PM
51	improve boat launches	9/21/2022 6:52 AM
52	County sponsorship of catch-and-release fishing tournaments.	9/20/2022 8:13 PM
53	snow shoe trails	9/20/2022 8:01 PM
54	Hiking trails in AM Legion State Forest	9/20/2022 7:39 PM
55	Hiking trails	9/20/2022 6:59 PM
56	more camping options	9/20/2022 5:28 PM
57	Zip Lining	9/20/2022 5:20 PM
58	We already have enough motorized sports, including ATVs and jet skies	9/20/2022 2:49 PM
59	more nature viewing	9/20/2022 2:10 PM
60	Bicycle Trails	9/20/2022 12:21 PM
61	More activities geared toward the older people	9/20/2022 11:54 AM
62	Downhill skiing	9/20/2022 10:17 AM

63	Continued commitment to silent sports	9/20/2022 10:09 AM
64	Hiking Trails	9/20/2022 9:20 AM
65	How to protect our environment. Use of for ever chemicals	9/20/2022 8:40 AM
66	bird and view points	9/20/2022 8:17 AM
67	XC ski	9/20/2022 7:24 AM
68	More xcountry skiing tesils	9/20/2022 6:40 AM
69	Hiking	9/20/2022 6:22 AM
70	Extend safe biking	9/20/2022 2:40 AM
71	Pickleball	9/19/2022 10:24 PM
72	Kayaking	9/19/2022 9:41 PM
73	Canoe/Kayaking	9/19/2022 9:16 PM
74	Events	9/19/2022 8:40 PM
75	Nature	9/19/2022 8:39 PM
76	Pickleball	9/19/2022 8:38 PM
77	Educational activities	9/19/2022 8:34 PM
78	hiking	9/19/2022 8:30 PM
79	Biking	9/19/2022 12:53 PM
80	Biking	9/19/2022 12:29 PM
81	Winter fat biking	9/19/2022 10:30 AM
82	More cross country skiing trails in St. Germain	9/19/2022 9:40 AM
83	Hiking trails	9/19/2022 6:59 AM
84	Tennis	9/19/2022 2:30 AM
85	Nature Center Building	9/18/2022 6:28 PM
86	bicycling	9/18/2022 4:38 PM
87	Lighted cross country ski trail	9/18/2022 2:25 PM
88	Eliminate wake boats	9/18/2022 2:18 PM
89	more mountain bike trails	9/18/2022 1:36 PM
90	ATV	9/18/2022 10:30 AM
91	Pruning tree	9/18/2022 10:25 AM
92	Stuff to keep teenagers out of trouble	9/18/2022 8:05 AM
93	Biking	9/18/2022 7:32 AM
94	Indoor Salt Water Pool and Sauna	9/17/2022 10:34 PM
95	Beaches	9/17/2022 8:46 PM
96	Biking	9/17/2022 8:44 PM
97	ATv	9/17/2022 8:10 PM
98	Pickleball	9/17/2022 8:06 PM
99	Parks	9/17/2022 7:28 PM
100	swimming beaches	9/17/2022 6:56 PM

101	Better maintenance of canoe/kayak routes	9/17/2022 6:33 PM
102	Pickell ball	9/17/2022 5:42 PM
103	Hiking	9/17/2022 5:37 PM
104	Walleye stocking	9/17/2022 5:33 PM
105	Bird Watching	9/17/2022 5:04 PM
106	primitive camping	9/16/2022 9:18 PM
107	Dog parks in western Vilas	9/16/2022 8:22 PM
108	Expanded hiking trails	9/16/2022 6:11 PM
109	Birding hotspot guide	9/16/2022 6:05 PM
110	Gravel bike tour	9/16/2022 4:03 PM
111	wildlife habitat aspen management for hunting	9/16/2022 3:40 PM
112	Walking trails in the county forest	9/16/2022 2:32 PM
113	community gardens	9/16/2022 12:48 PM
114	More canoeing/kayaking trails with marked portages	9/16/2022 11:25 AM
115	Cross country skiing	9/16/2022 10:43 AM
116	Dog friendly hiking trails	9/16/2022 10:14 AM
117	Chili fest in fall or winter	9/15/2022 9:23 PM
118	More city parks	9/15/2022 12:25 PM
119	skijoring trails	9/15/2022 11:11 AM
120	Bike paths	9/15/2022 10:54 AM
121	Sports such as snowshoeing, skiing, biking kyaking which reduce the carbon footprint and promote the serenity that the Northwoods use to be known for	9/15/2022 8:59 AM
122	Adult Softball Leagues	9/14/2022 3:59 PM
123	Fishing	9/14/2022 10:56 AM
124	Mountain bike trails	9/13/2022 9:19 PM
125	More bike trails	9/13/2022 10:21 AM
126	Hiking trails	9/13/2022 10:02 AM
127	canoe camping or wilderness camping	9/13/2022 9:51 AM
128	snowshoeing	9/12/2022 3:10 PM
129	Pontoon boating	9/12/2022 7:25 AM
130	Events	9/11/2022 8:12 PM
131	More outdoor use of Riverview Park like concerts and movies.	9/11/2022 4:51 PM
132	Biking trails	9/11/2022 1:36 PM
133	Atv/motorcycle trails	9/11/2022 8:56 AM
134	ATV/motorcycle trails	9/11/2022 8:43 AM
135	Splash pad park	9/10/2022 9:08 PM
136	More public beaches	9/10/2022 11:31 AM
137	Organize Hunts	9/10/2022 10:53 AM
138	Noise elimination (We can noise in a city. Noise isn't what we are here for)	9/10/2022 8:44 AM

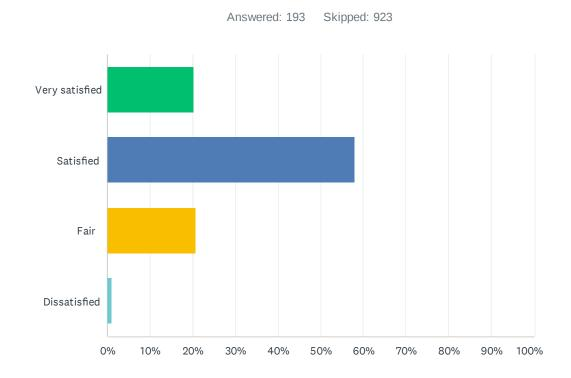
140         Single file trail         9492022 8.20 AM           141         Shuttle services for biking         9492002 8.18 AM           142         Moving snownobile trails off roads         9492002 12.21 PM           143         Kayaking         9472002 21.21 PM           144         Hiking         9472002 21.01 PM           145         fishing spots that you dont need a toat for         9472022 7.37 PM           146         Enhanced water patrols for no wake zones         9472022 2.53 PM           147         paddling         9472022 2.018 AM           148         Hores Camping         9472022 2.013 AM           149         Off Road Motorcycle trails         9472022 0.13 AM           150         SUPaddling         9472022 0.21 SM           151         Photography clubs         9472022 0.21 SM           152         Dog finendly beaches         9472022 0.22 SM           153         Norwabile trails. Less ATV trails.         9472022 0.23 CM           154         Snowmabile trails. Less ATV trails.         9472022 0.23 CM           155         Invasive species management         9472022 0.24 CM           156         Biking trails         9472022 0.23 CM           157         Intalineta trainis         9472022 1.34 PM      <	139	County wide ATV/UTV access	9/9/2022 9:48 PM
141Shuttle services for biking99/2022 8:18 AM142Moving snowmobile traits off roads98/2022 12:21 PM143Kayaking97/2022 9:10 PM144Hiking97/2022 9:10 PM145fishing spots thay ou dont need a boat for97/2022 7:44 PM146Enhanced water patrols for no wake zones97/2022 1:32 PM147padding97/2022 1:32 AM148Horse Camping97/2022 1:32 AM149Off Road Motorcycle trails97/2022 1:03 AM149Off Road Motorcycle trails96/2022 9:32 PM151Photography clubs96/2022 9:32 PM152Dog friendly beaches96/2022 9:32 PM153Waterski show on aegle river chain96/2022 9:32 PM154Snowmobile traits, tess ATV traits.96/2022 9:32 PM155trailaway species management96/2022 9:36 PM156Biking traits96/2022 9:36 PM157trailaway species management96/2022 9:30 PM158Biking traits96/2022 9:30 PM159CartiAnt fair96/2022 1:30 PM158Biking faving and restroom facilities96/2022 1:30 PM159CartiAnt fair96/2022 1:30 PM161Biking (paved traits)96/2022 1:30 PM162Continue develoging more bike traits96/2022 1:32 PM163Hortschack ride96/2022 1:32 PM164Kill wolves96/2022 1:32 PM165Dixdor concerts96/2022 1:32 PM166Children learning programs - ecolog	140		9/9/2022 8:20 AM
143Kayaking97/2022 9:10 PM144Hiking97/2022 7:27 PM145fishing spors that you dont need a boat for97/2022 7:37 PM146Enhanced water patrols for no wake zones97/2022 1:32 PM147paddling97/2022 1:02 AM148Horse Camping97/2022 1:03 AM149Off Road Motorycle trails97/2022 1:03 AM150SUPaddling97/2022 1:03 AM151Photography clubs96/2022 9:16 PM152Dog friendly beaches96/2022 9:23 PM153Waterski show on eagle river chain96/2022 9:26 PM154Snownobile trails, less ATV trails.96/2022 8:26 PM155Itrasive species management96/2022 8:21 PM156Biking trails96/2022 8:30 PM157trailhead parking and restroom facilities96/2022 1:32 PM158Hordstrafts bike trails96/2022 1:32 PM159Cratit/Art fair96/2022 1:32 PM150Biking trails96/2022 1:32 PM151Biking (paved trails)96/2022 1:32 PM152Continue developing more bike trails96/2022 1:32 PM153Biking (paved trails)96/2022 1:32 PM154Snownobile trails96/2022 1:32 PM155Biking (paved trails)96/2022 1:32 PM156Biking (paved trails)96/2022 1:32 PM157Grath/Art fair96/2022 1:32 PM158Biking (paved trails)96/2022 1:32 PM159Biking (paved trails)96/2022 1:32 PM<	141		9/9/2022 8:18 AM
Hking         9772022 7:42 PM           145         fishing spots that you dont need a boat for         9772022 7:37 PM           146         Enhanced water patrols for no wake zones         9772022 5:37 PM           147         paddling         9772022 4:20 PM           148         Horse Camping         9772022 10:32 AM           148         Off Road Motorcycle traits         9772022 10:32 AM           149         Off Road Motorcycle traits         9772022 10:32 AM           150         SUPaddling         9772022 10:32 AM           151         Photography clubs         9772022 10:32 AM           152         Dog frendly beaches         9772022 10:32 AM           153         Waterski show on eagle nore chain         9672022 9:32 PM           154         Snowmobile traits, less ATV traits.         9672022 8:32 PM           155         Invasive species management         9672022 6:42 PM           156         Biking traits         9672022 2:30 PM           157         traithead parking and restroom facilities         9672022 3:30 PM           158         Hard surface bike traits         9672022 1:32 PM           159         Catl/Art fair         9672022 1:33 PM           160         Mountain bike traits         9672022 1:33 PM	142	Moving snowmobile trails off roads	9/8/2022 12:21 PM
145fishing spots that you dont need a boat for9/7/2022 7:37 PM146Enhanced water patrols for no wake zones9/7/2022 5:37 PM147padding9/7/2022 4:20 PM148Horse Camping9/7/2022 1:0:32 AM149Off Road Motorcycle trails9/7/2022 1:0:32 AM150SUPadding9/7/2022 1:0:32 AM151Photography clubs9/6/2022 9:23 PM152Dog friendly beaches9/6/2022 9:23 PM153Waterski show on eagle river chain9/6/2022 8:26 PM154Snownobile trails, less ATV trails.9/6/2022 8:26 PM155Invasive species management9/6/2022 4:21 PM156Biking rails9/6/2022 4:21 PM157trailhead parking and restroom facilities9/6/2022 4:21 PM158Hard surface bike trails9/6/2022 2:30 PM159Craft/Art far9/6/2022 1:39 PM161Biking (paved trails)9/6/2022 1:39 PM162Continue developing more bike trails9/6/2022 1:39 PM163Horsekar ride9/6/2022 1:39 PM164Kili wolves9/6/2022 1:30 PM165Otdofor concerts9/6/2022 1:30 PM166Otdofor concerts9/6/2022 1:30 PM167Events9/6/2022 1:30 PM168Snownobile trails9/6/2022 1:30 PM169Glad you are pushing camping dates later in the fall. Especially when colors are still around.9/6/2022 1:32 PM164Kili wolves9/6/2022 1:32 AM165Otdofor concerts9/6/2022 1	143	Kayaking	9/7/2022 9:10 PM
146Enhanced water patrols for no wake zones9/7/2022 5:37 PM147paddiling9/7/2022 4:20 PM148Horse Camping9/7/2022 10:32 AM149Off Road Motorcycle trails9/7/2022 10:18 AM150SUPaddiling9/6/2022 9:13 PM151Pholography clubs9/6/2022 9:16 PM152Dog friendly beaches9/6/2022 9:26 PM153Waterski show on eagle river chain9/6/2022 8:26 PM154Snowmobile trails, less ATV trails.9/6/2022 7:05 PM155Invasive species management9/6/2022 4:30 PM156Biking trails9/6/2022 3:30 PM157trailhead parking and restroom facilities9/6/2022 4:30 PM158Graft/Art fair9/6/2022 4:30 PM159Craft/Art fair9/6/2022 1:30 PM161Biking (paved trails)9/6/2022 1:24 PM162Continue developing more bike trails9/6/2022 1:30 PM163Horseback ride9/6/2022 1:32 PM164Kill wolves9/6/2022 1:32 PM165Outdoor concorts9/6/2022 1:32 PM166Children learning programs - ecological focus9/6/2022 1:32 PM167Events9/6/2022 1:32 PM168Snowmobile trails9/6/2022 1:32 PM169Glad you are pushing camping dates later in the fall. Especially when colors are still around.9/6/2022 1:32 AM169Glad you are pushing camping dates later in the fall. Especially when colors are still around.9/6/2022 1:03 AM170Glead you are pushing campin	144	Hiking	9/7/2022 7:44 PM
147         paddling         9/7/2022 4:20 PM           148         Horse Camping         9/7/2022 10:32 AM           149         Off Road Motorcycle trails         9/7/2022 10:18 AM           150         SUPaddling         9/6/2022 9:23 PM           151         Photography clubs         9/6/2022 9:16 PM           152         Dog findly beaches         9/6/2022 8:26 PM           153         Waterski show on eagle river chain         9/6/2022 8:26 PM           154         Snowmobile trails, less ATV trails.         9/6/2022 6:46 PM           155         Invasive species management         9/6/2022 6:46 PM           156         Biking trails         9/6/2022 6:46 PM           157         trailhead parking and restroom facilities         9/6/2022 1:26 PM           158         Hard surface bike trails         9/6/2022 1:20 PM           159         Craft/Ar fair         9/6/2022 1:20 PM           161         Biking quaved trails)         9/6/2022 1:20 PM           162         Mountain bike trails         9/6/2022 1:24 PM           163         Horseback ride         9/6/2022 1:24 PM           164         Kill wolves         9/6/2022 1:24 PM           165         Outdoor concerts         9/6/2022 1:24 PM           166<	145	fishing spots that you dont need a boat for	9/7/2022 7:37 PM
Hase Camping         9/7/2022 10:32 AM           144         Horse Camping         9/7/2022 10:18 AM           150         SUPadding         9/6/2022 9:23 PM           151         Photography clubs         9/6/2022 9:16 PM           152         Dog friendly beaches         9/6/2022 8:49 PM           153         Waterski show on eagle river chain         9/6/2022 8:26 PM           154         Showmobile trails, less ATV trails.         9/6/2022 7:05 PM           155         Irvasive species management         9/6/2022 6:41 PM           156         Biking trails         9/6/2022 6:41 PM           157         trailhead parking and restroom facilities         9/6/2022 6:41 PM           158         Bard surface bike trails         9/6/2022 6:41 PM           159         Craft/Art fair         9/6/2022 1:24 PM           158         Graft/Art fair         9/6/2022 1:26 PM           160         Mountain bike trails         9/6/2022 1:26 PM           161         Biking (paved trails)         9/6/2022 1:29 PM           162         Continue developing more bike trails         9/6/2022 1:29 PM           163         Horseback ride         9/6/2022 1:24 PM           164         Kill wolves         9/6/2022 1:205 PM           165	146	Enhanced water patrols for no wake zones	9/7/2022 5:37 PM
149         Off Road Motorcycle trails         97/2022 10:18 AM           150         SUPaddling         9/6/2022 9:23 PM           151         Photography clubs         9/6/2022 9:23 PM           152         Dog friendly beaches         9/6/2022 8:26 PM           153         Waterski show on eagle river chain         9/6/2022 8:26 PM           154         Snowmobile trails, less ATV trails.         9/6/2022 7:05 PM           155         Invasive species management         9/6/2022 6:26 PM           156         Biking trails         9/6/2022 7:05 PM           157         trailhead parking and restroom facilities         9/6/2022 1:05 PM           158         Hard surface bike trails         9/6/2022 1:30 PM           159         Craft/Art fair         9/6/2022 1:30 PM           161         Biking (paved trails)         9/6/2022 1:30 PM           162         Continue developing more bike trails         9/6/2022 1:30 PM           163         Horseback ride         9/6/2022 1:24 PM           164         Kill wolves         9/6/2022 1:24 PM           165         Outdoor concerts         9/6/2022 1:24 PM           164         Kill wolves         9/6/2022 1:24 PM           165         Outdoor concerts         9/6/2022 1:24 PM	147	paddling	9/7/2022 4:20 PM
150SUP adding9/6/202 9:33 PM151Photography clubs9/6/202 9:16 PM152Dog friendly beaches9/6/202 8:49 PM153Waterski show on eagle river chain9/6/202 8:26 PM154Snownobile trails, less ATV trails.9/6/202 7:05 PM155Invasive species management9/6/202 8:41 PM156Biking trails9/6/202 8:42 PM157trailhead parking and restroom facilities9/6/202 8:30 PM158Hard surface bike trails9/6/202 8:30 PM159Craft/Art fair9/6/202 8:30 PM160Mountain bike trails9/6/202 8:30 PM161Biking (paved trails)9/6/202 9:30 PM162Continue developing more bike trails9/6/202 1:26 PM163Horseback ride9/6/202 1:23 PM164Kill wolves9/6/202 1:24 PM165Outdoor concerts9/6/202 1:24 PM166Children learning programs - ecological focus9/6/202 1:24 PM167Events9/6/202 7:37 PM168Snowmobile trails9/6/202 7:37 PM169Glad you are pushing camping dates later in the fall. Especially when colors are still around.9/6/202 9:48 AM170gun ranges9/4/202 10:34 AM171Keep up the bike trails9/4/202 10:34 AM172Hiking9/3/202 10:35 AM173Rv camping9/3/202 10:35 AM174Signage at the entrance needs to be bigger9/3/202 10:35 AM175All ATV trails should allow DHM or street legal bikes at	148	Horse Camping	9/7/2022 10:32 AM
151         Photography clubs         9/6/2022 9:16 PM           152         Dog friendly beaches         9/6/2022 8:49 PM           153         Waterski show on eagle river chain         9/6/2022 8:26 PM           154         Snowmobile trails, less ATV trails.         9/6/2022 7:05 PM           155         Invasive species management         9/6/2022 6:41 PM           156         Biking trails         9/6/2022 4:21 PM           157         trailhead parking and restroom facilities         9/6/2022 3:30 PM           158         Hard surface bike trails         9/6/2022 1:32 PM           159         Cratl/Art fair         9/6/2022 1:32 PM           160         Mountain bike trails         9/6/2022 1:32 PM           161         Biking (naved trails)         9/6/2022 1:32 PM           162         Continue developing more bike trails         9/6/2022 1:32 PM           163         Horseback ride         9/6/2022 1:32 PM           164         Biking (naved trails)         9/6/2022 1:32 PM           165         Outdoor concerts         9/6/2022 1:32 PM           166         Continue developing more bike trails         9/6/2022 1:32 PM           167         Kill wolves         9/6/2022 1:32 PM           168         Sinownobile trails         9/	149	Off Road Motorcycle trails	9/7/2022 10:18 AM
152         Dog friendly beaches         9/6/2022 8:49 PM           153         Waterski show on eagle river chain         9/6/2022 8:26 PM           154         Snowmobile trails, less ATV trails.         9/6/2022 7:05 PM           155         Invasive species management         9/6/2022 6:41 PM           156         Biking trails         9/6/2022 6:42 PM           157         trailhead parking and restroom facilities         9/6/2022 3:30 PM           158         Hard surface bike trails         9/6/2022 1:53 PM           159         Craft/Art fair         9/6/2022 1:6 PM           161         Biking (paved trails)         9/6/2022 1:3 PM           162         Continue developing more bike trails         9/6/2022 1:24 PM           163         Horseback ride         9/6/2022 1:24 PM           164         Kill wolves         9/6/2022 1:24 PM           165         Outdoor concerts         9/6/2022 1:25 PM           166         Children learning programs - ecological focus         9/6/2022 1:24 PM           167         Events         9/6/2022 1:05 PM           168         Snowmobile trails         9/6/2022 1:05 PM           169         Glad you are pushing camping dates later in the fall. Especially when colors are still around.         9/5/2022 8:08 AM	150	SUPaddling	9/6/2022 9:23 PM
153         Waterski show on eagle river chain         9/6/2022 8:26 PM           154         Snowmobile trails, less ATV trails.         9/6/2022 7:05 PM           155         Invasive species management         9/6/2022 6:41 PM           156         Biking trails         9/6/2022 5:46 PM           157         trailhead parking and restroom facilities         9/6/2022 5:34 PM           158         Hard surface bike trails         9/6/2022 3:30 PM           159         Craft/Art fair         9/6/2022 1:32 PM           160         Mountain bike trails         9/6/2022 1:32 PM           161         Biking (paved trails)         9/6/2022 1:32 PM           162         Continue developing more bike trails         9/6/2022 1:32 PM           163         Horseback ride         9/6/2022 1:24 PM           164         Kill wolves         9/6/2022 1:24 PM           165         Outdoor concerts         9/6/2022 1:25 PM           166         Children learning programs - ecological focus         9/6/2022 1:24 PM           167         Events         9/6/2022 1:37 PM           168         Snowmobile trails         9/6/2022 7:37 PM           168         Snowmobile trails         9/6/2022 1:02 AM           169         Glad you are pushing camping dates later in the	151	Photography clubs	9/6/2022 9:16 PM
154Snowmobile trails, less ATV trails.9/6/2022 7:05 PM155Invasive species management9/6/2022 6:41 PM156Biking trails9/6/2022 5:46 PM157trailhead parking and restroom facilities9/6/2022 4:21 PM158Hard surface bike trails9/6/2022 3:30 PM159Craft/Art fair9/6/2022 3:30 PM160Mountain bike trails9/6/2022 2:33 PM161Biking (paved trails)9/6/2022 1:32 PM162Contuce developing more bike trails9/6/2022 1:32 PM163Horseback ride9/6/2022 1:32 PM164Kill wolves9/6/2022 1:32 PM165Outdoor concerts9/6/2022 1:32 PM166Kill wolves9/6/2022 1:32 PM167Events9/6/2022 1:32 PM168Snowmobile trails9/6/2022 1:32 PM169Outdoor concerts9/6/2022 1:32 PM164Kill wolves9/6/2022 1:32 PM165Outdoor concerts9/6/2022 1:32 PM166Children learning programs - ecological focus9/6/2022 1:32 PM167Events9/5/2022 9:48 AM168Gady ou are pushing camping dates later in the fall. Especially when colors are still around.9/5/2022 9:40 AM170gu ranges9/4/2022 1:03 PM171Keep up the bike trails9/3/2022 1:03 FM172Hiking9/3/2022 1:05 FAM173Ry camping9/3/2022 1:05 FAM174Signage at the entrance needs to be bigger9/3/2022 1:02 FM175All	152	Dog friendly beaches	9/6/2022 8:49 PM
155Invasive species management9/6/2022 6:41 PM156Biking trails9/6/2022 5:46 PM157trailhead parking and restroom facilities9/6/2022 4:21 PM158Hard surface bike trails9/6/2022 3:30 PM159Cratt/Art fair9/6/2022 2:53 PM160Mountain bike trails9/6/2022 2:53 PM161Biking (paved trails)9/6/2022 1:39 PM162Continue developing more bike trails9/6/2022 1:39 PM163Horseback ride9/6/2022 1:24 PM164Kill wolves9/6/2022 1:24 PM165Outdoor concerts9/6/2022 1:24 PM166Kill wolves9/6/2022 1:24 PM167Events9/6/2022 1:25 PM168Snownobile trails9/6/2022 1:24 PM169Outdoor concerts9/6/2022 1:25 PM168Kill wolves9/6/2022 1:25 PM169Glad you are pushing camping dates later in the fall. Especially when colors are still around.9/6/2022 7:37 PM169Glad you are pushing camping dates later in the fall. Especially when colors are still around.9/2022 1:03 AM170gun ranges9/4/2022 1:03 AM9/4/2022 1:03 AM171Keep up the bike trails9/4/2022 1:03 AM172Hiking9/2022 1:05 AM9/4/2022 1:05 AM173Rv camping9/4/2022 1:05 AM9/4/2022 1:05 AM174Signage at the entrance needs to be bigger9/2/2022 4:07 PM175All ATV trails should allow OHM or street legal bikes at minimum9/2/2022 4:24 PM <td>153</td> <td>Waterski show on eagle river chain</td> <td>9/6/2022 8:26 PM</td>	153	Waterski show on eagle river chain	9/6/2022 8:26 PM
156Biking trails9/6/2022 5:46 PM157trailhead parking and restroom facilities9/6/2022 4:21 PM158Hard surface bike trails9/6/2022 3:30 PM159Craft/Art fair9/6/2022 2:33 PM160Mountain bike trails9/6/2022 2:16 PM161Biking (paved trails)9/6/2022 1:39 PM162Continue developing more bike trails9/6/2022 1:24 PM163Horseback ride9/6/2022 1:24 PM164Kill wolves9/6/2022 1:25 SM165Outdoor concerts9/6/2022 1:25 SM166Children learning programs - ecological focus9/6/2022 1:25 PM167Events9/6/2022 1:25 PM168Snowmobile trails9/6/2022 1:25 PM169Glad you are pushing camping dates later in the fail. Especially when colors are still around.9/6/2022 1:34 AM170gun ranges9/4/2022 10:34 AM171Keep up the bike trails9/4/2022 1:09 AM172Hiking9/3/2022 1:09 AM173Rv camping9/3/2022 1:05 AM174Signage at the entrance needs to be bigger9/3/2022 1:05 AM175All ATV trails should allow OHM or street legal bikes at minimum9/2/2022 4:27 PM	154	Snowmobile trails, less ATV trails.	9/6/2022 7:05 PM
157trailead parking and restroom facilities9/6/2022 4:21 PM158Hard surface bike trails9/6/2022 3:30 PM159Craft/Art fair9/6/2022 2:53 PM160Mountain bike trails9/6/2022 2:53 PM161Biking (paved trails)9/6/2022 1:39 PM162Continue developing more bike trails9/6/2022 1:39 PM163Horseback ride9/6/2022 1:24 PM164Kill wolves9/6/2022 1:25 PM165Outdoor concerts9/6/2022 1:25 PM166Children learning programs - ecological focus9/6/2022 7:35 AM167Events9/6/2022 7:37 PM168Snowmobile trails9/5/2022 7:37 PM169Glad you are pushing camping dates later in the fall. Especially when colors are still around.9/5/2022 8:08 AM170gun ranges9/4/2022 1:09 AM171Keep up the bike trails9/4/2022 1:09 AM172Hiking9/3/2022 1:05 CAM173Rv camping9/3/2022 1:05 CAM174Signage at the entrance needs to be bigger9/3/2022 1:02 A:07 PM175All ATV trails should allow OHM or street legal bikes at minimum9/2/2022 4:29 PM	155	Invasive species management	9/6/2022 6:41 PM
158Hard surface bike trails9/6/2022 3:30 PM159Craft/Art fair9/6/2022 2:53 PM160Mountain bike trails9/6/2022 2:53 PM161Biking (paved trails)9/6/2022 1:39 PM162Continue developing more bike trails9/6/2022 1:39 PM163Horseback ride9/6/2022 1:24 PM164Kill volves9/6/2022 1:2:05 PM165Outdoor concerts9/6/2022 1:2:05 PM166Children learning programs - ecological focus9/6/2022 7:29 AM167Events9/6/2022 7:29 AM168Snownobile trails9/5/2022 7:37 PM169Glad you are pushing camping dates later in the fall. Especially when colors are still around.9/5/2022 8:08 AM170gun ranges9/4/2022 10:34 AM171Keep up the bike trails9/4/2022 1:09 AM172Hiking9/3/2022 6:19 AM173Rv camping9/3/2022 6:19 AM174Signage at the entrance needs to be bigger9/2/2022 4:47 PM175All ATV trails should allow OHM or street legal bikes at minimum9/2/2022 4:29 PM	156	Biking trails	9/6/2022 5:46 PM
159Craft/Art fair9/6/2022 2:53 PM160Mountain bike trails9/6/2022 2:16 PM161Biking (paved trails)9/6/2022 1:39 PM162Continue developing more bike trails9/6/2022 1:24 PM163Horseback ride9/6/2022 1:24 PM164Kill wolves9/6/2022 1:24 PM165Outdoor concerts9/6/2022 1:205 PM166Children learning programs - ecological focus9/6/2022 7:29 AM167Events9/6/2022 7:29 AM168Snownobile trails9/5/2022 7:37 PM169Glad you are pushing camping dates later in the fall. Especially when colors are still around.9/5/2022 8:08 AM170gun ranges9/4/2022 10:34 AM171Keep up the bike trails9/4/2022 10:34 AM172Hiking9/4/2022 10:56 AM173Rv camping9/3/2022 6:19 AM174Signage at the entrance needs to be bigger9/3/2022 6:19 AM175All ATV trails should allow OHM or street legal bikes at minimum9/2/2022 4:29 PM	157	trailhead parking and restroom facilities	9/6/2022 4:21 PM
160Mountain bike trails9/6/2022 2:16 PM161Biking (paved trails)9/6/2022 1:39 PM162Continue developing more bike trails9/6/2022 1:24 PM163Horseback ride9/6/2022 1:24 PM164Kill wolves9/6/2022 12:42 PM165Outdoor concerts9/6/2022 12:05 PM166Children learning programs - ecological focus9/6/2022 7:53 AM167Events9/6/2022 7:37 PM168Snowmobile trails9/5/2022 9:48 AM169Glad you are pushing camping dates later in the fall. Especially when colors are still around.9/5/2022 8:08 AM170gun ranges9/4/2022 10:34 AM171Keep up the bike trails9/4/2022 10:34 AM172Hiking9/3/2022 0:056 AM173Rv camping9/3/2022 0:056 AM174Signage at the entrance needs to be bigger9/3/2022 4:47 PM175All ATV trails should allow OHM or street legal bikes at minimum9/2/2022 4:29 PM	158	Hard surface bike trails	9/6/2022 3:30 PM
161Biking (paved trails)9/6/2022 1:39 PM162Continue developing more bike trails9/6/2022 1:24 PM163Horseback ride9/6/2022 1:24 PM164Kill wolves9/6/2022 1:25 PM165Outdoor concerts9/6/2022 7:53 AM166Children learning programs - ecological focus9/6/2022 7:29 AM167Events9/5/2022 7:37 PM168Snowmobile trails9/5/2022 7:37 PM169Glad you are pushing camping dates later in the fall. Especially when colors are still around.9/5/2022 10:34 AM170gun ranges9/4/2022 10:34 AM171Keep up the bike trails9/4/2022 10:34 AM172Hiking9/3/2022 10:36 AM173Rv camping9/3/2022 10:56 AM174Signage at the entrance needs to be bigger9/2/2022 4:47 PM175All ATV trails should allow OHM or street legal bikes at minimum9/2/2022 4:29 PM	159	Craft/Art fair	9/6/2022 2:53 PM
162Continue developing more bike trails9/6/2022 1:24 PM163Horseback ride9/6/2022 12:42 PM164Kill wolves9/6/2022 12:05 PM165Outdor concerts9/6/2022 7:53 AM166Children learning programs - ecological focus9/6/2022 7:29 AM167Events9/5/2022 7:37 PM168Snowmobile trails9/5/2022 9:48 AM169Glad you are pushing camping dates later in the fall. Especially when colors are still around.9/5/2022 8:08 AM170gun ranges9/4/2022 10:34 AM171Keep up the bike trails9/3/2022 10:34 AM172Hiking9/3/2022 10:56 AM173Rv camping9/3/2022 6:19 AM174Signage at the entrance needs to be bigger9/2/2022 4:47 PM175All ATV trails should allow OHM or street legal bikes at minimum9/2/2022 4:29 PM	160	Mountain bike trails	9/6/2022 2:16 PM
163Horseback ride9/6/2022 12:42 PM164Kill wolves9/6/2022 12:05 PM165Outdoor concerts9/6/2022 7:53 AM166Children learning programs - ecological focus9/6/2022 7:29 AM167Events9/5/2022 7:37 PM168Snowmobile trails9/5/2022 9:48 AM169Glad you are pushing camping dates later in the fall. Especially when colors are still around.9/5/2022 8:08 AM170gun ranges9/4/2022 10:34 AM171Keep up the bike trails9/4/2022 10:34 AM172Hiking9/3/2022 10:56 AM173Rv camping9/3/2022 10:56 AM174Signage at the entrance needs to be bigger9/2/2022 4:47 PM175All ATV trails should allow OHM or street legal bikes at minimum9/2/2022 4:29 PM	161	Biking (paved trails)	9/6/2022 1:39 PM
164Kill wolves9/6/2022 12:05 PM165Outdoor concerts9/6/2022 7:53 AM166Children learning programs - ecological focus9/6/2022 7:29 AM167Events9/5/2022 7:37 PM168Snowmobile trails9/5/2022 9:48 AM169Glad you are pushing camping dates later in the fall. Especially when colors are still around.9/5/2022 8:08 AM170gun ranges9/4/2022 10:34 AM171Keep up the bike trails9/4/2022 10:34 AM172Hiking9/3/2022 10:36 AM173Rv camping9/3/2022 10:36 AM174Signage at the entrance needs to be bigger9/2/2022 4:47 PM175All ATV trails should allow OHM or street legal bikes at minimum9/2/2022 4:29 PM	162	Continue developing more bike trails	9/6/2022 1:24 PM
165Outdoor concerts9/6/2022 7:53 AM166Children learning programs - ecological focus9/6/2022 7:29 AM167Events9/5/2022 7:37 PM168Snowmobile trails9/5/2022 9:48 AM169Glad you are pushing camping dates later in the fall. Especially when colors are still around.9/5/2022 8:08 AM170gun ranges9/4/2022 10:34 AM171Keep up the bike trails9/4/2022 10:34 AM172Hiking9/3/2022 10:56 AM173Rv camping9/3/2022 10:56 AM174Signage at the entrance needs to be bigger9/2/2022 4:47 PM175All ATV trails should allow OHM or street legal bikes at minimum9/2/2022 4:29 PM	163	Horseback ride	9/6/2022 12:42 PM
166Children learning programs - ecological focus9/6/2022 7:29 AM167Events9/5/2022 7:37 PM168Snowmobile trails9/5/2022 9:48 AM169Glad you are pushing camping dates later in the fall. Especially when colors are still around.9/5/2022 8:08 AM170gun ranges9/4/2022 10:34 AM171Keep up the bike trails9/4/2022 1:09 AM172Hiking9/3/2022 1:05 6 AM173Rv camping9/3/2022 6:19 AM174Signage at the entrance needs to be bigger9/2/2022 4:47 PM175All ATV trails should allow OHM or street legal bikes at minimum9/2/2022 4:29 PM	164	Kill wolves	9/6/2022 12:05 PM
167Events9/5/2022 7:37 PM168Snowmobile trails9/5/2022 9:48 AM169Glad you are pushing camping dates later in the fall. Especially when colors are still around.9/5/2022 8:08 AM170gun ranges9/4/2022 10:34 AM171Keep up the bike trails9/4/2022 10:34 AM172Hiking9/3/2022 1:09 AM173Rv camping9/3/2022 10:56 AM174Signage at the entrance needs to be bigger9/2/2022 4:47 PM175All ATV trails should allow OHM or street legal bikes at minimum9/2/2022 4:29 PM	165	Outdoor concerts	9/6/2022 7:53 AM
168Snowmobile trails9/5/2022 9:48 AM169Glad you are pushing camping dates later in the fall. Especially when colors are still around.9/5/2022 8:08 AM170gun ranges9/4/2022 10:34 AM171Keep up the bike trails9/4/2022 10:34 AM172Hiking9/4/2022 10:56 AM173Rv camping9/3/2022 10:56 AM174Signage at the entrance needs to be bigger9/2/2022 4:47 PM175All ATV trails should allow OHM or street legal bikes at minimum9/2/2022 4:29 PM	166	Children learning programs - ecological focus	9/6/2022 7:29 AM
169Glad you are pushing camping dates later in the fall. Especially when colors are still around.9/5/2022 8:08 AM170gun ranges9/4/2022 10:34 AM171Keep up the bike trails9/4/2022 1:09 AM172Hiking9/3/2022 1:056 AM173Rv camping9/3/2022 6:19 AM174Signage at the entrance needs to be bigger9/2/2022 4:47 PM175All ATV trails should allow OHM or street legal bikes at minimum9/2/2022 4:29 PM	167	Events	9/5/2022 7:37 PM
170gun ranges9/4/2022 10:34 AM171Keep up the bike trails9/4/2022 1:09 AM172Hiking9/3/2022 10:56 AM173Rv camping9/3/2022 6:19 AM174Signage at the entrance needs to be bigger9/2/2022 4:47 PM175All ATV trails should allow OHM or street legal bikes at minimum9/2/2022 4:29 PM	168	Snowmobile trails	9/5/2022 9:48 AM
171Keep up the bike trails9/4/2022 1:09 AM172Hiking9/3/2022 10:56 AM173Rv camping9/3/2022 6:19 AM174Signage at the entrance needs to be bigger9/2/2022 4:47 PM175All ATV trails should allow OHM or street legal bikes at minimum9/2/2022 4:29 PM	169	Glad you are pushing camping dates later in the fall. Especially when colors are still around.	9/5/2022 8:08 AM
172Hiking9/3/2022 10:56 AM173Rv camping9/3/2022 6:19 AM174Signage at the entrance needs to be bigger9/2/2022 4:47 PM175All ATV trails should allow OHM or street legal bikes at minimum9/2/2022 4:29 PM	170	gun ranges	9/4/2022 10:34 AM
173Rv camping9/3/2022 6:19 AM174Signage at the entrance needs to be bigger9/2/2022 4:47 PM175All ATV trails should allow OHM or street legal bikes at minimum9/2/2022 4:29 PM	171	Keep up the bike trails	9/4/2022 1:09 AM
174Signage at the entrance needs to be bigger9/2/2022 4:47 PM175All ATV trails should allow OHM or street legal bikes at minimum9/2/2022 4:29 PM	172	Hiking	9/3/2022 10:56 AM
175All ATV trails should allow OHM or street legal bikes at minimum9/2/2022 4:29 PM	173	Rv camping	9/3/2022 6:19 AM
	174	Signage at the entrance needs to be bigger	9/2/2022 4:47 PM
176develop playgrounds9/2/2022 4:02 PM	175	All ATV trails should allow OHM or street legal bikes at minimum	9/2/2022 4:29 PM
	176	develop playgrounds	9/2/2022 4:02 PM

177	When not in Forest, riders go the Langlade and Lincoln. Not talking dirt bikes here, rather street legal, tourist dollars at establishments.	9/2/2022 3:54 PM
178	Dog walking	9/2/2022 3:44 PM
179	More picnicking places	9/2/2022 1:23 PM
180	Work with other counties to create maps connecting each counties trails	9/2/2022 12:42 PM
181	Hiking Trails	9/2/2022 11:53 AM



Q3 How often do you use Eagle Lake County Park?
---

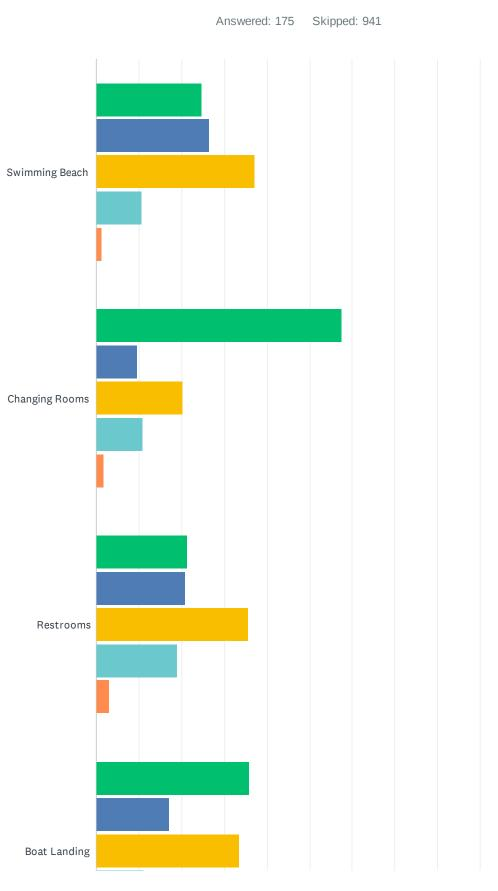
ANSWER CHOICES	RESPONSES	
Never [Skip to next park.]	80.36% 88	34
Occasionally	17.27% 19	<del>3</del> 0
Monthly	1.27%	14
Weekly	0.55%	6
Multiple times per week	0.55%	6
TOTAL	1,10	00

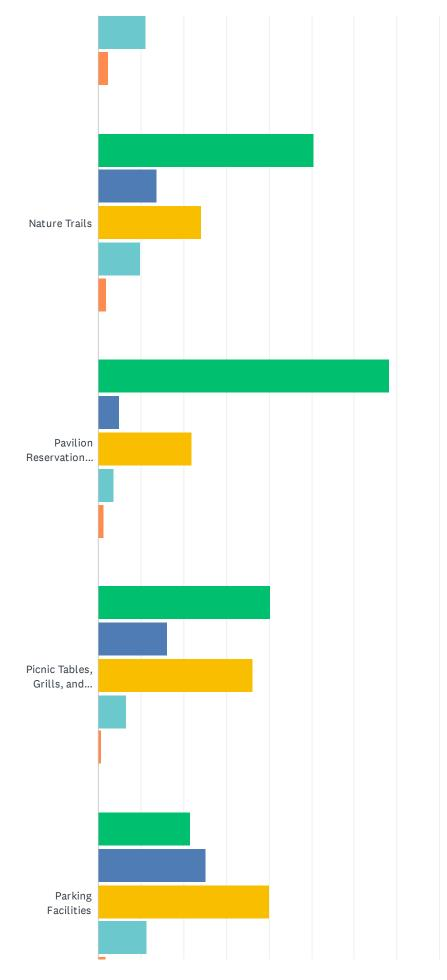


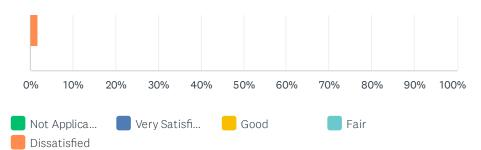
## Q4 Rate your overall satisfaction with Eagle Lake County Park:

ANSWER CHOICES	RESPONSES	
Very satisfied	20.21%	39
Satisfied	58.03%	112
Fair	20.73%	40
Dissatisfied	1.04%	2
TOTAL		193

### Q5 Rate your satisfaction with the following amenities at Eagle Lake County Park:







	NOT APPLICABLE (I DO NOT USE THIS.)	VERY SATISFIED	GOOD	FAIR	DISSATISFIED	TOTAL
Swimming Beach	24.71% 42	26.47% 45	37.06% 63	10.59% 18	1.18% 2	170
Changing Rooms	57.49% 96	9.58% 16	20.36% 34	10.78% 18	1.80% 3	167
Restrooms	21.43% 36	20.83% 35	35.71% 60	19.05% 32	2.98% 5	168
Boat Landing	35.88% 61	17.06% 29	33.53% 57	11.18% 19	2.35% 4	170
Nature Trails	50.62% 82	13.58% 22	24.07% 39	9.88% 16	1.85% 3	162
Pavilion Reservation Process	68.29% 112	4.88% 8	21.95% 36	3.66% 6	1.22% 2	164
Picnic Tables, Grills, and Pavilion	40.36% 67	16.27% 27	36.14% 60	6.63% 11	0.60% 1	166
Parking Facilities	21.56% 36	25.15% 42	40.12% 67	11.38% 19	1.80% 3	167

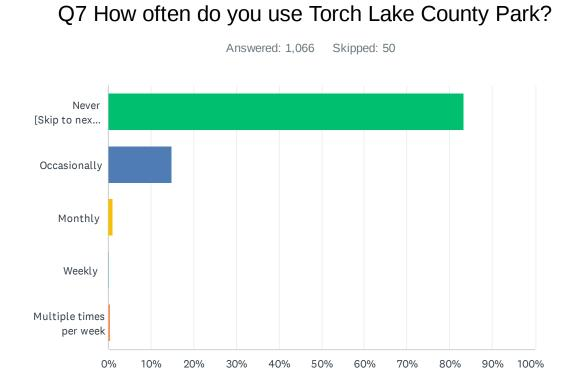
### Q6 What additional improvements would you like to see in Eagle Lake County Park?

Answered: 52 Skipped: 1,064

#	RESPONSES	DATE
1	Less out of state visitors	10/2/2022 9:28 AM
2	Allow dogs on leads.	10/1/2022 2:10 PM
3	New pier was good improvement! Grassy field gets a bit swampy after rain. Rest of park is wonderful. Nice buffer from new campground which ruined the peacefulness of that area.	10/1/2022 10:31 AM
4	More cleanup around the lakeshore, especially goose poop & dead fish	10/1/2022 8:20 AM
5	The pavilion reservation process is silly. Suggest building an additional one.	9/30/2022 7:09 PM
6	We would like to see year round, preferably heated, bathroom facilities at County Parks (as well as State Parks). We recreate outside year round; it is frustrating that a State and County that has a long, cold winter season often does not keep their bathroom facilities open year round.	9/27/2022 10:27 AM
7	Nothing major. Keep it in better shape.	9/22/2022 8:01 AM
8	None. Love it, as is.	9/19/2022 9:43 AM
9	More boat tie-up places and a place to let our dogs go potty	9/18/2022 9:41 PM
10	2 boat rambs at this location.	9/18/2022 7:36 PM
11	Continue to maintain a quality setting.	9/18/2022 10:31 AM
12	I think boat parking could be improved. Some times the shore and pier parking is out of control.	9/17/2022 7:45 PM
13	There is a lot of goose "deposits" in area. Goose population is extreme.	9/17/2022 3:27 PM
14	Improve what you presently have.	9/16/2022 2:34 PM
15	Playground, dog area.	9/16/2022 12:29 PM
16	I'd use park more if I could walk my dog on a leash	9/15/2022 12:27 PM
17	Better organization of the boat trailer parking. Allow pets on leashes.	9/14/2022 4:01 PM
18	None at this time.	9/14/2022 11:46 AM
19	Clean up the animal fecies by the beach	9/14/2022 11:05 AM
20	Better cleanliness and community participation.	9/13/2022 10:22 AM
21	needs tree limbs trimmed badly	9/12/2022 9:26 AM
22	Either improve or expand the pier to better accommodate boaters or develop an area specifically for anchoring boats that is practical and usable.	9/12/2022 8:34 AM
23	With what we use at the park it is very good	9/11/2022 8:13 PM
24	Dual boat launch	9/11/2022 7:10 PM
25	The boat landing itself is good, however the entire area around boat landing road and parking area needs a good tree limb trimming up to about 14 ft high straight up. Our pontoon top rubs in the branches in parking/launch area and everyone drives down the middle of the roadway. You are losing alot of useful square feet in this busy space because of limbs hanging too low, potentially scratching peoples boats and vehicles. Also the large scrub oak and other brush/limbs hanging out over the water and dock needs to be removed from docking area.	9/11/2022 6:46 PM

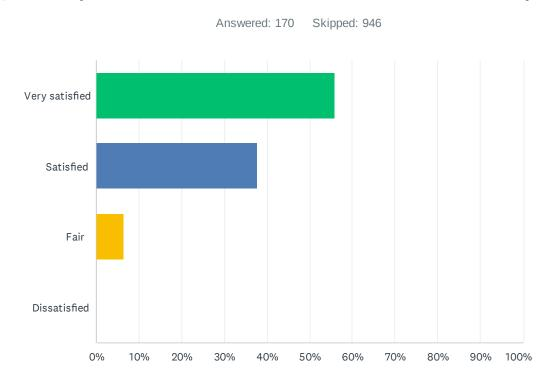
when beaching boat at dock you can't exit your boat without getting poked and scratched by tree limbs. This is a boat landing, not a natural area. This work would be a huge improvement for very little cost. Also the large commercial/dockwork boats that use the landing regularly beat the snot out of the dock, perhaps a commercial launch permit is needed to maintain/repair their damage. Thank You

26	More tables	9/10/2022 9:11 PM
27	Allow pets	9/10/2022 3:09 PM
28	Improved parking area	9/10/2022 10:56 AM
29	More parking at the boat landing	9/10/2022 10:52 AM
30	Boat landing dock being kept in till at least October 15th	9/10/2022 9:13 AM
31	Parking lot partially plowed out for winter parking. Boat landing is always full of snowmobile trailers, no room to park to snowshoe or access the lake to ice fish with my family	9/8/2022 8:03 PM
32	More restroom facilities	9/7/2022 5:38 PM
33	Improvement of the shoreline vegetative buffer and control erosion at the lake edge. Control invasive species in the park	9/7/2022 4:21 PM
34	More OHV allowed.	9/7/2022 2:17 PM
35	Have you guys been to Eagle Lake County Park recently? Have you been on the Eagle River Chain of Lakes? Far, far too crowded! We are well on our way to turning our area into another Wisconsin Dells. I can't understand why pepole would live in the Eagle River area, or move to our area, and then want more growth and development. It's so dumb.	9/7/2022 12:55 PM
36	More horse trails	9/7/2022 10:33 AM
37	The dock could stand to be replaced. And a map of the site would be nice. I've lived here my whole life, and this is the first time I've seen anything about nature trails there. People should know what kind of amenities are available during their visit.	9/7/2022 8:30 AM
38	Playground near water would be ideal	9/6/2022 8:28 PM
39	More docks for boaters and larger parking lots.	9/6/2022 6:43 PM
40	More Dog friendly. We pull up in our boat every week and enjoy the sandbar but would use more of the facility if we could bring our dog in. Also, add playground equipment for kids.	9/6/2022 4:47 PM
41	More swimming area with a clean soft sand beach	9/6/2022 2:54 PM
42	Better rest rooms and better dock.	9/6/2022 1:53 PM
43	It's such a nice location but seemed dumpy. The beach was tiny. Bird crap all over the grass you had to walk in in order to get to the beach. Beach was small. Could use bathrooms and a better pier so you can jump off the boat and use the bathroom if needed instead of having people pee off their boats like I've seen.	9/6/2022 12:45 PM
44	Expand boat ramp to two ramps.	9/6/2022 7:50 AM
45	Need to expand boat landing parking lot	9/6/2022 6:47 AM
46	None everything is good	9/5/2022 9:49 AM
47	Flush toilets; another pier, improve boat launch dock with more protective bumper sides.	9/4/2022 7:29 AM
48	Water traffic. How can more parking be satisfied. 30 min parking? Can vilas county buy more land? Make another park so that eagle isn't so crowded?	9/4/2022 1:11 AM
49	Make it dog friendly	9/2/2022 7:53 PM
50	OHM riding	9/2/2022 3:45 PM
51	More boat docks	9/2/2022 2:14 PM
52	play ground equipment, updated tables and benches	8/29/2022 3:34 PM



ANSWER CHOICES	RESPONSES
Never [Skip to next park.]	83.30% 888
Occasionally	15.01% 160
Monthly	1.03% 11
Weekly	0.28% 3
Multiple times per week	0.38% 4
TOTAL	1,066

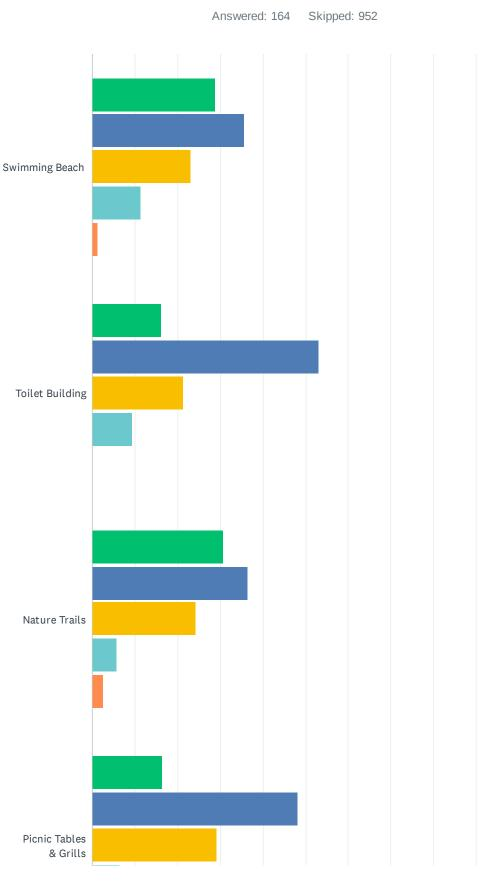
#### 46 / 211

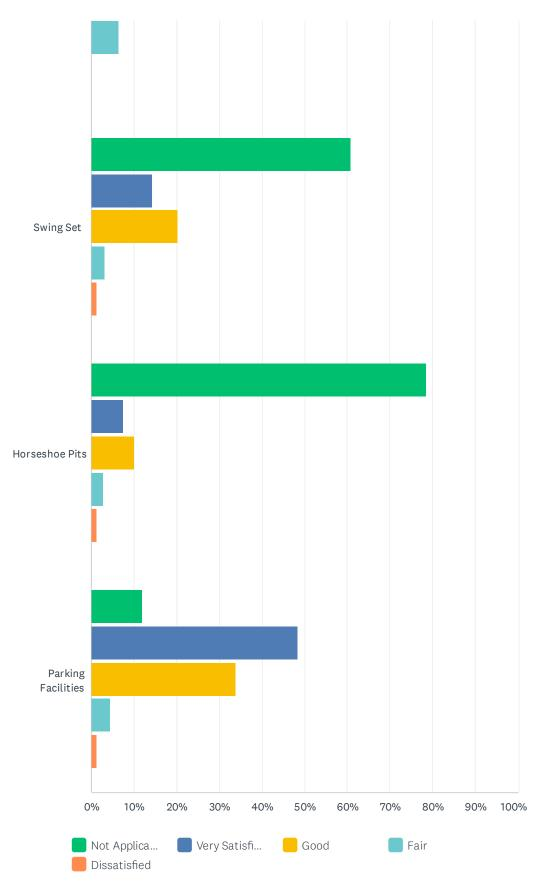


## Q8 Rate your overall satisfaction with Torch Lake County Park:

ANSWER CHOICES	RESPONSES		
Very satisfied	55.88%	95	
Satisfied	37.65%	64	
Fair	6.47%	11	
Dissatisfied	0.00%	0	
TOTAL		170	

### Q9 Rate your satisfaction with the following amenities at Torch Lake County Park:





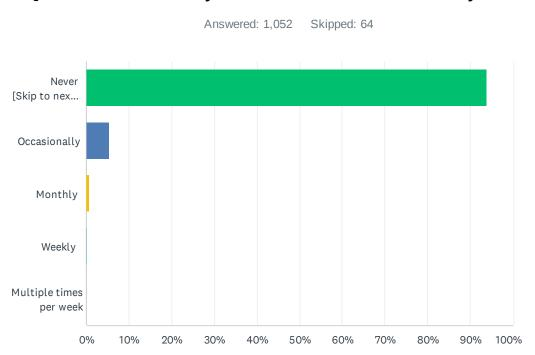
	NOT APPLICABLE (I DO NOT USE THIS.)	VERY SATISFIED	GOOD	FAIR	DISSATISFIED	TOTAL
Swimming Beach	28.75% 46	35.63% 57	23.13% 37	11.25% 18	1.25% 2	160
Toilet Building	16.25% 26	53.13% 85	21.25% 34	9.38% 15	0.00% 0	160
Nature Trails	30.77% 48	36.54% 57	24.36% 38	5.77% 9	2.56% 4	156
Picnic Tables & Grills	16.46% 26	48.10% 76	29.11% 46	6.33% 10	0.00% 0	158
Swing Set	60.78% 93	14.38% 22	20.26% 31	3.27% 5	1.31% 2	153
Horseshoe Pits	78.52% 117	7.38% 11	10.07% 15	2.68% 4	1.34% 2	149
Parking Facilities	11.95% 19	48.43% 77	33.96% 54	4.40% 7	1.26% 2	159

### Q10 What additional improvements would you like to see in Torch Lake County Park?

Answered: 50 Skipped: 1,066

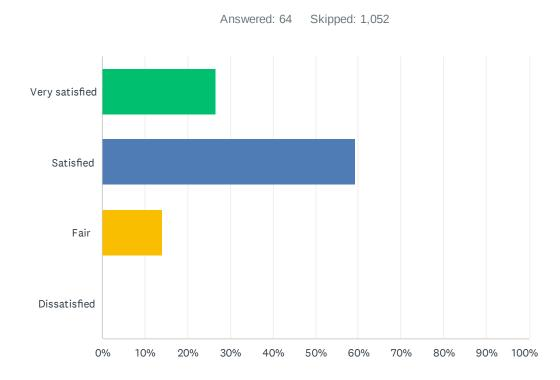
#	RESPONSES	DATE
1	None	10/2/2022 9:29 AM
2	The campground puts too much pressure on Torch Lake. It should not have been built there, and it certainly should not have been expanded. What a shame. No, I don't live on Torch Lake ;)	9/30/2022 7:11 PM
3	New Playground	9/29/2022 12:41 PM
4	none	9/22/2022 6:40 PM
5	Get rid of ATV's.	9/22/2022 8:02 AM
6	fantastic facility and love that it's on the ATV-UTV trails	9/18/2022 9:43 PM
7	I want to walk my dog. Not on the beach but I would like to walk the dog on a leash.	9/15/2022 12:29 PM
8	This is a great facility. When you planned and created this campground you had all types of RV'ers in mind.	9/12/2022 8:26 PM
9	Torch Lake is the BEST campground we have ever camped in! Parking the RV was the easiest we've ever encountered.	9/12/2022 6:57 PM
10	More hiking trails!	9/10/2022 9:27 PM
11	No wild animals! Hahahaha	9/10/2022 9:12 PM
12	more benches cleaning up at the beach	9/10/2022 5:19 PM
13	The bathroom floors are slippery when shoes are wet from the beach.	9/10/2022 9:40 AM
14	Better swimming area or cleaned up a bit more	9/8/2022 11:02 PM
15	A hard surface biking and walking trail to connect it to the businesses in Conover and the Conover-Phelps Trail	9/8/2022 2:32 PM
16	Horse trails	9/7/2022 1:59 PM
17	more trails needed	9/7/2022 10:34 AM
18	add bathrooms to the horse camp area	9/7/2022 6:16 AM
19	Pet friendly	9/6/2022 8:50 PM
20	kayak/canoe access updated toilet building	9/6/2022 7:23 PM
21	I would like to see equestrian water access at the park. Water is a pretty important resource when your trail riding on a hot day not many opportunities on this trail system which turns people away.	9/6/2022 6:36 PM
22	This park is perfect! We love camping here!!	9/6/2022 5:03 PM
23	Bigger soft sand beach swimming area	9/6/2022 2:54 PM
24	More places to walk or hike around	9/6/2022 11:52 AM
25	The parking lot needs to be graded.	9/6/2022 8:01 AM
26	Great RV park. Nothing to add here	9/6/2022 7:41 AM
27	Allow and advertise use of dump station and showers at River Road equestrian site.	9/5/2022 6:01 PM

28	Easier access to boat landing - rocks were in the way when we were there	9/5/2022 4:30 PM
29	Bike trail connection to avoid highway 51	9/5/2022 8:10 AM
30	Maybe more flush toilets .	9/4/2022 10:30 PM
31	Kayak launch	9/4/2022 7:29 AM
32	Love the campground	9/4/2022 1:12 AM
33	Actual playground (equipment).	9/3/2022 9:36 PM
34	Dog swim area.	9/3/2022 4:48 PM
35	Bigger beach	9/3/2022 10:58 AM
36	Kayak launch area	9/3/2022 8:22 AM
37	Maps for road biking	9/3/2022 6:20 AM
38	Make it dog friendly	9/2/2022 7:54 PM
39	Design of Torch Lake Campground is excellent. We love it there. I can't think of any improvements, except for even more sites.	9/2/2022 5:17 PM
40	Bike trails	9/2/2022 4:58 PM
41	Add a dog swim Beach	9/2/2022 4:48 PM
42	OHM riding	9/2/2022 3:45 PM
43	keep the sites secluded WITHOUT walking trails between the sites. The seclusion of the sites is what we like.	9/2/2022 2:42 PM
44	The campground is fantastic. However, if I had to find a fault, it would be the gravel/stone in the driveways of the original section. The stones are either to big and hard to walk on or so small that it tracks thru your entire camper.	9/2/2022 1:39 PM
45	Very pleased with torch lake. Been to many campgrounds. This is one of the nicest. Would love to see more bike trails around the area. I know they cater to the atv/utv trail riders in that neck of the woods, however more and more people are getting into the biking and other health related activities. Please look into this possibility. I'm Sure there are trails around	9/2/2022 1:32 PM
46	Love this park	9/2/2022 1:24 PM
47	Sewer on all sites. Cable or satellite friendly sites	9/2/2022 12:44 PM
48	I would love to see better campground hosts. The hosts were rude and unhelpful. Whenever we needed wood or something they were gone for hours at a time. We're asking about grills in the new campground, she said she was glad that the fires didn't have grates. We looked all over town for one so we could cook on it but never found one. They also let the unruly dogs bark like crazy, it was very annoying. People from other camp sites were even hollering at them to shut up. The ATVs wolf pull into the campground in the middle of the night. Last year camping at torch lake was wonderful. No problems at all. I already have three campsites for next year reserved, but I don't know.	9/2/2022 12:28 PM
49	The beach area could use some help. A small sandy beach area would be since to enjoy while camping at the park.	9/2/2022 11:45 AM
50	improve all, very dated and there is not a beach!	8/29/2022 3:35 PM



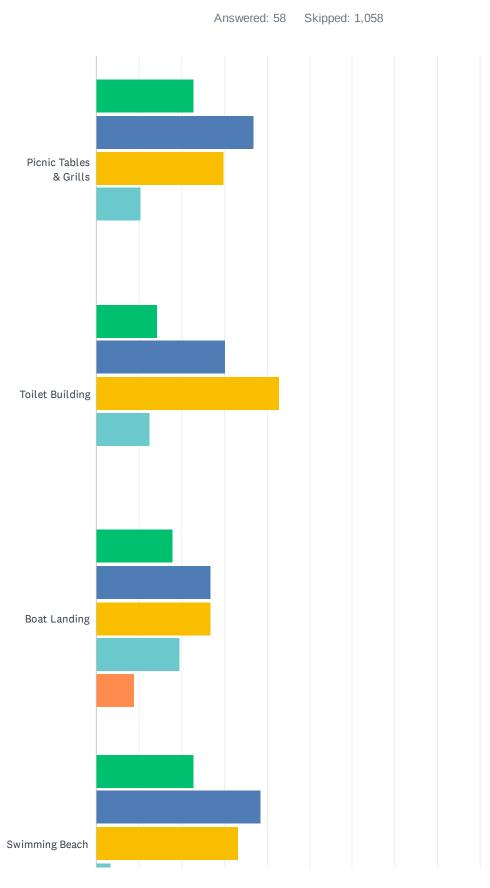
ANSWER CHOICES	RESPONSES
Never [Skip to next park.]	93.73% 986
Occasionally	5.42% 57
Monthly	0.67% 7
Weekly	0.19% 2
Multiple times per week	0.00% 0
TOTAL	1,052

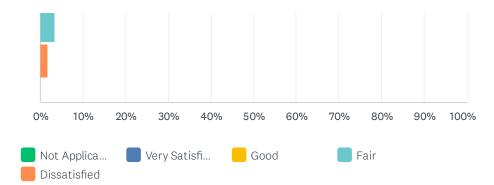
## Q12 Rate your overall satisfaction with Hunter Lake County Park:



ANSWER CHOICES	RESPONSES		
Very satisfied	26.56% 17	,	
Satisfied	59.38% 38	;	
Fair	14.06% 9	)	
Dissatisfied	0.00%	)	
TOTAL	64	ł	

### Q13 Rate your satisfaction with the following amenities at Hunter Lake County Park:





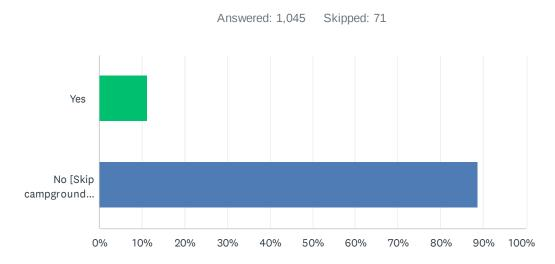
	NOT APPLICABLE (I DO NOT USE THIS.)	VERY SATISFIED	GOOD	FAIR	DISSATISFIED	TOTAL
Picnic Tables & Grills	22.81% 13	36.84% 21	29.82% 17	10.53% 6	0.00% 0	57
Toilet Building	14.29% 8	30.36% 17	42.86% 24	12.50% 7	0.00% 0	56
Boat Landing	17.86% 10	26.79% 15	26.79% 15	19.64% 11	8.93% 5	56
Swimming Beach	22.81% 13	38.60% 22	33.33% 19	3.51% 2	1.75% 1	57

### Q14 What additional improvements would you like to see in Hunter Lake County Park?

Answered: 18 Skipped: 1,098

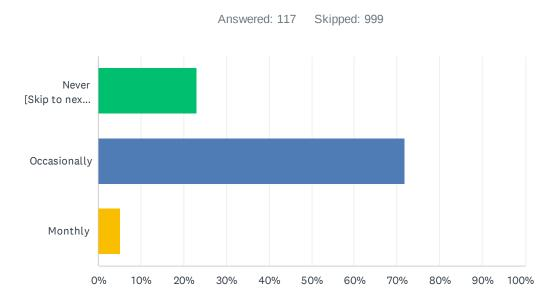
#	RESPONSES	DATE
1	None. The area was logged to produce space for extra parking, which destroyed the beautiful aesthetics of the park. Please do not remove trees or adjust the shoreline. Keep it natural and pristine.	9/27/2022 7:41 PM
2	I like Hunter Lake County Park as it is.	9/27/2022 5:53 PM
3	None	9/23/2022 10:05 PM
4	Boat landing & dock	9/22/2022 10:12 PM
5	no atvs allowed	9/22/2022 5:27 PM
6	Keep ATV's out.	9/22/2022 8:03 AM
7	Trash can? Recycling?	9/20/2022 7:23 PM
8	Landing has no dock and shallow	9/20/2022 3:01 PM
9	Bike racks	9/19/2022 4:32 PM
10	Build a decent boat launch. It's horrible	9/17/2022 5:35 PM
11	Need more separation of boat landing and beach area.	9/16/2022 2:36 PM
12	Dogs welcome!	9/15/2022 12:30 PM
13	Toilets can be very dark, boat landing could use some more rocks or a concrete landing	9/11/2022 8:14 PM
14	Trash cans	9/11/2022 6:09 PM
15	More area to swim	9/6/2022 2:55 PM
16	Bathrooms can be a little dark sometimes and hand sanitizer is sometimes out	9/5/2022 9:51 AM
17	Improve boat launch	9/4/2022 7:30 AM
18	retaining wall has failed and is dangerous to all who use it. The term "beach" should not be used, there is none!	8/29/2022 3:37 PM

### Q15 In 2021, did you camp at any of the above campgrounds?



ANSWER CHOICES	RESPONSES
Yes	11.29% 118
No [Skip campground questions.]	88.71% 927
TOTAL	1,045

## Q16 How often do you use Torch Lake Campground & RV Park?



ANSWER CHOICES	RESPONSES	
Never [Skip to next campground.]	23.08% 2	7
Occasionally	71.79% 8	4
Monthly	5.13%	6
TOTAL	11	.7

#	ESTIMATE NIGHTS SPENT CAMPING AT ENTERPRISE CAMPGROUND IN 2017:	DATE
	There are no responses.	

### Q17 Estimate how many nights you spent camping at Torch Lake Campground & RV Park in 2021:

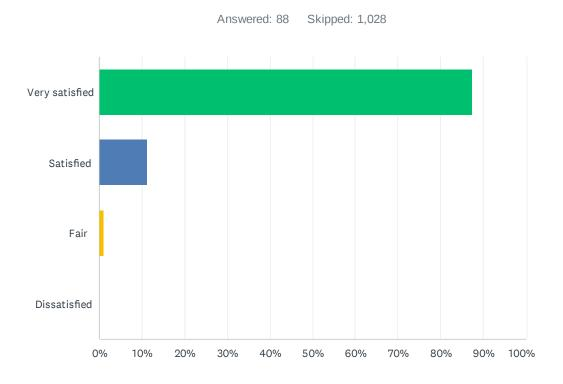
Answered: 85 Skipped: 1,031

#	RESPONSES	DATE
1	0	10/2/2022 9:30 AM
2	4	10/1/2022 9:42 AM
3	7	9/20/2022 8:38 AM
4	12	9/19/2022 7:23 PM
5	12	9/19/2022 6:17 PM
6	5	9/19/2022 9:44 AM
7	3	9/16/2022 6:45 AM
8	3	9/14/2022 7:48 PM
9	10	9/12/2022 8:26 PM
10	3	9/12/2022 6:57 PM
11	7	9/10/2022 9:28 PM
12	2	9/10/2022 9:13 PM
13	3	9/10/2022 10:12 AM
14	20	9/10/2022 9:41 AM
15	3	9/8/2022 11:02 PM
16	7	9/8/2022 6:30 PM
17	4	9/8/2022 11:10 AM
18	2	9/7/2022 8:04 PM
19	4	9/7/2022 11:10 AM
20	5	9/7/2022 6:17 AM
21	3	9/6/2022 7:57 PM
22	6	9/6/2022 7:27 PM
23	0	9/6/2022 5:55 PM
24	3	9/6/2022 5:04 PM
25	4	9/6/2022 4:44 PM
26	7	9/6/2022 11:53 AM
27	15	9/6/2022 9:21 AM
28	40	9/6/2022 8:02 AM
29	4	9/6/2022 7:41 AM
30	20	9/6/2022 6:49 AM
31	3	9/5/2022 4:45 PM

32	8	9/5/2022 4:30 PM
33	5	9/5/2022 4:10 PM
34	7	9/5/2022 8:11 AM
35	4	9/4/2022 11:06 PM
36	4	9/4/2022 10:31 PM
37	6	9/4/2022 8:54 PM
38	4	9/4/2022 10:05 AM
39	6	9/4/2022 7:31 AM
40	10	9/3/2022 9:49 PM
41	3	9/3/2022 9:37 PM
42	5	9/3/2022 4:49 PM
43	5	9/3/2022 2:35 PM
44	3	9/3/2022 10:58 AM
45	4	9/3/2022 8:23 AM
46	4	9/3/2022 8:19 AM
47	4	9/3/2022 7:50 AM
48	5	9/3/2022 7:44 AM
49	3	9/3/2022 7:04 AM
50	4	9/3/2022 6:21 AM
51	3	9/2/2022 8:51 PM
52	30	9/2/2022 7:54 PM
53	12	9/2/2022 7:20 PM
54	2	9/2/2022 5:50 PM
55	4	9/2/2022 5:31 PM
56	6	9/2/2022 5:17 PM
57	4	9/2/2022 4:59 PM
58	3	9/2/2022 4:28 PM
59	6	9/2/2022 3:25 PM
60	5	9/2/2022 1:50 PM
61	10	9/2/2022 1:44 PM
62	4	9/2/2022 1:39 PM
63	5	9/2/2022 1:33 PM
64	4	9/2/2022 1:25 PM
65	2	9/2/2022 1:24 PM
66	2	9/2/2022 1:14 PM
67	10	9/2/2022 12:46 PM
68	6	9/2/2022 12:37 PM
69	30	9/2/2022 12:30 PM

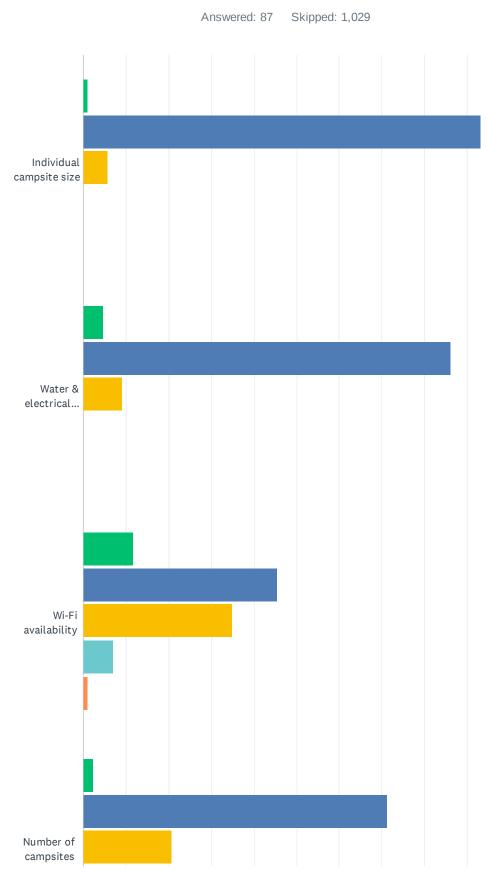
70	5	9/2/2022 12:24 PM
71	7	9/2/2022 12:23 PM
72	7	9/2/2022 12:22 PM
73	6	9/2/2022 12:20 PM
74	7	9/2/2022 12:20 PM
75	10	9/2/2022 12:10 PM
76	4	9/2/2022 12:04 PM
77	10	9/2/2022 12:02 PM
78	4	9/2/2022 11:59 AM
79	4	9/2/2022 11:55 AM
80	5	9/2/2022 11:54 AM
81	6	9/2/2022 11:50 AM
82	4	9/2/2022 11:46 AM
83	8	9/2/2022 11:46 AM
84	5	9/2/2022 10:56 AM
85	6	8/26/2022 4:17 PM

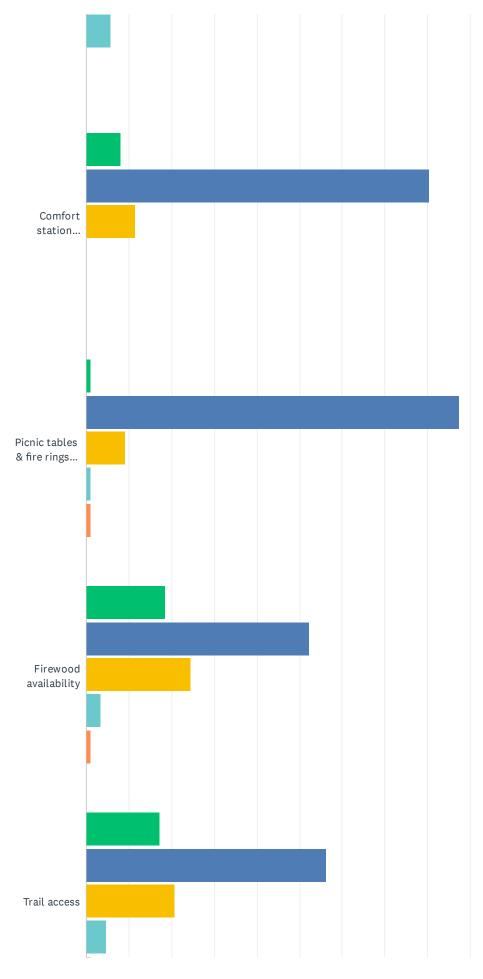
# Q18 Rate your overall satisfaction with Torch Lake Campground & RV Park:

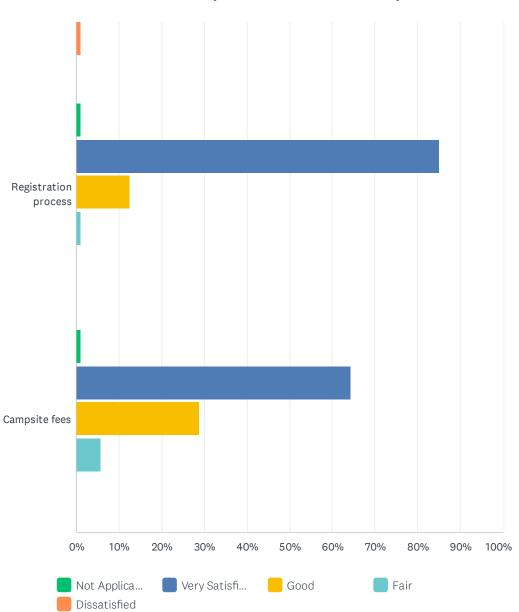


ANSWER CHOICES	RESPONSES		
Very satisfied	87.50% 7	7	
Satisfied	11.36% 1	0	
Fair	1.14%	1	
Dissatisfied	0.00%	0	
TOTAL	8	8	

### Q19 Rate your satisfaction with the following amenities at Torch Lake Campground & RV Park:







	NOT APPLICABLE (I DO NOT USE THIS.)	VERY SATISFIED	GOOD	FAIR	DISSATISFIED	TOTAL
Individual campsite size	1.15% 1	93.10% 81	5.75% 5	0.00% 0	0.00% 0	87
Water & electrical hookups at campsites	4.60% 4	86.21% 75	9.20% 8	0.00% 0	0.00% 0	87
Wi-Fi availability	11.63% 10	45.35% 39	34.88% 30	6.98% 6	1.16% 1	86
Number of campsites	2.30% 2	71.26% 62	20.69% 18	5.75% 5	0.00% 0	87
Comfort station building (restrooms)	8.05% 7	80.46% 70	11.49% 10	0.00% 0	0.00% 0	87
Picnic tables & fire rings at campsites	1.15% 1	87.36% 76	9.20% 8	1.15% 1	1.15% 1	87
Firewood availability	18.60% 16	52.33% 45	24.42% 21	3.49% 3	1.16% 1	86
Trail access	17.24% 15	56.32% 49	20.69% 18	4.60% 4	1.15% 1	87
Registration process	1.15% 1	85.06% 74	12.64% 11	1.15% 1	0.00% 0	87
Campsite fees	1.15% 1	64.37% 56	28.74% 25	5.75% 5	0.00% 0	87

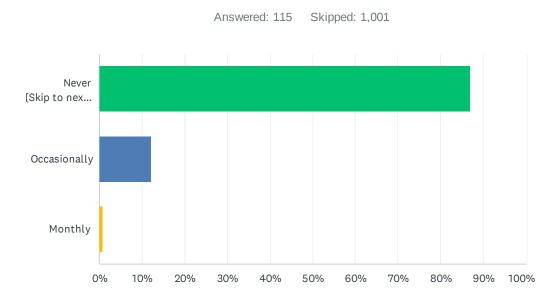
### Q20 What additional improvements would you like to see regarding Torch Lake Campground & RV Park?

Answered: 31 Skipped: 1,085

#	RESPONSES	DATE
1	none, my favorite campground. hands down	9/19/2022 7:24 PM
2	Nonelove it!	9/19/2022 9:45 AM
3	Buddy sites should have campers face each other not back to back.	9/14/2022 7:48 PM
4	The BEST campground we've ever been to.	9/12/2022 6:58 PM
5	Perhaps some hiking trails so a person can hike and birdwatch.	9/10/2022 9:31 PM
6	An additional dump station. Bathroom floors are very slippery when wet.	9/10/2022 9:50 AM
7	more bike and walking trails	9/7/2022 6:18 AM
8	addition of hiking trails	9/6/2022 7:30 PM
9	Not very dog friendly at the parks in this county, disappointed with that!	9/6/2022 4:44 PM
10	More areas to walk or hike	9/6/2022 11:54 AM
11	Campsites in original section should be regraded/leveled. They are becoming crowned and make it more difficult to level the camper than it used to be. Really don't like the grill apparatus on the fire ring (blocks the fire from ~75% of the circumfrance of the fire-the new section without the grill is much better!). Please finish redoing the floors in the shower building. Install hooks in the shower rooms (some are broken). More slope in the shower rooms would reduce the amount of water that reaches the other side. There is no dry area to dress.	9/6/2022 8:09 AM
12	none - it's great the way it is	9/5/2022 4:31 PM
13	Pier on lake.	9/5/2022 8:12 AM
14	A hiking trail	9/4/2022 7:33 AM
15	Benches by the new playground up front. Speed bumps at beginning of campground and in new loop.	9/3/2022 9:39 PM
16	They're great already!	9/3/2022 4:50 PM
17	better marked trail to beach	9/3/2022 2:30 PM
18	Better storm water drainage in some areas.	9/3/2022 11:00 AM
19	enforcement no fireworks	9/3/2022 7:51 AM
20	Maps for road biking	9/3/2022 6:21 AM
21	Canoe & kayak rentals. Have rv so could not go rent one. Surrounded by lakes. Love fishing, no kayak.	9/2/2022 5:34 PM
22	more sites?	9/2/2022 5:18 PM
23	Bike trails	9/2/2022 5:00 PM
24	Camp store	9/2/2022 4:30 PM
25	Bike trails	9/2/2022 1:34 PM
26	place some hooks in the showers so you can hang clothing and towels	9/2/2022 12:47 PM
27	The one thing for us that is missing is bike trails from the campground. The campground is awesome but would stay longer if we could bike from there.	9/2/2022 12:22 PM

28	More secluded campsites.	9/2/2022 12:00 PM
29	Lower the fee a little please	9/2/2022 11:47 AM
30	This is a great campground, keep doing what you are doing it is a real treasure.	9/2/2022 11:47 AM
31	Remove the firewall on the wifi so that i can work thru a vpn back to my office, and use streaming devices	9/2/2022 10:57 AM

## Q21 How often do you use Tamarack Springs Campground?



ANSWER CHOICES	RESPONSES	
Never [Skip to next campground.]	86.96%	100
Occasionally	12.17%	14
Monthly	0.87%	1
TOTAL		115

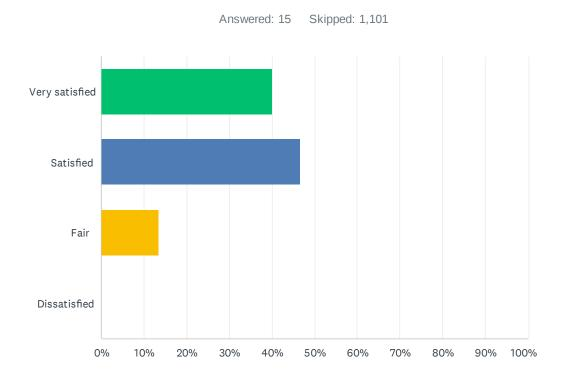
#	ESTIMATE NIGHTS SPENT CAMPING AT ENTERPRISE CAMPGROUND IN 2017:	DATE
	There are no responses.	

### Q22 Estimate how many nights you spent camping at Tamarack Springs Campground in 2021:

Answered: 15 Skipped: 1,101

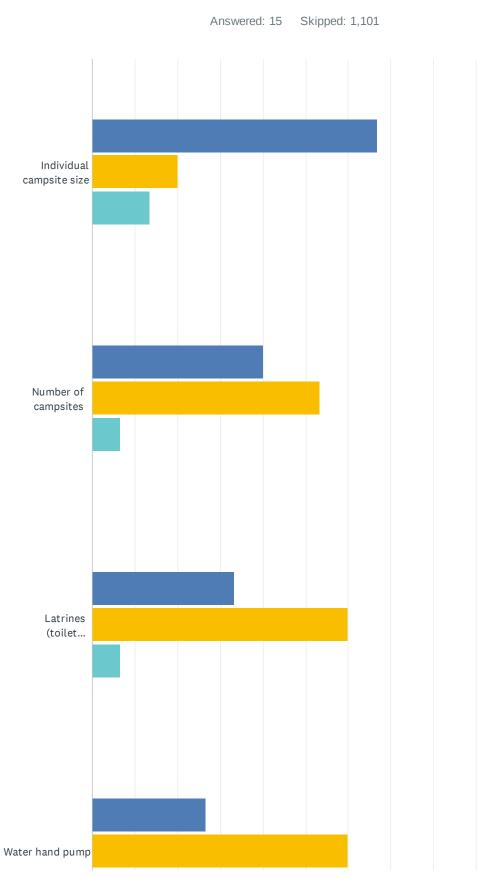
#	RESPONSES	DATE
1	45	10/2/2022 9:32 AM
2	2	10/1/2022 9:43 AM
3	1	9/24/2022 8:11 PM
4	3	9/20/2022 3:12 AM
5	0	9/19/2022 9:45 AM
6	3	9/17/2022 8:47 PM
7	0	9/16/2022 6:46 AM
8	4	9/11/2022 6:40 PM
9	2	9/11/2022 6:10 PM
10	4	9/10/2022 10:13 AM
11	6	9/3/2022 9:50 PM
12	2	9/2/2022 5:52 PM
13	4	9/2/2022 5:10 PM
14	2	9/2/2022 4:21 PM
15	2	9/2/2022 3:46 PM

# Q23 Rate your overall satisfaction with Tamarack Springs Campground:

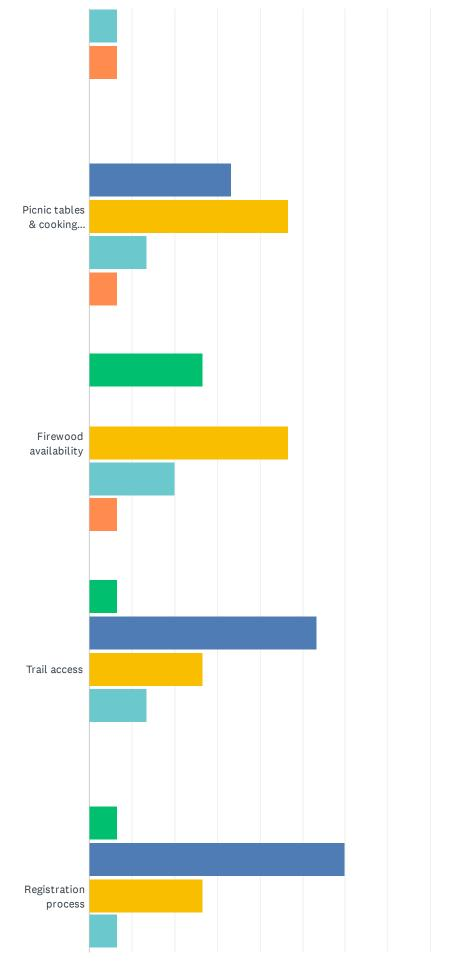


ANSWER CHOICES	RESPONSES	
Very satisfied	40.00%	6
Satisfied	46.67%	7
Fair	13.33%	2
Dissatisfied	0.00%	0
TOTAL		15

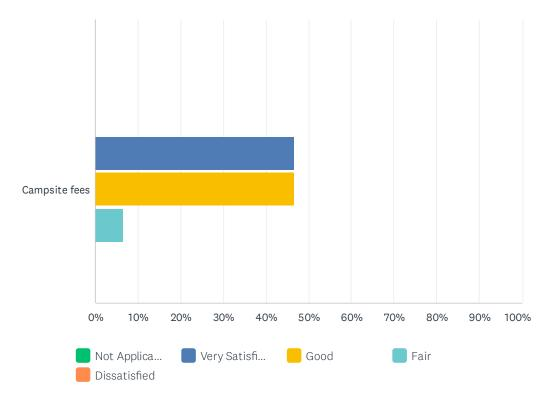
# Q24 Rate your satisfaction with the following amenities at Tamarack Springs Campground:



73/211







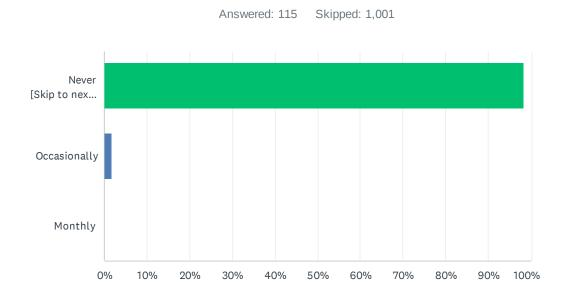
	NOT APPLICABLE (I DO NOT USE THIS.)	VERY SATISFIED	GOOD	FAIR	DISSATISFIED	TOTAL
Individual campsite size	0.00% 0	66.67% 10	20.00% 3	13.33% 2	0.00% 0	15
Number of campsites	0.00% 0	40.00% 6	53.33% 8	6.67% 1	0.00% 0	15
Latrines (toilet buildings)	0.00%	33.33% 5	60.00% 9	6.67% 1	0.00% 0	15
Water hand pump	0.00%	26.67% 4	60.00% 9	6.67% 1	6.67% 1	15
Picnic tables & cooking grills	0.00%	33.33% 5	46.67% 7	13.33% 2	6.67% 1	15
Firewood availability	26.67% 4	0.00% 0	46.67% 7	20.00% 3	6.67% 1	15
Trail access	6.67% 1	53.33% 8	26.67% 4	13.33% 2	0.00% 0	15
Registration process	6.67% 1	60.00% 9	26.67% 4	6.67% 1	0.00% 0	15
Campsite fees	0.00% 0	46.67% 7	46.67% 7	6.67% 1	0.00% 0	15

# Q25 What additional improvements would you like to see regarding Tamarack Springs Campground?

Answered: 7 Skipped: 1,109

#	RESPONSES	DATE
1	A sign stating that continued abuse of picnic area in the off highway motorcycle trailhead will result in closure of trails, aka tearing up of grass in the center of picnic area with motocross bikes	10/2/2022 9:35 AM
2	Biking /Hiking Paths	9/17/2022 8:48 PM
3	Electric and showers allow for longer stays. I still enjoy Rustic camping but it shortens the stay when you get sweaty and dirty riding. Sandy road limits access for some large rvs. Not my problem but I hear it stated.	9/11/2022 6:43 PM
4	I love how quiet and remote this campground is. It is well kept and the bathrooms are clean!	9/3/2022 9:53 PM
5	We now realize that this campground caters to atv users, but didn't know prior to arrival. People were as respectful as possible, but noise all day and night was a bit much. Knowing the close proximity to this trail will help atv and non-atv users.	9/2/2022 6:01 PM
6	Would love to see more publicly owned ohm trails!!!	9/2/2022 5:10 PM
7	More sites, dog walking trail.	9/2/2022 3:46 PM

# Q26 How often do you use Buckatabon Creek Canoe Campsite?



ANSWER CH	IOICES	RESPONSE	S	
Never [Sk	kip to next campground.]	98.26%		113
Occasionally		1.74%		2
Monthly		0.00%		0
TOTAL				115
#	ESTIMATE NIGHTS SPENT CAMPING AT ENTERPRISE CAMPGROUND IN 202	17:	DATE	

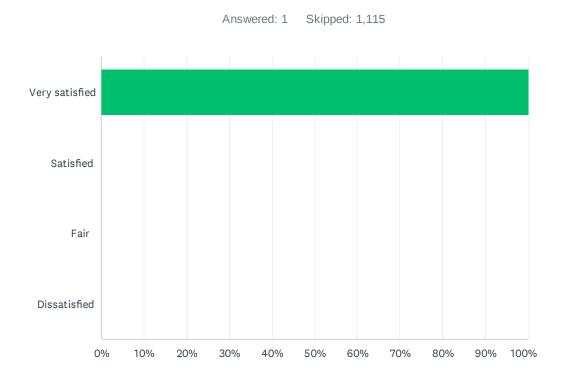
#	ESTIMATE NIGHTS SPENT CAMPING AT ENTERPRISE CAMPGROUND IN 2017:	DATE
	There are no responses.	

# Q27 Estimate how many nights you spent camping at Buckatabon Creek Canoe Campsite in 2021:

Answered: 4 Skipped: 1,112

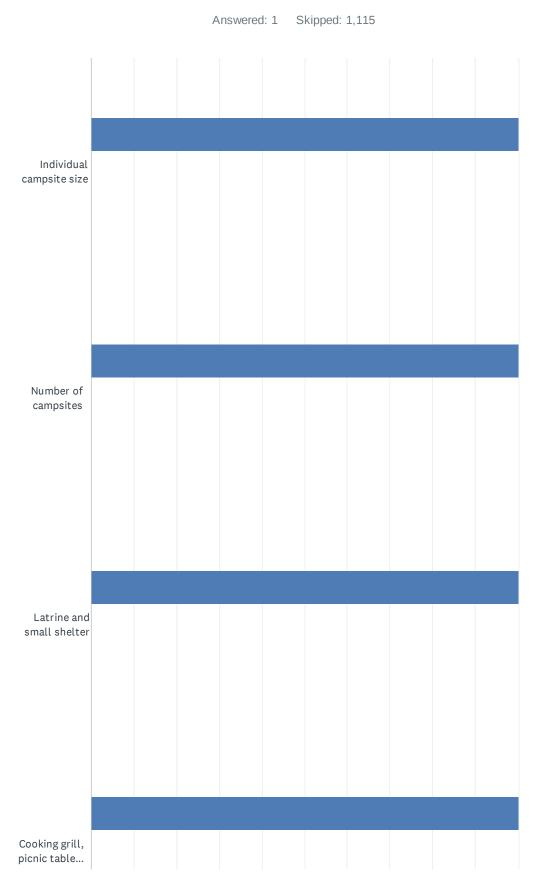
#	RESPONSES	DATE
1	0	10/2/2022 9:36 AM
2	1	9/24/2022 8:11 PM
3	0	9/19/2022 9:46 AM
4	0	9/16/2022 6:46 AM

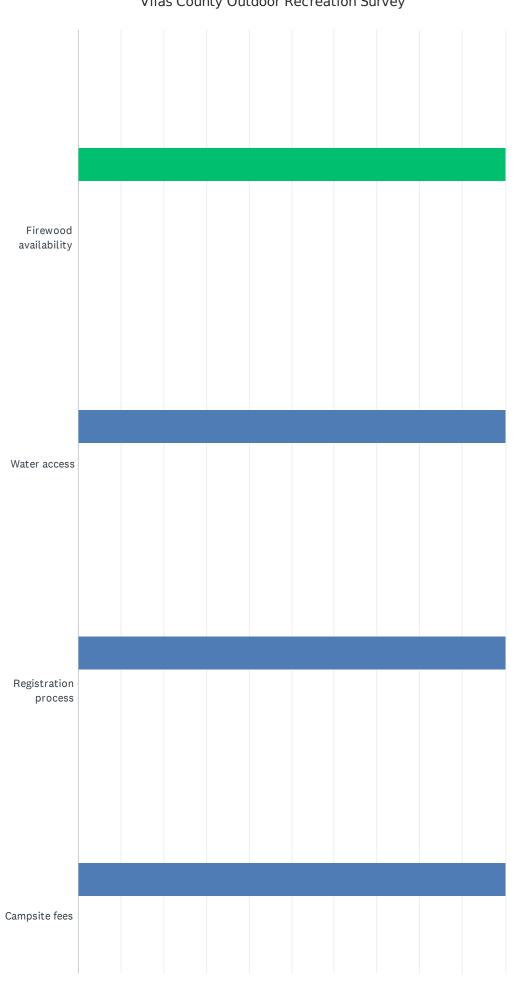
# Q28 Rate your overall satisfaction with Buckatabon Creek Canoe Campsite:

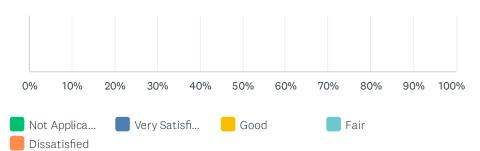


ANSWER CHOICES	RESPONSES	
Very satisfied	100.00%	1
Satisfied	0.00%	0
Fair	0.00%	0
Dissatisfied	0.00%	0
TOTAL		1

## Q29 Rate your satisfaction with the following amenities at Buckatabon Creek Canoe Campsite:







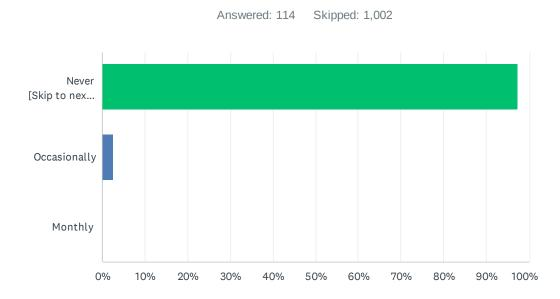
	NOT APPLICABLE (I DO NOT USE THIS.)	VERY SATISFIED	GOOD	FAIR	DISSATISFIED	TOTAL
Individual campsite size	0.00% 0	100.00% 1	0.00% 0	0.00% 0	0.00% 0	1
Number of campsites	0.00% 0	100.00% 1	0.00% 0	0.00% 0	0.00% 0	1
Latrine and small shelter	0.00% 0	100.00% 1	0.00% 0	0.00% 0	0.00% 0	1
Cooking grill, picnic table, & fire ring	0.00% 0	100.00% 1	0.00% 0	0.00% 0	0.00% 0	1
Firewood availability	100.00% 1	0.00% 0	0.00% 0	0.00% 0	0.00% 0	1
Water access	0.00% 0	100.00% 1	0.00% 0	0.00%	0.00% 0	1
Registration process	0.00% 0	100.00% 1	0.00% 0	0.00%	0.00% 0	1
Campsite fees	0.00%	100.00% 1	0.00% 0	0.00% 0	0.00% 0	1

# Q30 What additional improvements would you like to see regarding Buckatabon Creek Canoe Campsite?

Answered: 0 Skipped: 1,116

#	RESPONSES	DATE
	There are no responses.	

## Q31 How often do you use Rummels Road Canoe Campsite?



ANSWER C	HOICES	RESPONSE	S	
Never [	Skip to next campground.]	97.37%		111
Occasionally	/	2.63%		3
Monthly		0.00%		0
TOTAL				114
#	ESTIMATE NIGHTS SPENT CAMPING AT ENTERPRISE CAMPGROUND IN 201	7:	DATE	

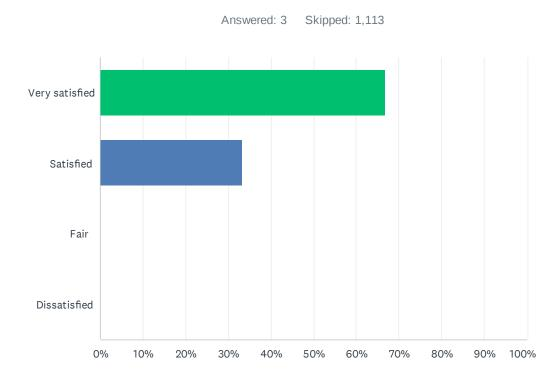
#	ESTIMATE NIGHTS SPENT CAMPING AT ENTERPRISE CAMPGROUND IN 2017:	DATE
	There are no responses.	

# Q32 Estimate how many nights you spent camping at Rummels Road Canoe Campsite in 2021:

Answered: 4 Skipped: 1,112

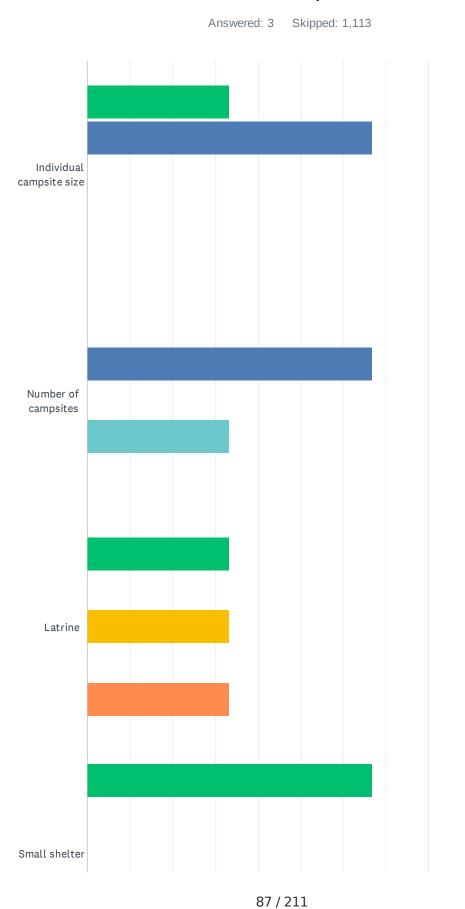
#	RESPONSES	DATE
1	1	10/2/2022 9:36 AM
2	0	9/21/2022 7:40 PM
3	1	9/19/2022 9:46 AM
4	0	9/16/2022 6:46 AM

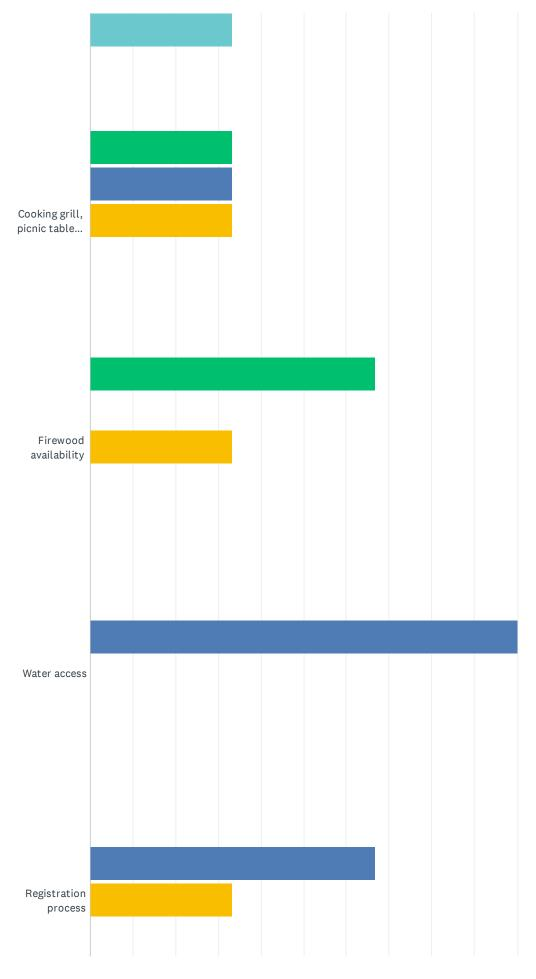
# Q33 Rate your overall satisfaction with Rummels Road Canoe Campsite:

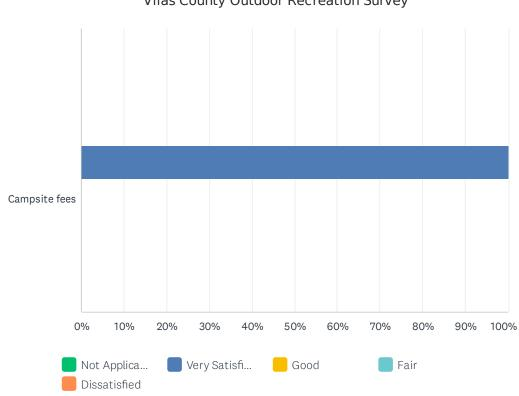


ANSWER CHOICES	RESPONSES	
Very satisfied	66.67%	2
Satisfied	33.33%	1
Fair	0.00%	0
Dissatisfied	0.00%	0
TOTAL		3

## Q34 Rate your satisfaction with the following amenities at Rummels Road Canoe Campsite:







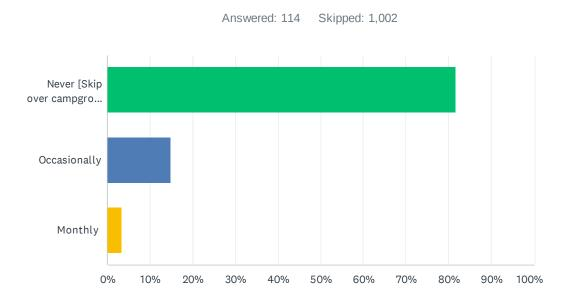
	NOT APPLICABLE (I DO NOT USE THIS.)	VERY SATISFIED	GOOD	FAIR	DISSATISFIED	TOTAL
Individual campsite size	33.33% 1	66.67% 2	0.00% 0	0.00% 0	0.00% 0	3
Number of campsites	0.00% 0	66.67% 2	0.00% 0	33.33% 1	0.00% 0	3
Latrine	33.33% 1	0.00% 0	33.33% 1	0.00% 0	33.33% 1	3
Small shelter	66.67% 2	0.00% 0	0.00% 0	33.33% 1	0.00%	3
Cooking grill, picnic table, & fire ring	33.33% 1	33.33% 1	33.33% 1	0.00% 0	0.00% 0	3
Firewood availability	66.67% 2	0.00%	33.33% 1	0.00%	0.00% 0	3
Water access	0.00% 0	100.00% 3	0.00%	0.00%	0.00%	3
Registration process	0.00% 0	66.67% 2	33.33% 1	0.00%	0.00%	3
Campsite fees	0.00% 0	100.00% 3	0.00% 0	0.00% 0	0.00%	3

# Q35 What additional improvements would you like to see regarding Rummels Road Canoe Campsite?

Answered: 0 Skipped: 1,116

#	RESPONSES	DATE
	There are no responses.	

# Q36 How often do you use River Road Equestrian Campground?



ANSWER CI	HOICES	RESPON	ISES	
Never [Ski	p over campground questions.]	81.58%		93
Occasionally	,	14.91%		17
Monthly		3.51%		4
TOTAL				114
#	ESTIMATE NIGHTS SPENT CAMPING AT ENTERPRISE CAMPGROUND IN 2017:		DATE	

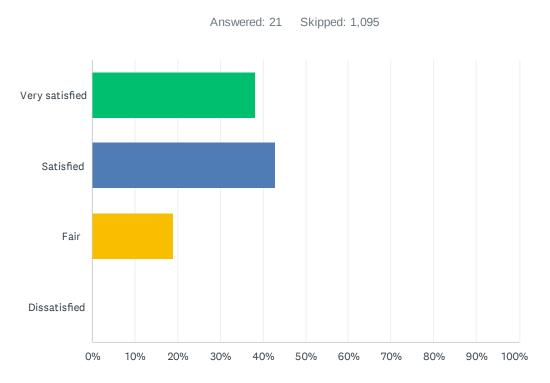
ESTIMATE NIGHTS SPENT CAMPING AT ENTERPRISE CAMPGROUND IN 2017:	DATE
There are no responses.	

# Q37 Estimate how many nights you spent camping at River Road Equestrian Campground in 2021:

Answered: 18 Skipped: 1,098

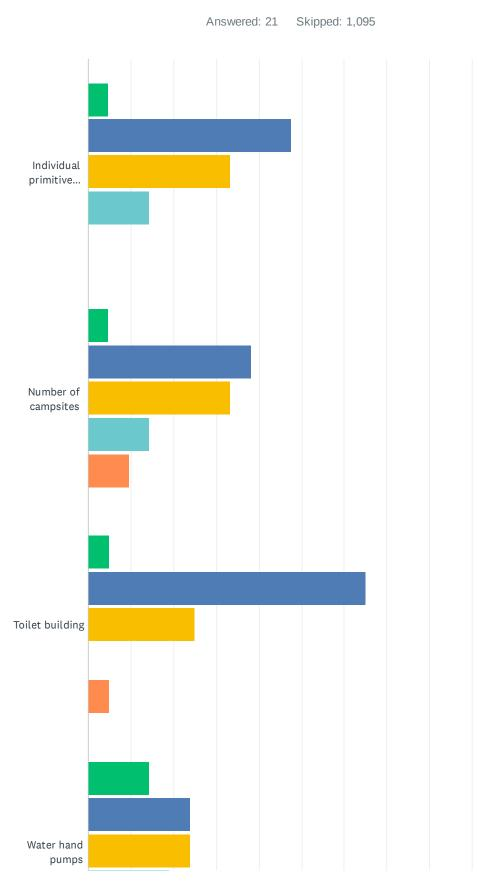
#	RESPONSES	DATE
1	2	9/24/2022 8:12 PM
2	2	9/21/2022 7:40 PM
3	0	9/19/2022 9:47 AM
4	3	9/19/2022 8:11 AM
5	4	9/9/2022 8:32 AM
6	2	9/8/2022 8:07 PM
7	6	9/8/2022 6:31 PM
8	10	9/8/2022 11:45 AM
9	8	9/8/2022 9:59 AM
10	5	9/8/2022 9:30 AM
11	5	9/8/2022 7:29 AM
12	4	9/7/2022 10:41 AM
13	8	9/7/2022 6:18 AM
14	2	9/6/2022 6:37 PM
15	14	9/6/2022 5:56 PM
16	12	9/6/2022 4:01 PM
17	2	9/5/2022 7:44 PM
18	8	9/5/2022 6:02 PM

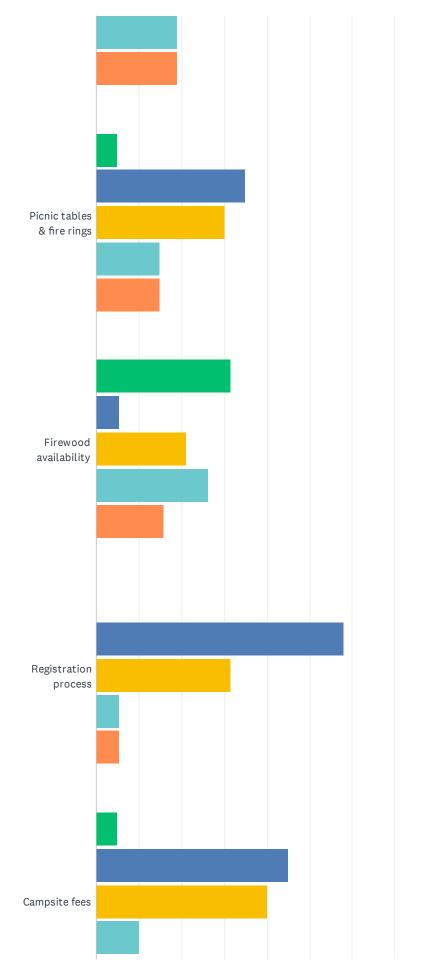
# Q38 Rate your overall satisfaction with River Road Equestrian Campground:



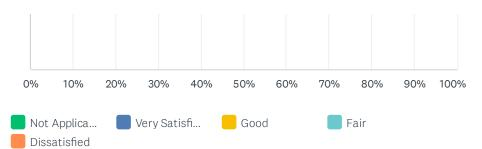
ANSWER CHOICES	RESPONSES
Very satisfied	38.10% 8
Satisfied	42.86% 9
Fair	19.05% 4
Dissatisfied	0.00% 0
TOTAL	21

# Q39 Rate your satisfaction with the following amenities at River Road Equestrian Campground:





95 / 211

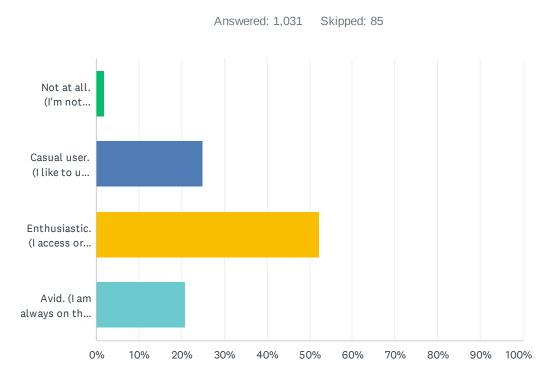


	NOT APPLICABLE (I DO NOT USE THIS.)	VERY SATISFIED	GOOD	FAIR	DISSATISFIED	TOTAL
Individual primitive campsite size	4.76% 1	47.62% 10	33.33% 7	14.29% 3	0.00% 0	21
Number of campsites	4.76% 1	38.10% 8	33.33% 7	14.29% 3	9.52% 2	21
Toilet building	5.00% 1	65.00% 13	25.00% 5	0.00% 0	5.00% 1	20
Water hand pumps	14.29% 3	23.81% 5	23.81% 5	19.05% 4	19.05% 4	21
Picnic tables & fire rings	5.00% 1	35.00% 7	30.00% 6	15.00% 3	15.00% 3	20
Firewood availability	31.58% 6	5.26% 1	21.05% 4	26.32% 5	15.79% 3	19
Registration process	0.00%	57.89% 11	31.58% 6	5.26% 1	5.26% 1	19
Campsite fees	5.00% 1	45.00% 9	40.00% 8	10.00% 2	0.00% 0	20

# Q40 What additional improvements would you like to see regarding River Road Equestrian Campground?

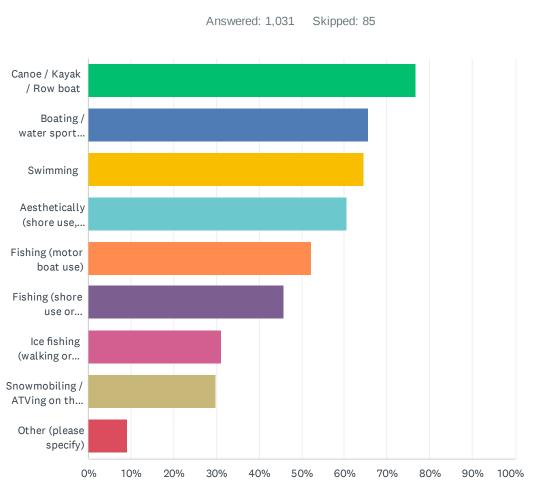
Answered: 18 Skipped: 1,098

#	RESPONSES	DATE
1	Electric	9/21/2022 7:41 PM
2	The trails need to be marked better. We never could find the connecting trails for the Torch Lake loop or the Ski Hill loop. Definitely need more trails and they need to be marked better. The loop right there by the campground is a very nice ride. Riding the same loop 3-4 times though was not that great. The campground is very nice. Even with our bigger rig it was very easy to maneuver and set up. Thank you.	9/19/2022 8:16 AM
3	Electric and water hook up. Many more people would utilize campground if this was available	9/9/2022 8:25 AM
4	More trails.	9/8/2022 8:10 PM
5	Would like to see more campfire rings and picnic tables. Electricity at sites would be a wonderful addition.	9/8/2022 6:33 PM
6	I would camp here more often if water and electricity were provided even every other site or certain site areas! The pit toilets are ok they are always very clean as well as the grounds!	9/8/2022 11:48 AM
7	additional horseback riding trails	9/8/2022 10:00 AM
8	more trails	9/8/2022 9:31 AM
9	Well water with pump, horses drink allot of water would also be nice to have a sight with electricity I believe both amenities would bring more weekenders to this or any location	9/8/2022 9:02 AM
10	Electric sites and water spigot would be awesome. Pumping water is difficult. More horse trails.	9/8/2022 8:41 AM
11	Single track trails and to get away from shooting range and UTVs	9/8/2022 7:31 AM
12	need bathrooms first . Would love water and electric hook ups.	9/7/2022 6:19 AM
13	Adding a few more campsites could help or expanding daytime parking. I think it would be great to partner with a local saddle club create an obstacle course like the one they have in Middle Inlet or other question campgrounds in Wisconsin it could really draw people in.	9/6/2022 6:40 PM
14	Electric to sites, electric well pump, one way trails.	9/6/2022 5:59 PM
15	Electric plug in More picnic tables and fire rings	9/6/2022 4:04 PM
16	Need more campsites and add electric and water hook ups. Also need pens for horses. More trails and more single track trails.	9/6/2022 2:04 PM
17	Addition of corrals for horses and electric sites	9/5/2022 9:39 PM
18	Addition of electric sites and corral pens Single track trails	9/5/2022 6:07 PM



# Q41 What type of water enthusiast are you?(Choose one.)

ANSWER CHOICES	RESPO	NSES
Not at all. (I'm not interested in water recreation at all, not even with friends.)	1.94%	20
Casual user. (I like to use the water, but only do so occasionally.)	25.02%	258
Enthusiastic. (I access or go on the water regularly in summer, and I might occasionally access the ice in winter.)	52.18%	538
Avid. (I am always on the water or ice every chance I get.)	20.85%	215
TOTAL		1,031



ANSWER C	HOICES	RESPONSES	
Canoe / Kayak / Row boat		76.72%	791
Boating / wa	ter sport (motorized)	65.76%	678
Swimming		64.60%	666
Aestheticall	y (shore use, walking or sitting along the water)	60.52%	624
Fishing (mo	tor boat use)	52.28%	539
Fishing (shore use or non-motorized winter use)		45.88%	473
Ice fishing (	walking or driving on ice; car, ATV, or snowmobile, etc.)	31.04%	320
Snowmobiling / ATVing on the ice, etc.		29.78%	307
Other (pleas	e specify)	9.12%	94
Total Respo	Total Respondents: 1,031		
#	OTHER (PLEASE SPECIFY)	DATE	
1	Paddle boarding	10/3/2022 10:00 AM	Л

2	skiing and snowshoeing on lake in winter	10/3/2022 9:59 AM
3	Wake board boats should NOT be allowed on any lakes!	10/3/2022 9:58 AM
4	Snowshoes	10/2/2022 4:58 PM
5	Snowshoeing	10/1/2022 9:53 AM
6	Snow Shoe & Cross Country Skiing	10/1/2022 8:23 AM
7	snowshoeing on lake ice	10/1/2022 4:08 AM
8	sailing	9/30/2022 10:39 AM
9	Snowshoeing on lake in winter	9/30/2022 6:05 AM
10	Ice skating, cross country skiing	9/29/2022 11:07 PM
11	photography of birds and animals	9/29/2022 7:51 PM
12	Snowshoe/XC ski on lakes	9/29/2022 1:53 PM
13	ice skating	9/29/2022 12:26 PM
14	sailing	9/29/2022 11:10 AM
15	Sailing	9/28/2022 8:28 PM
16	Sailing	9/28/2022 8:06 PM
17	Water quality testing	9/27/2022 9:49 AM
18	Swim	9/26/2022 6:42 PM
19	water skiing	9/25/2022 1:27 PM
20	lead historic trips for the Manitowish Waters Historical Society, North Lakeland Discovery Center, and other groups	9/25/2022 7:48 AM
21	Cross country skiing	9/25/2022 1:45 AM
22	Listen to loons and listen to the quiet	9/24/2022 9:23 PM
23	ice skating	9/24/2022 7:43 PM
24	Skiing or snow showing on lake	9/24/2022 7:32 PM
25	Ohm ice riding	9/23/2022 7:24 AM
26	Snowshoeing on the lakes	9/21/2022 6:35 PM
27	Hiking/xcing in good ice years	9/21/2022 2:55 PM
28	snowshoeing, cross country skiing	9/21/2022 7:48 AM
29	snowshoeing, paddle boarding	9/20/2022 8:02 PM
30	Skiing	9/20/2022 4:25 PM
31	X-country skiing on the ice	9/20/2022 1:11 PM
32	Walk the ice, fly kites on the ice	9/20/2022 11:49 AM
33	Sailing	9/20/2022 11:29 AM
34	Snowshoeing & cross country skiing on our lake & others	9/20/2022 10:28 AM
35	Snowshoeing	9/20/2022 9:41 AM
36	Snowshoe, xc. Skiing	9/20/2022 9:33 AM
37	Sailing	9/20/2022 9:24 AM
38	sailing	9/20/2022 8:53 AM
39	wildlife viewing from boat.	9/20/2022 7:59 AM

40	Ice skating	9/20/2022 7:26 AM
41	Ice skating	9/20/2022 1:32 AM
42	Photography, particularly of birds, animals, sunsets, storms, people using these locations, and dog exercising.	9/19/2022 11:31 PM
43	Sailing	9/19/2022 9:43 PM
44	River canoe fishing	9/19/2022 9:30 PM
45	Sailing	9/19/2022 8:39 PM
46	meditatively	9/19/2022 8:35 PM
47	stand up paddle	9/19/2022 1:42 PM
48	Cross country skiing	9/19/2022 12:48 PM
49	Stand Up Paddle Yoga	9/18/2022 9:25 PM
50	cross country skiing and skating on the ice	9/18/2022 6:55 PM
51	Walking and cross country skiing	9/18/2022 11:24 AM
52	snowshoeing	9/18/2022 6:58 AM
53	Standup paddle boarding	9/17/2022 9:48 PM
54	Snowshoeing and skiing	9/17/2022 8:33 PM
55	Ice skating and walking in winter	9/17/2022 6:42 PM
56	scuba diving	9/17/2022 5:18 PM
57	Fishing	9/17/2022 4:47 PM
58	Use the water to get to restaurants	9/17/2022 10:28 AM
59	Snorkeling	9/17/2022 7:42 AM
60	hiking and skiing on frozen lakes	9/16/2022 9:20 PM
61	Fishing non-internal combustion motor lakes	9/16/2022 8:27 PM
62	Xc skiing in the winter	9/16/2022 1:19 PM
63	Sailing	9/16/2022 12:56 PM
64	NEVER have put a motorized vehicle on the lakes too dangerous for us!	9/16/2022 11:35 AM
65	Paddle board	9/16/2022 11:27 AM
66	Cross-country skiing and snow shoeing on lake ice in winter	9/16/2022 10:11 AM
67	Windsurfing/sailing	9/16/2022 8:41 AM
68	Cross country skiing on ice	9/16/2022 8:22 AM
69	I love to watch the wildlife by the water	9/15/2022 9:27 PM
70	Paddleboard, snorkeling, pond hockey	9/15/2022 10:55 AM
71	Bring with grandkids	9/14/2022 3:28 PM
72	Paddle boarding, boating to dispersed campsites	9/12/2022 1:33 PM
73	Pontoon boating	9/12/2022 7:29 AM
74	pontoon boating	9/10/2022 1:22 PM
75	Teaching and playing with grandchildren	9/8/2022 2:34 PM
76	taking the horse drink and play in.	9/8/2022 9:32 AM

77	Snorkeling	9/7/2022 4:24 PM
78	No r	9/7/2022 11:08 AM
79	Paddle boarding	9/6/2022 9:47 PM
80	snowshoeing	9/6/2022 7:36 PM
81	Fishing non-motorized from canoe and kayak	9/6/2022 4:23 PM
82	Waterskiing, paddleboarding	9/6/2022 1:41 PM
83	Stock fish	9/6/2022 12:07 PM
84	Pontooning	9/6/2022 7:40 AM
85	Snowshoeing	9/5/2022 8:15 AM
86	Winter biking on the lake and cross country skiingcounrty	9/2/2022 10:27 PM
87	Bird watching	9/2/2022 3:56 PM
88	Snowshoeing and cross country skiing	9/2/2022 3:06 PM
89	Tv	9/2/2022 2:47 PM
90	dog swimming	9/2/2022 2:43 PM
91	Scuba Diving	9/2/2022 2:16 PM
92	Kick sledding	9/2/2022 10:50 AM
93	Ice Skating	9/2/2022 9:04 AM
94	ice skate	9/1/2022 11:03 PM

# Q43 What public boat landings or water access improvements are needed in Vilas County?(Please identify locations and improvements needed.)

Answered: 323 Skipped: 793

#	RESPONSES	DATE
1	Kentuck, 7 mile,	10/3/2022 9:58 AM
2	Birch Lake	10/3/2022 7:04 AM
3	Eagle lake launch needs better ramp, 2 would be nice. Clean up trees over hanging launch and parking lot. Overflow lot should have an entrance, and separate exit. This would aid in parking trailers and utilize space better. Disorganized on busy days. A walkway to launch downside hill. Cars should have a parking spot; they sometime use trailer spots.	10/2/2022 9:58 PM
4	Oxbow's boat landing had some issues, don't know if it was fixed.	10/2/2022 3:41 PM
5	Bathrooms accessible at all boat launches.	10/2/2022 10:04 AM
6	Bathrooms at all boat launches	10/2/2022 9:56 AM
7	None	10/1/2022 11:05 PM
8	Less crowded	10/1/2022 6:36 PM
9	Eagle lake	10/1/2022 5:37 PM
10	Suggestion: updated signage regarding invasive species	10/1/2022 5:26 PM
11	We could use a better boat ramp on the Eagle Chain Near Burnt Rollays Dam.	10/1/2022 3:10 PM
12	Anvil Lake boat launch with the higher water levels.	10/1/2022 10:56 AM
13	Docks at ALL public access even if campground is closed	10/1/2022 8:26 AM
14	Deerskin Lake; larger & longer pier to aid with launching boats	10/1/2022 8:23 AM
15	DK	9/30/2022 10:57 AM
16	None	9/30/2022 10:40 AM
17	Crab Lake boat landing	9/30/2022 10:26 AM
18	The Papoose Lake boat landing needs work. Every time I put my boat in the trolling motor hits the trailer. It's probably dredged out too much due to people power loading.	9/30/2022 10:22 AM
19	Annebelle, Presque Isle, Clear Lake all have very very shallow grade that makes launch and take out difficult.	9/30/2022 9:46 AM
20	None I know of	9/30/2022 8:04 AM
21	Little Spider Lake's landing has been damaged by power loading.	9/29/2022 11:32 PM
22	I think they are already excellent! Please maintain them	9/29/2022 5:58 PM
23	Crab lake Boatlanding	9/29/2022 5:12 PM
24	Ours is nice. Oxbow Lake/PI	9/29/2022 4:49 PM
25	The ones I use are good.	9/29/2022 2:06 PM
26	Better parking for canoe/kayak launch areas at H/K	9/29/2022 1:53 PM
27	More signs about keeping boats clean. Signs to indicate what ecological threats are present in a lake, such as spiny fleas Better signs for wakes, such as distance from shore, no wake lakes Better signs for loon safety	9/29/2022 11:33 AM

28	none	9/29/2022 11:10 AM
29	There are enough!	9/29/2022 6:47 AM
30	The landing at Wild Rice Lake in Manitowish Waters needs to be re-graded. The base beyond the concrete is uneven.	9/28/2022 9:38 PM
31	Public ramp on West end of high lake needed. Road at day lake landing needs graded due to gravel washout.	9/28/2022 9:29 PM
32	I live in Manitowish Waters. Maybe more opportunities for the public to launch boats on the chain other than Rest Lake.	9/28/2022 9:25 PM
33	Some landings in Northern Highland State Forest need to be updated (round Lk, Trout Lk, Clear Lk, Little John, Muskie,	9/28/2022 9:22 PM
34	Better docks throughout the county eg at the South Trout Lake and Big St. Germain boat landings.	9/28/2022 8:28 PM
35	North / south turtle Lk boat landing needs improvement.	9/27/2022 6:19 PM
36	Fishing piers	9/27/2022 5:42 PM
37	None that I would use	9/27/2022 2:31 PM
38	crystal lake used to be awesome when it was clear of weeds around the shore and you could walk around it on the sand. That lake surrounding needs to be cleaned up so it is sandy again	9/27/2022 2:30 PM
39	Little Saint - piers, better signage, shallow rocks near ends of piers, wider access road	9/27/2022 11:02 AM
40	None that I am aware of.	9/27/2022 9:49 AM
41	Landings should be more protective of our native aquatic flora and fauna	9/26/2022 8:41 PM
42	Found Lake	9/26/2022 8:29 PM
43	Nothing I am aware of at the moment	9/26/2022 4:06 PM
44	None	9/26/2022 3:45 PM
45	Crab lake landing	9/26/2022 8:06 AM
46	Cranberry needs pier	9/26/2022 6:03 AM
47	None	9/25/2022 7:09 PM
48	I am happy with the facilities that I use	9/25/2022 4:56 PM
49	Round Lake	9/25/2022 4:01 PM
50	Rest Lake boat landing on Manitowish Chain is dangerous when water ski show or fireworks are going on	9/25/2022 3:32 PM
51	Access is already good. I haven't noticed areas with undeveloped public land opportunity, but I'm sure there is some. I'd need to study that to answer this question.	9/25/2022 3:10 PM
52	more clean boats clean waters inspections	9/25/2022 8:32 AM
53	Existing boat landings should be well maintained. Two landings needing help are Dead Pike and Ike Walton lakes. I would suggest CAUTION when adding too many boat landings on remote lakes or large chain of lakes. The remote lakes need to stay non motorized and some large chain of lakes are overwhelmed in peak season. Safety and environmental impacts need to be considered. Larger rafts of boats on sandbars, crowded waterways and boating activity beyond the supervision of law enforcement are real concerns that can be impacted by boat landing access.	9/25/2022 7:48 AM
54	South Turtle boat landing	9/24/2022 8:27 PM
55	Would like to see portage trails between lakes	9/24/2022 7:41 PM
56	More information about invasive species. Boats that cannot empty their bladders should n ot be allowed on vilas county I;akes	9/24/2022 7:10 PM

57	Found lake	9/24/2022 1:50 PM
58	Canoe access at Eagle Lake County park.	9/24/2022 11:46 AM
59	Porta-potties at boat ramps would be a nice convenience.	9/24/2022 10:28 AM
60	None	9/23/2022 10:06 PM
61	None	9/23/2022 11:16 AM
62	Big lake needs a better landing as does Palmer Lake	9/23/2022 9:01 AM
63	Forest Lake, high water leaves landing in accessible.	9/22/2022 10:15 PM
64	Flatten south trout Deepen channel Island lake	9/22/2022 3:46 PM
65	South trout lake	9/22/2022 3:32 PM
66	Fishtrap Lake - paved boat landing.	9/22/2022 1:53 PM
67	Parking	9/22/2022 1:26 PM
68	Manitowish chain needs more public landings	9/22/2022 9:51 AM
69	Wisconsin river	9/22/2022 8:47 AM
70	Update All of Them.	9/22/2022 8:04 AM
71	Have only used Oxbow's and that seems fine.	9/22/2022 5:10 AM
72	None	9/21/2022 9:37 PM
73	Black Oak Lake landing road is in awful condition. Also need a screen of trees to reduce noise from HWY B. And, the buoys were poorly place this year and only one if now left this is a danger.	9/21/2022 7:22 PM
74	More public landings beaches on the chain	9/21/2022 6:35 PM
75	Not sure	9/21/2022 6:33 PM
76	Keep access as is.	9/21/2022 4:03 PM
77	Jute lake road to boat landing is very rutted out. Landing works.	9/21/2022 3:45 PM
78	Boot Lake boat launch	9/21/2022 2:35 PM
79	We may have too many accesses making it hard to control spread of invasives.	9/21/2022 2:12 PM
80	lost lake	9/21/2022 1:34 PM
81	Courtesy docks should be in place on all launch locations for motorized boats.	9/21/2022 10:05 AM
82	The boat ramp at Lost Lake in St. Germain needs to be repaired/improved. Trailer falls into a massive hole when you back in. Need a nice concrete ramp that extends down into the water.	9/21/2022 8:14 AM
83	Horsehead lake launch needs improvement. Armour lake needs a boat launch.	9/21/2022 6:53 AM
84	Addition of rest rooms	9/21/2022 12:10 AM
85	Big St Germain	9/20/2022 9:49 PM
86	??	9/20/2022 8:58 PM
87	Signs at the boat landings for protecting loons: get the led out and maintain safe distance	9/20/2022 8:30 PM
88	In general, boat ramps need to be extended, due to low lake water levels.	9/20/2022 8:15 PM
89	At Buckatabon as my boat landing and lake owner, signage re: milfoil, loon protection and fishing updates for limits or catch and release	9/20/2022 7:26 PM
90	Fishing docks for kids.	9/20/2022 6:02 PM
91	Adequate facilities exist	9/20/2022 5:29 PM
92	NO MORE	9/20/2022 5:22 PM

93	None, prefer to see boat landings deteriorate, so less wake boats or motor boats can access	9/20/2022 4:10 PM
94	Lakota Landing on N Twin could be better. The strewn bricks they laid a few years ago do not stay in place for leveling a boat. The work done on Big Lake landing on Cisco Chain should be the standard- that is fabulous	9/20/2022 3:04 PM
95	Crab lake	9/20/2022 2:27 PM
96	No opinion	9/20/2022 1:11 PM
97	More portable restrooms at the boat landings. Wider roads to the landings. Deepening some of the more shallow landings.	9/20/2022 11:59 AM
98	Lt. St. Germain boat landing. The road has extensive pot holes.	9/20/2022 11:49 AM
99	Prevent wake surf boating on small lakes. Dangerous to others and damaging to environment	9/20/2022 11:29 AM
100	Please Do NOT widen the channel from LK content to big saint! I do not want contents weeds to filter into the big lake, one way traffic keeps people safe keeps speeds down is big enough for a pontoon and traffic flow is never more than a few minutes	9/20/2022 11:29 AM
101	More landing on Lac Du Flambeau area lakes.	9/20/2022 10:19 AM
102	More landings on Manitowish chain	9/20/2022 10:13 AM
103	Adequate parking and restroom facilities	9/20/2022 10:04 AM
104	none	9/20/2022 9:42 AM
105	None	9/20/2022 9:24 AM
106	none	9/20/2022 8:53 AM
107	Lost lake	9/20/2022 8:42 AM
108	Maintenance of landings. Restrooms would be nice.	9/20/2022 8:16 AM
109	restrict wake surfing on the lakes; danger to kayakers, fishermen and damages the shoreline	9/20/2022 8:12 AM
110	Boulder Lake	9/20/2022 8:02 AM
111	motor size or electric only limitations for lakes under 125 acres.	9/20/2022 7:59 AM
112	None	9/20/2022 7:45 AM
113	I think we have enough.	9/20/2022 7:26 AM
114	Long Lake access needs attention	9/20/2022 7:19 AM
115	Directions and supplies to clean boats and trailers to keep invasives from spreading.	9/20/2022 6:25 AM
116	Launch on Plum Lake	9/20/2022 4:22 AM
117	Continue protection from invasive species	9/20/2022 2:44 AM
118	Better signage regarding regulationbut best of all is enforcement of lake safety rules which is terribly lacking. I estimate only 10% of boaters are scofflawsand repeat offenders. Enforcement on the Water is virtually non existent but with larger, faster, deeper hulled boats there is also more silt displacement, more forceful waves, significant irresponsible driving of motored water craft.	9/19/2022 11:31 PM
119	Fix both plum lake ramps	9/19/2022 10:40 PM
120	Not familiar with boat landings in the area.	9/19/2022 10:26 PM
121	Effective limits to spread of invasive species	9/19/2022 10:05 PM
122	Palmer Lake Boat Landing is difficult, at best.	9/19/2022 9:54 PM
123	Presque Isle Lake boat landings need to be upgraded	9/19/2022 9:48 PM
124	Handicap access, carry in canoe & kayak access, fishing piers.	9/19/2022 9:19 PM
125	More monitors for invasive species. Porta potties	9/19/2022 9:17 PM

126	None that I can think.	9/19/2022 9:10 PM
127	Plum Lake now has unstable cracked granite. Please replace it Laura Lake needs work	9/19/2022 8:57 PM
128		9/19/2022 8:42 PM
129	Continue to keep the lakes as clean and pristine as possible	9/19/2022 8:39 PM
130	None	9/19/2022 8:36 PM
131	none	9/19/2022 8:35 PM
132	Presque isle lake s boat landing	9/19/2022 8:33 PM
133	None for me	9/19/2022 8:18 PM
134	Don't know.	9/19/2022 4:33 PM
135	North Twin boat landings need attention to accommodate more boats	9/19/2022 4:18 PM
	A better pier at Eagle Lake landing	9/19/2022 3:54 PM
136		
137	Lakota landing on north twin needs ramp repairs.	9/19/2022 10:22 AM
138	possibly more canoe routes/access and canoe camping sites. Although I enjoy what is available	9/19/2022 9:55 AM
139	Public boat landing on Big St. Germain Lake should be on the other side of the lake. Very windy/choppy location and can be dangerous.	9/19/2022 9:42 AM
140	Bathrooms	9/19/2022 9:25 AM
L41	Little St.Germain, blacktop has washouts and a pothole by the pier.	9/19/2022 8:25 AM
L42	Deeper launch and longer pier on Lost Lake.	9/19/2022 8:09 AM
L43	Spectacle lake boat landing needs update and improvements	9/19/2022 7:01 AM
144	Plum Lake needs help.	9/19/2022 2:31 AM
145	Hwy G Wisconsin River canoe/kayak launch is so muddy that it's unusable! A simple tethered small floating dock (?) would allow us to launch our kayaks without trudging in knee-deep muck.	9/18/2022 9:47 PM
146	More river access with parking and launch points for canoes/kayaks & paddle boards.	9/18/2022 9:25 PM
L47	2 boat ramps at eagle lake	9/18/2022 7:40 PM
L48	Boat landing by the airport needs the dock installed. And the ramp needs work!	9/18/2022 7:22 PM
L49	Eagle river	9/18/2022 6:48 PM
150	Big Saint Germain	9/18/2022 6:29 PM
151	Posting of Vilas County courtesy code at all boat landings. Prior to 10:00 A.M. and after 6:00 P.M. is quiet time.	9/18/2022 5:09 PM
152	Boat landing improvements - Stella Lake, Musky Lake, Allequash Lk, Mann Lk, Erickson Lk, Ross Lk, Salsich Lk, Razorback Lk Create better access points for ice fishing - keeping the landings clear of snow and allowing access and parking for safe ice fishing	9/18/2022 4:32 PM
153	Largerturnaround areas	9/18/2022 3:58 PM
.54	Little St. Germain landing. Road going down to boat launch has huge pot holes in it!	9/18/2022 3:32 PM
155	None	9/18/2022 2:19 PM
156	Not applicable to me but I can't get past this comment box	9/18/2022 11:50 AM
157	Lost Lake	9/18/2022 11:49 AM
158	Public boat docking on SW side of Little Saint Germain so that boats can access Kathy's ice cream shop, coffee shop, Mobil gas station and Pub and Prime. Would really add value to lake owners.	9/18/2022 11:24 AM

159	The several sites I'm familiar with seem adequate to me.	9/18/2022 10:53 AM
160	Continue to maintain what is already provided	9/18/2022 10:32 AM
161	Tell the DNR to maintain their landings!	9/18/2022 9:41 AM
162	Crab Lake boat launch	9/18/2022 9:12 AM
163	St germain needs a town park on the water	9/18/2022 9:09 AM
164	North Twin Lake Lakota Rd landing is terrible. Many times this year our boat trailer has gotten caught on a cement brick in the water.	9/18/2022 8:19 AM
165	Little St. Germain Boat Landing is in need of repair.	9/18/2022 8:12 AM
166	l issues	9/18/2022 8:10 AM
167	Na	9/18/2022 8:06 AM
168	No additional boat landings	9/18/2022 7:49 AM
169	Longerc season ( Earlier/later dock install/removal) Improved maintenance (painted lines, fill potholes) More parking Etiquette postings	9/18/2022 7:42 AM
170	No opinion	9/18/2022 7:08 AM
171	Little St Germain lake boat launch needs upgrades	9/18/2022 6:58 AM
172	Boat landing on Lost Lake is too shallow and uneven	9/18/2022 5:08 AM
173	Little Saint has too many rocks and is very steep	9/17/2022 11:05 PM
174	Launch on big st. Germain lake is in a very windy location.	9/17/2022 10:56 PM
175	Day use parks, beaches(like e silver lake beach and thanks for swim lessons and life guards	9/17/2022 9:48 PM
176	none	9/17/2022 9:10 PM
177	Big St Germain boat launch	9/17/2022 8:58 PM
178	Big muskalunge landing is horrible! Huge pile of rocks in landing and can't get boats off trailer. Needs larger rock in it and smaller rock removed.	9/17/2022 8:50 PM
179	Little Saint germain pot holes need repair	9/17/2022 8:45 PM
180	I feel existing facilities are adequate	9/17/2022 8:17 PM
181	For the most part it seems boat landing and water access is sufficient for my purposes.	9/17/2022 7:47 PM
182	Clearance of deadfall on canoe routes, more kayak launch facilities.?	9/17/2022 6:36 PM
183	Install I-Lid system at Little Saint Germain public landing.	9/17/2022 6:08 PM
184	Better landing at Little St. Germain	9/17/2022 5:43 PM
185	Leave the launches alone. There are already enough boats on the lake and unimproved landings keeps bait traffic off at least some of the lakes	9/17/2022 5:39 PM
186	Boot Lake landing needs to be improved	9/17/2022 5:36 PM
187	North Trout landing is too shallow.	9/17/2022 5:18 PM
188	Pleased with what we use.	9/17/2022 5:07 PM
189	Little Saint Germain lake boat landing Need a second location	9/17/2022 4:58 PM
190	I have no idea.	9/17/2022 4:48 PM
191	Crab, Diamond	9/17/2022 4:48 PM
192	Little arb ramp	9/17/2022 4:47 PM
193	Braywood	9/17/2022 3:28 PM
194	Checking for milfoil at all landings	9/17/2022 2:37 PM

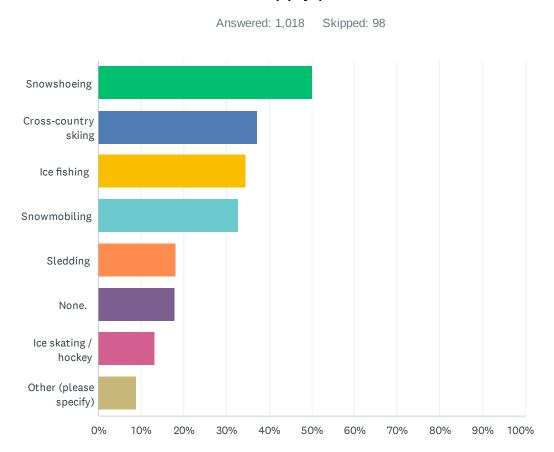
195	Bathroom facilities	9/17/2022 10:28 AM
196	Better historical and welcoming signage at landings integrated with etiquette and environmental signs in a FRIENDLY way!	9/17/2022 7:42 AM
197	none	9/16/2022 9:20 PM
198	The ones I use are fine for paddling craft	9/16/2022 8:27 PM
199	Lac vieux desert west	9/16/2022 7:13 PM
200	West Shore Lac View Desert	9/16/2022 6:37 PM
201	Papoose Lake boat landing needs some improvement, has a dip which makes it hard to pull out a pontoon.	9/16/2022 6:27 PM
202	Boulder Lake, Boulder Junction; Palmer Lake; Little John	9/16/2022 4:44 PM
203	Sites appear good.	9/16/2022 4:34 PM
204	Access to Tamarack and Rainbow lakes in Winchester from hwy W	9/16/2022 4:29 PM
205	Pioneer Lake: parking Pier improvement Lakota landing Big Twin	9/16/2022 3:44 PM
206	More, larger parking especially for boat trailers. Improved bathrooms	9/16/2022 2:38 PM
207	The ones I go to are in pretty good shape	9/16/2022 1:30 PM
208	The National Forest Campground beach on West Shore Road on Lac Vieux Desert.	9/16/2022 1:13 PM
209	LaKota boat launch on North Twin and South Twin boat launce are too shallow	9/16/2022 12:29 PM
210	Smokey Lake Boat landing needs major work	9/16/2022 12:24 PM
211	None	9/16/2022 12:14 PM
212	Not sure	9/16/2022 12:07 PM
213	Since the pandemic, we have stayed on our lake system & have not gone to any public landings. However, the biggest problem was always the one guy who parked his rig & blocked access to the boat ramp or the turn around BOAT LANDING ETIQUETTE NEEDS TO BE TAUGHT & RESPECTED!! Awareness about invasive species seems to be getting through but still surprised how many people do not clean off their motors, etc when leaving the lake.	9/16/2022 11:35 AM
214	?	9/16/2022 11:27 AM
215	More protection against invasive species	9/16/2022 11:05 AM
216	Years ago bathrooms were removed from boat landings. This made fishing trips difficult then, and more so as I have aged.	9/16/2022 10:17 AM
217	Canoe kayak friendly landing areas with fewer rocks and concrete	9/16/2022 10:17 AM
218	Handicap access and clean bathrooms.	9/16/2022 9:47 AM
219	Parking increase, and general maintenance of ramps	9/16/2022 8:41 AM
220	Hwy 17 and 70 landing	9/16/2022 8:35 AM
221	port-a-jons	9/16/2022 8:13 AM
222	Ramp improvements	9/16/2022 8:10 AM
223	Little St Germain Lake	9/15/2022 9:27 PM
224	All with circle drive	9/15/2022 12:31 PM
225	more stream and river put-in sites for non-motorized boats; e.g. the northern section of the Wisconsin River.	9/15/2022 11:13 AM
226	?	9/15/2022 9:01 AM
227	The upper Eagle trailer parking is a mess. People do not know how to park which wastes the space. Big rocks are positioned wrong to efficiently allow parking there. Come watch on a busy	9/14/2022 4:03 PM

	summer Saturday to see what I mean.	
228	Keep up cranberry island for casual boaters and picnicking	9/14/2022 3:28 PM
229	Meta lake lanch. Much to tight	9/14/2022 11:51 AM
230	Revise no-wake buoy locations on Eagle River to protect property at river bends	9/14/2022 11:09 AM
231	Braywood is always in need of help	9/14/2022 10:58 AM
232	Better kayak access	9/14/2022 1:09 AM
233	Fair grounds and t docks	9/13/2022 10:24 AM
234	none	9/13/2022 9:53 AM
235	Unknown	9/12/2022 7:00 PM
236	kayak launch off of Rangeline road	9/12/2022 3:12 PM
237	Cranberry lake boat (Meta Lake Rd.) access needs to be hardened/paved.	9/12/2022 1:33 PM
238	North Twin	9/12/2022 12:31 PM
239	Not sure.	9/12/2022 8:35 AM
240	Hunter Lake Boat Landing	9/11/2022 8:15 PM
241	No comment	9/11/2022 7:12 PM
242	See question #6	9/11/2022 6:46 PM
243	They are fine	9/11/2022 6:12 PM
244	I would love to see a boat slip rental program put in place.	9/11/2022 4:53 PM
245	Boat launch on Lower Nine Mile Lake needs improvement. I am sure there are others that need upgrades or improvement.	9/11/2022 1:39 PM
246	More landing support. Only a handful places. We also desperately need another boat gas station on the chain. You have only 2 options and they are at opposite ends of the ER chain.	9/10/2022 1:01 PM
247	Eagle Lake Landing and T Docks Boat landing, really need two launches and there isn't enough parking at T Docks	9/10/2022 11:34 AM
248	Docks make a boat landing way more useable	9/10/2022 11:33 AM
249	Better parking at Eagle Lake	9/10/2022 11:03 AM
250	Not applicable	9/10/2022 10:47 AM
251	Not aware of any.	9/10/2022 10:41 AM
252	Cranberry Lake boat ram needs work	9/10/2022 10:16 AM
253	Eagle Lake boat landing should have the dock in to at least October 15th	9/10/2022 9:15 AM
254	Rest room development for sure. Sorely lacking. Have to go to the UP or are sometimes limited on which lake we can fish with current system.	9/10/2022 8:27 AM
255	Maintenance	9/9/2022 1:19 PM
256	Improved in water docking	9/9/2022 7:29 AM
257	Either plow out the over flow parking lot at Eagle Lake landing, or prohibit parking of snowmobile enclosed trailers at the landing. They park the extended enclosed trailers on the landing road which leaves very little room for vehicles to park for snow / ice excursions.	9/8/2022 8:14 PM
258	The North Twin boat landing off of CTH K needs major upgrades, it does not reflect well the	9/8/2022 2:07 PM
	lake , the town, or the county !!!!	
259	Tamarack Flowage, plum lake	9/8/2022 12:23 PM

261	Encourage more snorkeling. Many more paddling trails and boat landing to access them	9/7/2022 4:24 PM
262	None whatsoever. Our Chain of Lakes is now unpleasantly overcrowded. It makes no sense when people who choose to live in or move to the Northwoods then work for further development. We are bordering on becoming the next Wisconsin Dells, if we're not there already. I just don't understand why we'd want to spoil the treasure we have in Vilas County by constantly pushing for more development, more tourism, more overcrowding.	9/7/2022 12:58 PM
263	None	9/7/2022 11:08 AM
264	The park at Highway G and Adams Road could use some help. For canoeing/kayaking, to get in the water you're often up to your ankles in sticky, smelly mud. A load of stone or some added concrete would help immensely.	9/7/2022 8:32 AM
265	Carpenter Lake	9/7/2022 8:27 AM
266	Access to chain of lakes	9/6/2022 9:47 PM
267	Signage to help with traffic flow	9/6/2022 8:51 PM
268	None	9/6/2022 8:31 PM
269	more kayak/canoe friendly boat landings with lower docks.	9/6/2022 7:36 PM
270	Most I use are good	9/6/2022 7:10 PM
271	More docks, parking and patrolling. I have property next o a boat launch and I am constantly dealing with trespassing, littering and the rude behavior at late and early times. Boat launches are just that boat launches. They are not picnic areas, swimming areas or areas to take your dogs swimming.	9/6/2022 6:47 PM
272	I am fairly happy with the boat landings in water access I think County does a good job of managing them.	9/6/2022 6:42 PM
273	We use the T docks on Yellow Birch and they are really good.	9/6/2022 4:49 PM
274	Improved piers and restroom facilities.	9/6/2022 4:23 PM
275	Not sure where landings are	9/6/2022 4:05 PM
276	Anvil Lake landing	9/6/2022 3:54 PM
277	Garbage cans	9/6/2022 1:32 PM
278	Little St Germain launch (asphalt in poor condition leading to the ramp)	9/6/2022 1:08 PM
279	More parking	9/6/2022 12:46 PM
280	None Stock some fish	9/6/2022 12:07 PM
281	Hard to say, we only stay at torch annually with our kayak. Water access there is perfect for us	9/6/2022 11:56 AM
282	longer or better piers Start charging for all launches	9/6/2022 11:05 AM
283	Landing by old Heckels needs to have better under water ramp	9/6/2022 10:45 AM
284	Eagle lake ramp needs to be expanded to include another ramp.	9/6/2022 7:52 AM
285	none	9/6/2022 7:13 AM
286	None	9/6/2022 7:07 AM
287	Eagle lake boat landing parking lot	9/6/2022 6:49 AM
288	Smoky Lake launch	9/6/2022 6:21 AM
289	Longer pier at Long Lake boat launch in Phelps.	9/6/2022 6:21 AM
290	LVD campground landing	9/6/2022 6:05 AM
291	N/a	9/5/2022 7:38 PM
292	Phelps	9/5/2022 7:21 PM

000		
293	Phelps	9/5/2022 12:58 PM
294	South Turtle Lake, Winchester North Turtle Lake, Winchester Noseeum Lake, Winchester	9/5/2022 12:39 PM
295	Hunter lake boat launch needs more traction	9/5/2022 9:53 AM
296	Pier at Torch Lake, expanded swimming area. love the no motors	9/5/2022 8:15 AM
297	Better landing on Stormy lake	9/4/2022 7:36 AM
298	always go with others that have the boat	9/3/2022 2:32 PM
299	Deep Lake access and lot. Lake of the Hills, lot, piers & path. Snipe lot, pads, & pier. Pickeral lot & pier. Muskelunge lot, &pier. Tamarack lot & pier.	9/3/2022 2:17 PM
300	parking	9/3/2022 12:41 PM
301	None	9/3/2022 11:02 AM
302	I like to paddle rivers and creeks. More access points with parking would be nice	9/2/2022 10:27 PM
303	Boat launch at Braywood is difficult to turn around with a longer boat.	9/2/2022 10:16 PM
304	Torch lake	9/2/2022 7:57 PM
305	??	9/2/2022 5:19 PM
306	NA	9/2/2022 4:49 PM
307	They have been fine	9/2/2022 3:56 PM
308	None.	9/2/2022 3:47 PM
309	Fewer	9/2/2022 3:00 PM
310	I believe there are plenty already plenty of public boat landings and water access.	9/2/2022 2:43 PM
311	Improved boat docks, and parking areas for trailers	9/2/2022 2:17 PM
312	I have no comments	9/2/2022 1:28 PM
313	Buckatobin needs better access and larger parking area	9/2/2022 12:45 PM
314	The ramp next to Your Boat Club should be improved	9/2/2022 11:00 AM
315	HWY 70 / 17 ramp	9/2/2022 10:59 AM
316	I'm sure there are some, but I don't know the specifics.	9/2/2022 10:50 AM
317	Boat landing on Island Lake Manitowish Waters. The landing is off of Island Lake Rd and the road is absolutely TERRIBLE to even take a kayak trailer down. Understanding there is no dock, the road needs to be kept up.	9/2/2022 9:04 AM
318	Crab Lake launch needs some tender care	9/2/2022 8:13 AM
319	their all pretty nice now	9/1/2022 11:03 PM
320	They are fine	8/31/2022 6:15 PM
321	Many of the boat landings need additional repair. Those who power load should be fined. I fish Boot Lake often and the landing requires work.	8/30/2022 11:05 AM
322	all are in need of repair, improvement or expanding (Eagle). Very dated and not appealing in the least.	8/29/2022 3:39 PM
323	Lake of the hills	8/29/2022 2:44 PM

## Q44 What winter recreation activities do you participate in?(Choose all that apply.)



ANSWER CHOICES	RESPONSES	
Snowshoeing	50.00%	509
Cross-country skiing	37.23%	379
Ice fishing	34.48%	351
Snowmobiling	32.91%	335
Sledding	18.07%	184
None.	17.98%	183
Ice skating / hockey	13.26%	135
Other (please specify)	8.94%	91
Total Respondents: 1,018		

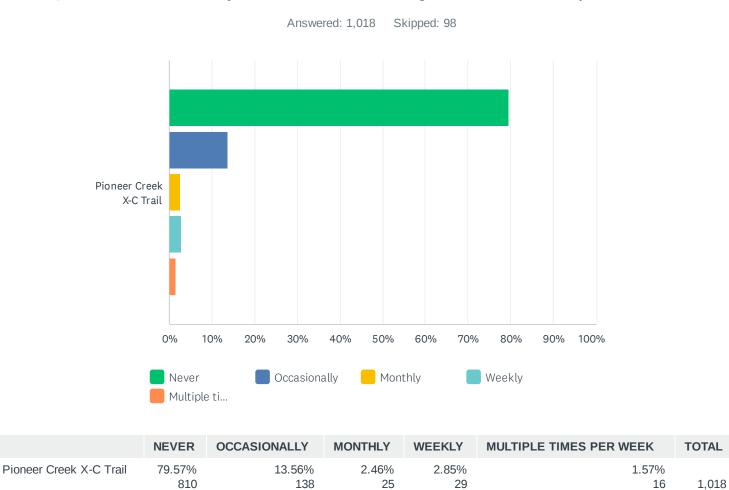
#	OTHER (PLEASE SPECIFY)	DATE
1	winter camping	10/3/2022 10:15 AM
2	fat biking	10/3/2022 10:01 AM
3	walking	10/1/2022 3:44 PM

4	Downhill skiing	10/1/2022 9:02 AM
5	Snowboarding	9/30/2022 10:57 AM
6	Hiking	9/29/2022 11:33 PM
7	Woods walking/hiking	9/29/2022 4:49 PM
8	Downhill skiing in area	9/29/2022 1:55 PM
9	down hill skiing	9/29/2022 11:27 AM
10	Downhill skiing	9/28/2022 8:31 PM
11	Hiking, depending on snow depth	9/25/2022 11:28 PM
12	hunting, research, leading trips	9/25/2022 7:50 AM
13	Fat tire biking	9/25/2022 1:46 AM
14	Walking	9/24/2022 9:26 PM
15	Hiking	9/24/2022 8:40 PM
16	walking on snowshoe trails	9/23/2022 6:02 PM
17	Ohm ice riding	9/23/2022 7:24 AM
18	Hiking	9/22/2022 7:50 PM
19	Downhill skiing, hiking (if lack of snow to ski)	9/22/2022 11:45 AM
20	walking	9/22/2022 10:38 AM
21	winter biking	9/22/2022 5:14 AM
22	Walking a dog	9/21/2022 9:06 PM
23	Enjoying the beautiful winter landscapes.	9/21/2022 4:03 PM
24	downhill skiing in Michigan	9/21/2022 3:46 PM
25	Hiking	9/20/2022 8:17 PM
26	Downhill skiing (Western UP)	9/20/2022 8:16 PM
27	hiking	9/20/2022 5:05 PM
28	Downhill Skiing	9/20/2022 5:03 PM
29	Walk the ice with our dogs	9/20/2022 11:50 AM
30	I enjoy winter hiking and walking	9/20/2022 11:31 AM
31	Downhill skiing	9/20/2022 9:51 AM
32	Birding, stargazing	9/20/2022 9:34 AM
33	walking	9/20/2022 9:05 AM
34	snowshoeing	9/20/2022 8:41 AM
35	winter photography of wildlife and scenic winter scenes.	9/19/2022 11:33 PM
36	Iceboating	9/19/2022 9:45 PM
37	Skiing	9/19/2022 9:11 PM
38	Hiking	9/19/2022 8:57 PM
39	Downhill skiing and fat biking	9/19/2022 8:36 PM
40	walking/hiking	9/19/2022 8:35 PM
41	fat tire biking	9/19/2022 1:43 PM

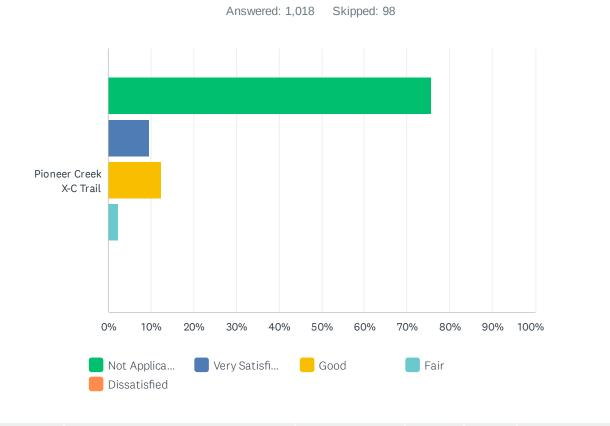
42	Walking. Might try cross country skiing and snowshoeing but as yet, have not.	9/19/2022 12:38 PM
43	Skiing	9/19/2022 8:18 AM
44	Events	9/18/2022 1:40 PM
45	fat tire biking	9/18/2022 1:38 PM
46	Walking trails like Anvil National Recreational trail	9/18/2022 12:46 PM
47	Winter hiking	9/18/2022 8:33 AM
48	Hiking quiet roads in winter	9/17/2022 8:18 PM
49	Downhill skiing	9/17/2022 7:42 PM
50	Walking	9/17/2022 6:43 PM
51	Nordic ice blading on lakes	9/17/2022 3:03 PM
52	Outdoor Festivals	9/17/2022 7:46 AM
53	hiking	9/16/2022 9:21 PM
54	Walking	9/16/2022 4:47 PM
55	Winter fat bike	9/16/2022 4:09 PM
56	Fat tire biking	9/16/2022 2:07 PM
57	Observing wildlife by tracking	9/16/2022 11:38 AM
58	Bird hunting	9/16/2022 9:34 AM
59	Hiking	9/16/2022 8:36 AM
60	downhill skiing	9/16/2022 8:18 AM
61	skijoring, dog sledding	9/15/2022 11:15 AM
62	Down hill skiing	9/14/2022 11:18 AM
63	Fat bike	9/11/2022 6:44 PM
64	fat tire biking	9/11/2022 12:39 PM
65	Winter fat biking	9/11/2022 12:04 PM
66	Walking	9/10/2022 11:34 AM
67	Downhill skiing (in the U.P.)	9/10/2022 8:17 AM
68	Horse riding until ski trails are groomed.	9/8/2022 6:36 PM
69	Fat biking	9/8/2022 12:24 PM
70	Skiing	9/8/2022 11:49 AM
71	skijoring and dogsledding	9/8/2022 10:42 AM
72	horse riding	9/7/2022 7:39 PM
73	hiking	9/7/2022 10:36 AM
74	Hiking	9/6/2022 9:26 PM
75	hiking	9/6/2022 7:37 PM
76	Cross country ski	9/6/2022 4:06 PM
77	Winter hiking	9/6/2022 1:41 PM
78	Snowboarding	9/6/2022 12:58 PM
79	Stock fish	9/6/2022 12:09 PM

80	Fat tire bicycle	9/5/2022 9:18 PM
81	Fat biking	9/5/2022 4:48 PM
82	Hiking, biking, winter frisbee golf,. Ojibwe " snake game on ice (fantastic game))	9/5/2022 8:20 AM
83	walking	9/3/2022 2:33 PM
84	Ohms	9/2/2022 5:12 PM
85	Outdoor events like races	9/2/2022 3:57 PM
86	Walking	9/2/2022 1:19 PM
87	Ice riding	9/2/2022 12:15 PM
88	Rv.	9/2/2022 12:02 PM
89	UTV	9/2/2022 11:49 AM
90	downhill skiing	9/2/2022 11:18 AM
91	Kick sledding	9/2/2022 10:50 AM

## Q45 How often do you use the following Winter Silent Sport Trails?



## Q46 Rate your overall satisfaction with the Winter Silent Sports Trails:



	NOT APPLICABLE (I DO NOT USE THIS.)	VERY SATISFIED	GOOD	FAIR	DISSATISFIED	TOTAL
Pioneer Creek X-C	75.64%	9.63%	12.28%	2.36%	0.10%	1,018
Trail	770	98	125	24	1	

# Q47 What improvements to Winter Silent Sport Trails would you like to see?(Identify a trail, then list improvements.)

Answered: 138 Skipped: 978

#	RESPONSES	DATE
1	Clear deadfalls	10/3/2022 9:59 AM
2	None	10/1/2022 11:05 PM
3	Signage.	10/1/2022 6:37 PM
4	I think they are pretty good	10/1/2022 8:15 AM
5	More trails. Consistent trail grooming	9/30/2022 1:33 PM
6	Keep it free of trash	9/30/2022 10:57 AM
7	None I know of	9/30/2022 8:04 AM
8	Raven is difficult because some parts of the xc-skiing trails are narrow with sharp turns at the bottom of hills.	9/29/2022 11:33 PM
9	More advertising of what opportunities are there	9/29/2022 7:52 PM
10	None. They are abundant and easily accessible	9/29/2022 5:59 PM
11	More snowshoe trails	9/29/2022 2:07 PM
12	I'm more familiar with trails in BJ and MW (ie- Escanaba, Win Man,)	9/29/2022 1:55 PM
13	Grooming	9/29/2022 1:29 PM
14	Too many XC trails have had noisy activities added near by. Cross country skiing is a silent sport. Hard to be that, when it is a trail adjacent to a snowmobile trail. Also, bike trails that cross country cross-country trails need to have better signs to indicate the need to stop and actually look for skier. Ban smelly and noisy SUVs and ATVs everywhere.	9/29/2022 11:40 AM
15	None	9/28/2022 9:26 PM
16	I would like more trails groomed and tracked. Also, I would like an easy site to see the snow conditions for all trails.	9/28/2022 8:31 PM
17	more awareness of them. I did not know about this trail and I will check it out! I have used other trails	9/28/2022 4:35 PM
18	Need more	9/27/2022 2:32 PM
19	More of them, better quality for vlassic and skating technique, with quality chalets dont need alot, just obe or two of quality	9/26/2022 8:43 PM
20	Love new trailers trail	9/26/2022 3:46 PM
21	Escanaba, Powell Rd, are fine	9/25/2022 7:10 PM
22	groom existing ski trails on public land	9/25/2022 8:34 AM
23	Create an app like the awesome Vilas Trails app for historic and cultural destinations	9/25/2022 7:50 AM
24	Escanaba ski trail. Widen in a few places. Beautiful area but some wild turns for cross country skiing	9/24/2022 9:26 PM
25	Powell Marsh trails	9/24/2022 8:52 PM
26	am not here in Winter	9/24/2022 8:28 PM
27	more trails in NW sector of the county	9/24/2022 8:11 PM

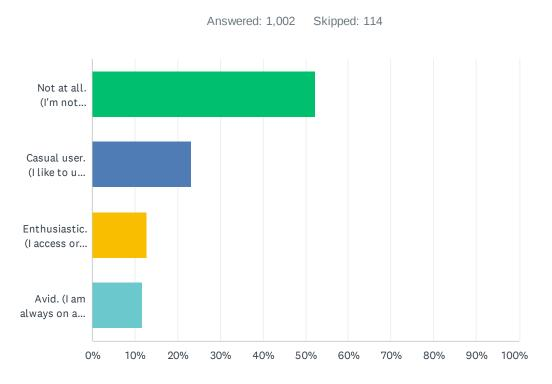
28	More ski trails	9/24/2022 7:42 PM
29	Groomed cross county trails	9/24/2022 7:33 PM
30	I use all the xc ski trails in Vilas county except Pioneer Creek! I havent heard of it. they are excellent!!	9/24/2022 7:11 PM
31	more of them	9/23/2022 6:02 PM
32	none	9/23/2022 11:17 AM
33	Snowshoeing trails USE SNOWSHOES ONLY to prevent boot holes on trails. If dogs allowed enforcement of leashes and clean up feces !!!	9/23/2022 9:42 AM
34	Expanded xc trails	9/22/2022 2:57 PM
35	Just more trails!	9/22/2022 2:08 PM
36	I may enjoy it. Just have not had the time.	9/22/2022 1:23 PM
37	Langley Trails - windfall clean up	9/22/2022 8:48 AM
38	A club should take responsibility for the trail.	9/22/2022 8:06 AM
39	More trails	9/22/2022 7:20 AM
40	more winter biking at all locations	9/22/2022 5:14 AM
41	Make certain to consider year round walkers. Cross country skiers complain about walkers I. Tracks while walkers are left with fewer walking options if all summer trails are groomed in winter.	9/21/2022 2:58 PM
42	walking winter trails	9/21/2022 2:56 PM
43	Addition of rest rooms	9/21/2022 12:11 AM
44	??	9/20/2022 8:59 PM
45	The trails are great.	9/20/2022 8:33 PM
46	I use win man, and they are great	9/20/2022 5:31 PM
47	Better signage at Razorback Ridges Trails. I have gotten misguided while out on the trails and I know others who have also gotten lost/misguided. The warming shelter at Razorback is very nice.	9/20/2022 5:29 PM
48	More xctry trails	9/20/2022 4:11 PM
49	More x-c ski options	9/20/2022 3:16 PM
50	I would add a Cross Country ski trail to the new Conover Phelps trail on Hwy K	9/20/2022 3:06 PM
51	More cross-country ski trails.	9/20/2022 1:59 PM
52	More info on them I didn't even know about the Pioneer Creek Trail!	9/20/2022 1:12 PM
53	I often use the WIN-MAN system and think it's just fine as is.	9/20/2022 8:56 AM
54	Snowshoe trails more	9/20/2022 8:43 AM
55	I like to snowshoe so hiking trails would suffice.	9/20/2022 8:21 AM
56	More county trails away from snowmobile noise. Non groomed snowshoe trails.	9/20/2022 8:02 AM
57	We have lots of great options near me in Boulder Junction/Manitowish Waters.	9/20/2022 7:27 AM
58	More groomed trails for xcountry skiing	9/20/2022 6:44 AM
59	More trails for novice as well as advanced users.	9/20/2022 6:26 AM
60	All trails-not motorized	9/20/2022 4:25 AM
61	More trails for xc skiing	9/20/2022 1:33 AM
62	Groom WinMan walking trails for cross country skiing	9/19/2022 8:54 PM

63	Ban atv from roads	9/19/2022 8:43 PM
64	More hiking trails seconding as fatbike trails	9/19/2022 8:36 PM
65	More x country trails	9/19/2022 8:33 PM
66	Grooming	9/19/2022 8:20 PM
67	The trail markings at Pioneer Creek are a little confusing.	9/19/2022 3:56 PM
68	Tara Lila snowshoe trails off Sundstein Road need to be better marked. More of the Tara Lila snowshoe trails should be ungroomed.	9/19/2022 1:24 PM
69	Bathrooms	9/19/2022 12:59 PM
70	More cross country ski trails	9/19/2022 12:50 PM
71	Area needs more groomed xc and fat bike trails	9/19/2022 10:23 AM
72	snow shoeing, more options on the eastern side of the county	9/19/2022 9:56 AM
73	Don't plow all snow from roads part of snowmobile routs.	9/18/2022 10:37 PM
74	more snowshow trails	9/18/2022 9:48 PM
75	You might consider a communication program telling people about the Vilas County assets. I consider myself fairly well informed, but have never heard of most of the locations mentioned in this survey.	9/18/2022 9:27 PM
76	A lighted cross country ski trail	9/18/2022 2:27 PM
77	None	9/18/2022 2:19 PM
78	more snowshoe trails that are double wide, not single track	9/18/2022 1:38 PM
79	I just classic style X-C ski so I appreciate tracks.	9/18/2022 10:57 AM
80	Continue to maintain as has been in the past	9/18/2022 10:33 AM
81	Better XC grooming	9/18/2022 7:34 AM
82	ER golf course- more frequent grooming and more signage	9/17/2022 9:50 PM
83	I generally use the Three Eagle Trail for snowshoeing and I don't believe any significant improvements are needed. Perhaps other municipal trails could use Three Eagle as guide for developing a successful trail.	9/17/2022 7:50 PM
84	More regular grooming	9/17/2022 6:37 PM
85	Sledding hill at Musky Mountain	9/17/2022 5:40 PM
86	County grooming	9/17/2022 5:39 PM
87	Promote snowshoeing in addition to cross country skiing as both should be enjoyed. Support snowmobiling because it is a huge economic driver for our area.	9/17/2022 7:46 AM
88	Groom Lumberjack Trail	9/16/2022 8:28 PM
89	More groomed CC ski trails. Dog sledding/ski jouring trails	9/16/2022 7:18 PM
90	Make them wide enough to snowplow easily and avoid sharp turns	9/16/2022 6:14 PM
91	Lighted Nordic ski trail, warming hut	9/16/2022 4:09 PM
92	More brush clearing.	9/16/2022 2:40 PM
93	Clear trails	9/16/2022 2:07 PM
94	Grooming	9/16/2022 12:58 PM
95	Not sure	9/16/2022 12:07 PM
96	Since the pandemic, we have not been using public trails.	9/16/2022 11:38 AM

97	I didn't know these parks existed or what they offered. I'd like to know more!	9/16/2022 10:19 AM
98	Not sure Good snow brings out hikers , dog walkers, snow shoes, traditional ski and skate ski And all of these kinda ruin the trail for the next style	9/16/2022 8:44 AM
99	Have more of them where there is a need (look at DNR holdings)! It appears the county has one- not enough.	9/15/2022 11:15 AM
100	Better grooming, more trails	9/15/2022 10:55 AM
101	Greater promotion of silent sports and less emphasis on snowmobiling.	9/15/2022 9:04 AM
102	More frequent grooming	9/14/2022 3:29 PM
103	None	9/14/2022 11:54 AM
104	Improve snowmobile trail routes to keep trails off roads	9/13/2022 2:08 PM
105	more groomed trail areas	9/12/2022 3:13 PM
106	More trails would be nice. It would be wonderful if Eagle River had a youth ski program similar to Minocqua and Rhinelander.	9/12/2022 1:38 PM
107	I generally use The Three Eagle Trail and related recretional areas for winter activities. If these types of recreational areas could be developed elsewhere in Vilas County that would be great.	9/12/2022 8:39 AM
108	None	9/12/2022 7:29 AM
109	No comment	9/11/2022 7:12 PM
110	Make them multi use	9/11/2022 6:13 PM
111	Dogs should be allowed as long as they are on leash.	9/11/2022 4:54 PM
112	I do not participate in many Winter sports, only snowmobile occasionally.	9/11/2022 1:40 PM
113	To have ientified/signed snowshoe trails would be the improvment	9/11/2022 11:14 AM
114	Na	9/10/2022 11:05 AM
115	Don't know of any.	9/10/2022 10:44 AM
116	A designated part of the Pioneer Creek Trail open to horses year round.	9/8/2022 6:36 PM
117	More groomed cross country and snow shoeing trails	9/8/2022 2:09 PM
118	Enclosed shelter.	9/8/2022 1:46 PM
119	More of them	9/8/2022 12:24 PM
120	more	9/8/2022 9:33 AM
121	none	9/7/2022 12:15 PM
122	Better plowing of parking areas.	9/7/2022 8:33 AM
123	And County does a great job	9/6/2022 6:42 PM
124	I have no improvements to suggest.	9/6/2022 4:24 PM
125	None Stock some dam fish Fishing is below average	9/6/2022 12:09 PM
126	We are not there in winter.	9/6/2022 11:56 AM
127	none	9/6/2022 7:14 AM
128	Just need more!	9/6/2022 6:06 AM
129	I'd like to see additional snowshoe only trails	9/5/2022 9:40 PM
130	more sledding hills and make them easier to find	9/5/2022 4:32 PM
131	Make them accessible to all Winter sport enthusiasts	9/5/2022 12:40 PM
132	Don't use them	9/5/2022 9:53 AM

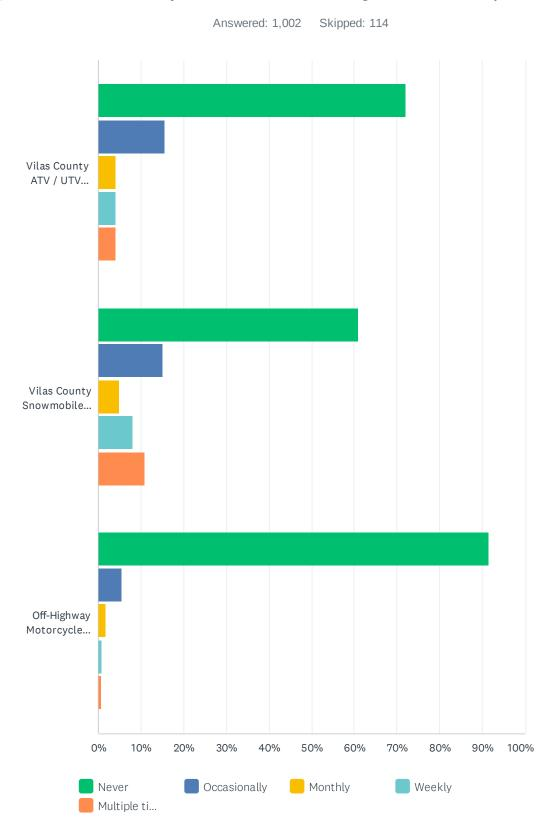
133	Haven't been on any in Vilas, but will this year.	9/5/2022 8:20 AM
134	warming hut w wood stove	9/1/2022 11:05 PM
135	More snowshoeing trails	8/31/2022 6:16 PM
136	Skate Skiing	8/31/2022 3:02 PM
137	I would like to see the parking lots plowed for many of the trails.	8/30/2022 11:06 AM
138	better signage	8/29/2022 3:40 PM

## Q48 What type of motorized vehicle (Snowmobile / ATV / UTV / Off-Highway Motorcycle) enthusiast are you?(Choose one.)



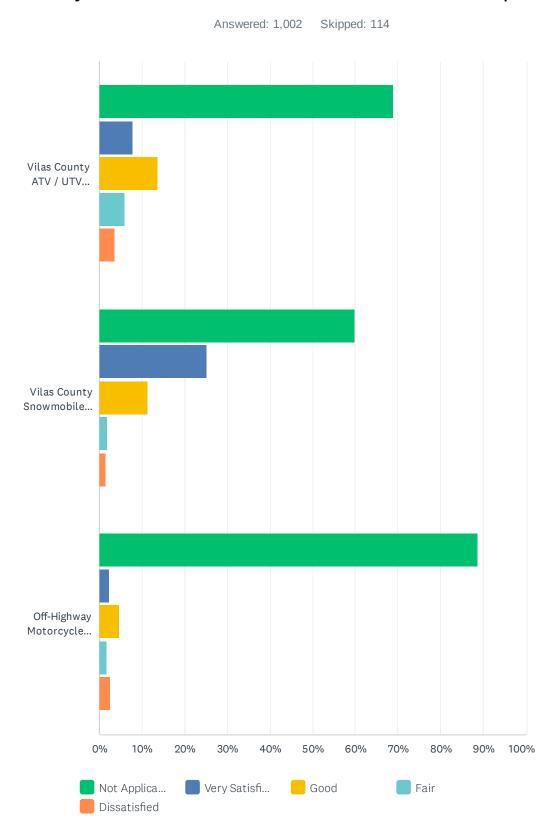
ANSWER CHOICES	RESPON	ISES
Not at all. (I'm not interested in motorized recreation at all, not even with friends.)	52.30%	524
Casual user. (I like to use motorized vehicles for fun, but only do so occasionally, OR only on my own land.)	23.15%	232
Enthusiastic. (I access or go on motorized routes and trails regularly in summer, and I might occasionally access the ice in winter.)	12.77%	128
Avid. (I am always on a motorized vehicle every chance I get - all year long.)	11.78%	118
TOTAL	:	1,002

## Q49 How often do you use the following Motorized Sport Trails?



	NEVER	OCCASIONALLY	MONTHLY	WEEKLY	MULTIPLE TIMES PER WEEK	TOTAL
Vilas County ATV / UTV Trails	72.12% 701	15.64% 152	4.12% 40	4.01% 39	4.12% 40	972
Vilas County Snowmobile Trails	61.05% 583	15.18% 145	4.92% 47	8.06% 77	10.79% 103	955
Off-Highway Motorcycle (OHM) trails	91.45% 824	5.55% 50	1.66% 15	0.78% 7	0.55% 5	901

### Q50 Rate your overall satisfaction with the Motorized Sports Trails:



	NOT APPLICABLE (I DO NOT USE THIS.)	VERY SATISFIED	GOOD	FAIR	DISSATISFIED	TOTAL
Vilas County ATV / UTV	68.85%	7.79%	13.63%	6.05%	3.69%	976
Trails	672	76	133	59	36	
Vilas County Snowmobile	59.98%	25.24%	11.30%	1.90%	1.58%	947
Trails	568	239	107	18	15	
Off-Highway Motorcycle	88.70%	2.44%	4.65%	1.66%	2.55%	903
(OHM) trails	801	22	42	15	23	

## Q51 What improvements to Motorized Sport Trails would you like to see? (Identify: ATV/UTV OR Snowmobile, OR Off-Highway Motorcycle then list improvements.)(Example: "ATV - [list improvement].)

Answered: 337 Skipped: 779

#	RESPONSES	DATE
1	Too many of them.(ATV and snowmobiles) They pollute and stink	10/3/2022 10:00 AM
2	Control growth. A lot of UTV causing noise and environmental damage and several safety issues at road crossings.	10/3/2022 7:05 AM
3	Snowmobile. The town and HI way depts should be more aware of the trails that are on a road. No need to plow right down to pavement, or clean side with a wing down. This harms and can overheat some snowmobiles. A bad route that goes down a road no one wants to ride on. Word travel's fast at water holes between riders. Pretty simple no riders down that trail, no revenue for town, or businesses.	10/2/2022 10:05 PM
4	none	10/2/2022 3:42 PM
5	I very much dislike ATV traffic and noise.	10/2/2022 10:28 AM
6	Actual enforcement of existing speed limits on ATV's and UTV's, also ticketing them when not on there own trails.	10/2/2022 9:43 AM
7	None	10/1/2022 11:07 PM
8	Too noisy and crowded. Rude users	10/1/2022 6:37 PM
9	Set a curfew. Trails should not be used after 10 pm	10/1/2022 8:28 AM
10	UTV trail to cross the bridge by Boat Sport Marina	10/1/2022 8:20 AM
11	Less is more. They are way too loud for our serene Northwoods.	10/1/2022 8:16 AM
12	increase ATV trail system around the town of Eagle River	10/1/2022 8:12 AM
13	Respect towns that do not want ATVs on there roads	10/1/2022 6:21 AM
14	ATVs should be banned.	9/30/2022 7:57 PM
15	Not allow ATV/UTV	9/30/2022 3:16 PM
16	Prevention of ATVs on roadways	9/30/2022 10:58 AM
17	More use of ATV/UTV in Vilas county. County and township roads	9/30/2022 10:40 AM
18	limit ATV/UTV access	9/30/2022 9:47 AM
19	None	9/30/2022 8:05 AM
20	Less road routes for snowmobiles	9/30/2022 8:03 AM
21	Keep them away from ski and snowshoe trails	9/29/2022 11:35 PM
22	ATVs and UTVs should NOT be allowed on county highways. If you allow them on the road where my home is located I will sell it. They already use it illegally and this must be enforced with fines! Vilas County is special because we don't allow them everywhere. Please continue that and keep one place on Earth with some peace and quiet. That's what drew me here	9/29/2022 6:03 PM
23	No ATVs!	9/29/2022 5:14 PM
24	None needed	9/29/2022 1:31 PM
25	Keep them away from bike trails and hiking trails. Also keep them away from cross country trails. Require snowmobile's and ATVs that don't stink and aren't loud.	9/29/2022 11:41 AM

26	Snowmobiles only! No ATV's!	9/29/2022 6:49 AM
27	None - I do not think Vilas Cty should have motorized vehicle trails.	9/28/2022 10:35 PM
28	Put atvs utvs and off road vehicles in a dedicated preserve and keep them out of the rest of the woods and roads.	9/28/2022 9:34 PM
29	None	9/28/2022 9:27 PM
30	Keep them out of Vilas Co	9/28/2022 9:23 PM
31	Do not spend money on this!	9/28/2022 8:32 PM
32	I would want very strict regulations on use of ATVs and UTVs to prevent spread of invasive weeds, erosion and noise pollution.	9/28/2022 4:37 PM
33	open up more roads to be able to get to trails or even being able to drive atv to other lakes when ice fishing.	9/28/2022 3:40 PM
34	Remove the alignment of motorized trails with silent sports trails; they are NOT compatible.	9/27/2022 7:44 PM
35	ATV's more trails and routes so you can get all around Vilas Co and connected to Michigan trail system	9/27/2022 6:25 PM
36	ATV/UTV: User of ATV/UTV trails create dust which impairs use of adjacent county highways and town roads. The dust and noise from county ATV/UTV trails negatively impact adjacent or nearly bicycling and hiking trails, Plumes of dust affect visibility and breathing when ATVs or UTVs pass by. I try to avoid bicycling and hiking on trails adjacent to ATV/UTV trails.	9/27/2022 6:01 PM
37	Limit number of trails	9/27/2022 2:33 PM
38	Unique ATV trails - they do NOT mix with other sports or roads!!	9/27/2022 12:33 PM
39	Id love to see them used less and discouraged. I avoid places with ATV/UTV usage when doing other activities.	9/27/2022 11:56 AM
40	Snowmobile - Many of the historical snowmobile trails have now turned into developed roads that are now plowed in the winter. Any effort to build a trail off of the plowed section or new trails that are not plowed is a major improvement.	9/27/2022 10:30 AM
41	i would like to see improved accessibility to the ATV / UTV trail system and improved accessibility from the trail system to local establishments.	9/26/2022 7:38 PM
42	Respect for land owners property.	9/26/2022 3:48 PM
43	None	9/26/2022 10:31 AM
44	UTV- could use more trail riding rather than the streets and better directions on which ones are open to summer riding.	9/26/2022 9:51 AM
45	More consistent grooming near Boulder Junction and Presque Isle	9/25/2022 8:03 PM
46	Do not want to see added ATV/UTV use in Vilas Co.	9/25/2022 7:11 PM
47	None. I am not a fan of motorized sport trails.	9/25/2022 5:37 PM
48	No more of these	9/25/2022 3:12 PM
49	ATV more connectivity into communities such as Sayner	9/25/2022 1:31 PM
50	keep them to a minimum! Off the roads!	9/25/2022 7:36 AM
51	None	9/25/2022 7:26 AM
52	No ATV use should be allowed due to environmental damage	9/25/2022 12:43 AM
53	None. I would not like to see them increased, expanded or invested in.	9/25/2022 12:27 AM
54	less resource wasting polluting activities	9/24/2022 10:05 PM
55	Would rather not see ATVs on public land	9/24/2022 9:30 PM
56	None	9/24/2022 8:54 PM

57	Eliminate all	9/24/2022 8:41 PM
58	don't like this sport, to noise and smelly	9/24/2022 8:14 PM
59	We need to keep ATV's OUT of towns that do not want them!	9/24/2022 7:12 PM
60	Atv opening more trails maintenance on all trails	9/24/2022 1:52 PM
61	Better ATV/UTV access east & west (Hwy 70 west of St Germain)	9/24/2022 8:02 AM
62	Keep them out of the county	9/23/2022 10:08 PM
63	less of them!	9/23/2022 6:03 PM
64	Need county help grading trails between ATV and snowmobile seasons. ATV clubs leave trails in terrible condition.	9/23/2022 10:52 AM
65	Please protect our Northwoods!	9/23/2022 9:44 AM
66	ATV- More off road trails opened accross whole county like Iron, Florence, Price Etc Counties	9/23/2022 9:04 AM
67	Deemphasize. I prefer quiet.	9/23/2022 8:16 AM
68	More ohm trails	9/23/2022 7:25 AM
69	Greater access throughout Vilas all of county.	9/22/2022 3:51 PM
70	Husband says make them wider!	9/22/2022 1:28 PM
71	Don't add more!	9/22/2022 1:03 PM
72	open up additional opportunities	9/22/2022 9:53 AM
73	I would like to see a Snowmobile trail that would allow travel along Highway G particularly the portion to get to Hwy 45 intersection to go north or south from that point.	9/22/2022 8:46 AM
74	None.	9/22/2022 8:27 AM
75	Close them or invest in gravel. Current trails were put on unsustainable soils.	9/22/2022 8:08 AM
76	Delete and defund	9/22/2022 7:21 AM
77	stop using roads more dirt trails	9/22/2022 5:15 AM
78	None	9/21/2022 9:39 PM
79	Less road riding where possible	9/21/2022 7:42 PM
80	ATV UTV in the west part of the county	9/21/2022 6:37 PM
81	None	9/21/2022 6:36 PM
82	need designated ATV trails	9/21/2022 5:13 PM
83	wider snowmobile trails	9/21/2022 4:58 PM
84	None	9/21/2022 4:04 PM
85	The less the better! It detracts from silent sports as they are anything but silent - particularly ATVs that spew dust and gravel on bike trails, interfere with roads and spread invasive plants.	9/21/2022 3:01 PM
86	In Western VC I do not want to see ATV/UTV trails or routes.	9/21/2022 2:16 PM
87	better marking of snowmobile trails	9/21/2022 1:36 PM
88	OHM - more access and trails needed. Should be allowed on the same paths/areas as the $UTVs$	9/21/2022 8:52 AM
89	None	9/21/2022 6:10 AM
90	Snowmobile - more markings to identify location	9/21/2022 12:13 AM
91	??	9/20/2022 9:01 PM
92	Don't let ATV or UTV share a trail with bicycles.	9/20/2022 8:34 PM

93	Overused - need to be widened for increased traffic	9/20/2022 8:19 PM
94	None	9/20/2022 8:04 PM
95	Eliminate ATV/UTV on county & town roads. It is so dangerous.	9/20/2022 7:42 PM
96	Please don't add any more	9/20/2022 5:31 PM
97	Limit noise pollution	9/20/2022 5:24 PM
98	I do not want to see any ATVs on County roads especially near Presque Isle. It is too dangerous.	9/20/2022 3:53 PM
99	Get rid of them	9/20/2022 2:16 PM
100	Atv - groom trails more often	9/20/2022 1:46 PM
101	winter fat tire. More groomed trails	9/20/2022 12:02 PM
102	Snowmobile trails need more frequent grooming, very rough ride, almost not enjoyable, ATV trails are mostly on the road, not fun, i can drive my car on the road why would i want to drive my ATV need more wooded trails with hills and scenery	9/20/2022 11:34 AM
103	Less development & encourage of these activities as there are already plenty and we need spaces without them for those who prefer quiet.	9/20/2022 10:32 AM
104	Snowmobile- frequent grooming of trails	9/20/2022 10:09 AM
105	ATV - stop forcing trails on us in presque isle. we do not want them, they serve no useful purpose.	9/20/2022 9:45 AM
106	They are EVERYWHERE! Do not think we need more.	9/20/2022 9:35 AM
107	eradication	9/20/2022 9:00 AM
108	More trails	9/20/2022 8:44 AM
109	none. Vilas County is one of the few places that doesn't have motor sports everywhere. Keep it to a minimum and NIMBY.	9/20/2022 8:40 AM
110	Limit horsepower and enforced noise reduction.	9/20/2022 8:03 AM
111	More Grooming	9/20/2022 7:47 AM
112	Atv remove and or prevent interaction between atv and bicycle trails. Allowing atvs to cross the bike trail I'm st Germain has made a very unpleasant riding experience there.	9/20/2022 7:47 AM
113	All trails-less usage, activity and access	9/20/2022 4:28 AM
114	ATV - limit and/or remove them	9/20/2022 2:49 AM
115	More signage and physical boundaries should be erected to prevent snowmobiles from boondocking off trail near private property.	9/20/2022 1:37 AM
116	Mufflers that actually significantly reduce the loud, obnoxious racket. Get the "trails" away from occupied housing. Stop off trail destructive driving or right adjacent to roadways. Enforcement of violations to keep roadway traffic safer for road traffic.	9/19/2022 11:39 PM
117	I would like to see less of them and am totally against utv atv access to public roads.	9/19/2022 10:43 PM
118	Don't allow ATVs on any public land	9/19/2022 8:59 PM
119	Ban use on roadways	9/19/2022 8:55 PM
120	Dna	9/19/2022 8:44 PM
121	Another trail to reduce crowding on Trail 6	9/19/2022 8:44 PM
122	More of them, near Presque Isle	9/19/2022 8:43 PM
123	Eliminate	9/19/2022 8:39 PM
124	Snowmobile. You are here. A marker showing my location on posted maps. Atv trails throughout Vilas county. This is for personal fun and to help businesses in Vilas county.	9/19/2022 8:37 PM

125	none. Please get rid of them in all the north woods	9/19/2022 8:36 PM
126	limit use because if noise, pollution, and adverse effects on other forms of winter recreation	9/19/2022 8:33 PM
127	None	9/19/2022 8:21 PM
128	Utv- more trails better access to attractions such as restaurants	9/19/2022 6:50 PM
129	Just sold our snowmobiles since we are around little time in winter	9/19/2022 4:20 PM
130	They are fine to me.	9/19/2022 3:57 PM
131	We need more ATV/UTV trails	9/19/2022 2:51 PM
132	Actual off rode trails for ATV/UTV	9/19/2022 1:54 PM
133	ATV/UTV - keep these vehicles off the county roads. This is very dangerous, especially around blind curves & hills.	9/19/2022 1:27 PM
134	None - get rid of atv trails	9/19/2022 1:06 PM
135	Fewer of these trails	9/19/2022 12:51 PM
136	More atv trails	9/19/2022 10:46 AM
137	None. Abundant trails	9/19/2022 10:24 AM
138	Would like to see fewer.	9/19/2022 10:03 AM
139	I hate ATV/UTV's	9/19/2022 8:47 AM
140	snowmobile trail improvement coming in from the west into Eagle River	9/19/2022 8:23 AM
141	Atv, more trails, connect the towns	9/19/2022 7:04 AM
142	Leave snow on roads that are part of snowmobile routes	9/18/2022 10:38 PM
143	ATV - provide a way to get from the Eagle River Trackside area across/along 45 north to the northeast.	9/18/2022 9:56 PM
144	Grooming of ATV trails	9/18/2022 8:52 PM
145	Less black top roads	9/18/2022 7:42 PM
146	ATV/UTV ROUTES EXTENDED TO INCLUDE USAGE FROM 70 WEST INTO TOWN AND ACCESS TO BUCKSHOTS NORTH.	9/18/2022 6:15 PM
147	snowmobile-wider and smother	9/18/2022 4:45 PM
148	More trails that could connect Sayner/Star Lake to Saint Germain	9/18/2022 3:47 PM
149	ATV more trails	9/18/2022 3:33 PM
150	Eliminate ATVs	9/18/2022 2:20 PM
151	ATV more direction on signs	9/18/2022 1:43 PM
152	I would like no expansion of motorized trails.	9/18/2022 1:42 PM
153	more regulations of ATV/UTV. They really get away with breaking the rules	9/18/2022 1:39 PM
154	Snow plows should leave more snow on the shoulders so snowmobilers do not end up on dirt when they use sections of the road to access the trails or that connect the trails.	9/18/2022 12:50 PM
155	ATV/UTV trail from Juve Road to Big St Germain lake could use some grooming along with UTV trail from south side of Hwy 70 to Birchwood Road which takes you behind the main park area.	9/18/2022 11:28 AM
156	More ATV/UTV trails	9/18/2022 11:17 AM
157	Snowmobile - cutting diagonally across Hwy 70 at the Wisconsin River bridge has always been a safety concern for me.	9/18/2022 11:01 AM
158	No changes necessary	9/18/2022 10:33 AM

159	NO ATV's !!!	9/18/2022 9:44 AM
160	ATV-Keep them far away from silent sport trails. Taking a peaceful bike ride that is disrupted by a dust/dirt stirring ATV is not pleasant.	9/18/2022 9:30 AM
161	Access to other towns/areas and downtown.	9/18/2022 9:25 AM
162	Please no ATV's force on us	9/18/2022 9:15 AM
163	Try to keep tourist speed down	9/18/2022 9:11 AM
164	ATV/UTV A trail or route is needed to connect Chain O Lakes road to the trails on the west side of highway 45.	9/18/2022 8:48 AM
165	Straighten some snowmobile trails	9/18/2022 8:15 AM
166	None	9/18/2022 8:12 AM
167	More in general	9/18/2022 8:07 AM
168	No opinion	9/18/2022 7:09 AM
169	ATV - More off the road trails	9/17/2022 10:46 PM
170	Please listen to the public users opinion polls and keep ATV/UTV out of our silent sports areas	9/17/2022 10:28 PM
171	Stop using roads- pollution of air and grounds- smell and noise is awful	9/17/2022 9:53 PM
172	Too bad Vilas County is not a silent sport only anymore	9/17/2022 9:00 PM
173	Atv-more trails, less road and more gravelon trails, water run offs created, grooming, etc. to keep smooth	9/17/2022 8:53 PM
174	All communities get access to ATVs/ Utv. Not just certain towns	9/17/2022 8:49 PM
175	Atv. More trails	9/17/2022 8:49 PM
176	None.	9/17/2022 8:34 PM
177	Have St. Germain open up town roads to ATVs year-round.	9/17/2022 8:31 PM
178	Atv in Sayner	9/17/2022 8:18 PM
179	No Atv trails	9/17/2022 7:41 PM
180	Atv- keep them off the roads!!! They drive wherever they want speed and drink put them on their own trails	9/17/2022 7:20 PM
181	Consider closing ALL/UTV trails	9/17/2022 6:45 PM
182	Eliminate the ATV trails or at least make these clubs groom the trails they destroy in the summer	9/17/2022 5:42 PM
183	ATV-better connections to businesses & more trails less blacktop.	9/17/2022 5:40 PM
184	Be careful expanding ATV / UTV trails. They really damage forest roads. Also, you can't hunt these trails (see Deep Lake Rd) during the fall because of ATV traffic	9/17/2022 5:40 PM
185	ATV/UTV trails here are made for gramma's. No challenge at all. And as soon as anything exciting happens (rut, mud, rocks), it gets graveled over.	9/17/2022 5:22 PM
186	Add more trails.	9/17/2022 4:50 PM
187	Allow ATV/UTV use year round	9/17/2022 4:49 PM
188	Atv connecting trails	9/17/2022 4:49 PM
189	None do not need anymore ATV trails	9/17/2022 2:39 PM
190	ATV- more trails	9/17/2022 10:33 AM
191	Keep ATV off county roads	9/17/2022 8:27 AM
192	Connect western Vilas County Roads for ATV/UTV use with The rest of the county and Iron County and the UP.	9/17/2022 7:51 AM

193	ATV/UTV activity is incompatible with the natural setting and the preservation of our most valuable shared resources. Trails should be restricted to private lands where the property owners are OK with this land use and should not be permitted or supported on public lands.	9/16/2022 9:24 PM
194	Eliminate ATV's in townships that don't want them.	9/16/2022 8:29 PM
195	Atv	9/16/2022 6:38 PM
196	I am opposed to any expansion of motorized sports trails. Keep the forest quiet! We	9/16/2022 6:15 PM
197	Against ATVs	9/16/2022 5:26 PM
198	Stop them!	9/16/2022 5:18 PM
199	I would like to see ATV/UTV trails removed from County land and County roads	9/16/2022 4:48 PM
200	UTV/ATV only on trails NOT on town or county roads	9/16/2022 4:28 PM
201	snowmobile one way trails	9/16/2022 2:41 PM
202	More motorcycle trails or tracks	9/16/2022 2:08 PM
203	ATV- Improve existing trails for those that use them. Do not add trails in townships that do not want them.	9/16/2022 1:34 PM
204	Less ATVs - they spread invasive species and are loud when windows are open	9/16/2022 1:20 PM
205	Eliminate ATV/UTV entirely	9/16/2022 12:17 PM
206	Please keep them away from the bike paths. They are not compatible.	9/16/2022 12:08 PM
207	Will NOT support any business that promotes ATV/UTVs we recently took a week to camp & AVOIDED any campground or establishment that advertised to ATV/UTV we had a HORRIBLE experience with those folks & NEVER want a repeat.	9/16/2022 11:41 AM
208	I walk on the snow mobile trails, as do many others. It would be good to acknowledge that shared access in this survey.	9/16/2022 11:31 AM
209	ATV - More trails. Less highways and roads.	9/16/2022 11:29 AM
210	ATV - keep them OFF THE TRAILS AND ROADS	9/16/2022 11:06 AM
211	Not interested it motorized sports. They tend to detract from the activities I enjoy. Don't like the noise, smell and dust created by ATVs/UTVs	9/16/2022 10:24 AM
212	Keep ATV/UTVs out of Vilas County. They will ruin the environment and the silent sport tourism!!!!	9/16/2022 9:58 AM
213	No need to add atv trails. There are enough for those that like to ATV. Vilas County has something for everyone. Make sure you respect the communities that do not want or need atv trails.	9/16/2022 9:50 AM
214	Stop the push to put ATV trails in all towns in Vilas County. They are beneficial in some towns and detrimental in others.	9/16/2022 9:08 AM
215	Stop expanding them!	9/16/2022 8:37 AM
216	We do not want ATV/UTV Trails	9/16/2022 8:20 AM
217	The snowmobile trails are all right. We do not want ATV/UTV trails.	9/16/2022 8:19 AM
218	More signs	9/15/2022 9:31 PM
219	Snowmobile - replace road routes with actual trails Utv - replace road routes with woods trails	9/15/2022 8:02 PM
220	Keep UTV's on trails and NOT ON PUBLIC ROADS. HAZARDOUS AND NOT SUITED.	9/15/2022 11:16 AM
221	Would like to see less motorized sport trails. They are loud and disruptive to almost all other users.	9/15/2022 10:56 AM
222	Improve trail markers! Too easy to get lost & potentially trespass. Grade the trails, too much washboard.	9/14/2022 9:43 PM

223 Snowmobile road trails are snowplowed right down to the blacktop providing nowhere for the sleds to ride. (specifically, Town Hall Rd north of Eagle River, and Deer View Ln, also N of ER) This is a huge problem. Either leave a narrow strip of snow on the blacktop near the edge, or create a trail off the blacktop. Last year I burned thru 2 sets of carbides due to this as I need to travel these road to get to real trails.

9/14/2022 4:11 PM

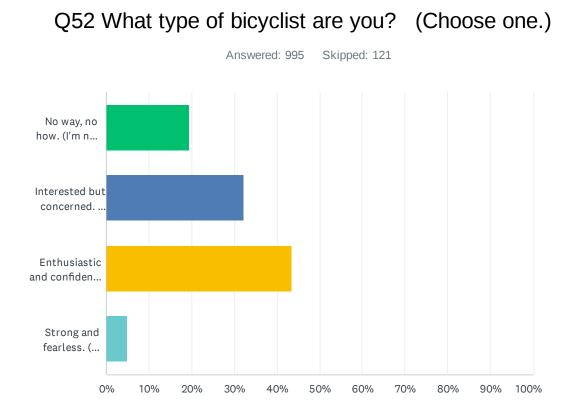
	to travel these road to get to real trails.	
224	Too noisy and smell of fuel for me	9/14/2022 3:30 PM
225	No improvement, leave it wild !	9/14/2022 11:58 AM
226	Grade atv trails more often.	9/14/2022 11:08 AM
227	More ATV trails	9/14/2022 10:59 AM
228	Don't force this activity on communities that don't want them	9/14/2022 1:13 AM
229	More atv trails needed	9/13/2022 9:23 PM
230	ATV - Need more off road trails. Do not like riding ATVs on the paved road. Gravel roads OK. Snowmobile - Needs to be more work to remove road sections of trails, and if they MUST be on the road, keep plow drivers from scraping the road dry.	9/13/2022 2:11 PM
231	More ATV trails would be nice. I like what you have but more miles would be treat.	9/12/2022 8:30 PM
232	Increase enforcement of existing regulations regarding speed and noise. Strive to limit the impact of motorized recreation on landowners or other recreationists. For example, if ATV's were quieter and I didn't hear them while I try to enjoy a quiet moment on my dock, I'd be less opposed to them. Address the dust that ATV's kick up as the ride along the HWY into Eagle River and into town. It makes our town feel dirty and rundown. Vilas county should place far less emphasis on motorized recreation. This subset of users has an outsized voice in the county and too much influence on the Rec and Lands committee.	9/12/2022 1:49 PM
233	snowmobile trails need more connecting trails to spread out traffic. also wider and straighter will make better use of available snow and easier to maintain/groom	9/12/2022 9:30 AM
234	none	9/12/2022 8:40 AM
235	None	9/11/2022 10:45 PM
236	Snowmobile - Trail along Highway G Connecting farm field trail to trail going to downtown Eagle River	9/11/2022 8:18 PM
237	Snowmobile- more trails to keep off roads or else instruct highway crews to NOT plow roads to the ditch!	9/11/2022 7:15 PM
238	Ohm, excellent system! It's a rare gem in Wisconsin but if you want to be an ohm destination it needs expansion. Opening atv trails to ohm allows mixed groups of atv/ohm families to ride together and easily increases miles for ohm who like wider trails. Ds and adv routes increase off-road miles with atv trail access. Free and easy to change access.	9/11/2022 6:50 PM
239	trail straighten/widening	9/11/2022 6:49 PM
40	Just more of alk	9/11/2022 6:14 PM
41	Better trail directions or signage.	9/11/2022 1:41 PM
242	ATV- move to trails off Highways	9/11/2022 12:40 PM
243	Not to add more where they are not wanted would be an improvement. Have the choice in Q17 as "No way no how"!	9/11/2022 11:18 AM
244	Would like to see some OHM trails east of eagle river	9/11/2022 9:02 AM
245	Too many trails for these sports diminishes the silence, air quality and peacefulness of the up north experience. Lets start giving more to the beauty and quiet of the north.	9/10/2022 5:28 PM
246	Elimnate or restrict	9/10/2022 1:23 PM
247	ATV- more off road trails and easier to access. From carpenter lake area can't get to trails north of 45 without a trailer	9/10/2022 11:40 AM
248	Na	9/10/2022 11:06 AM

woods.woods.51.0None9/10/2022 10:45 AM52.1Allowing Jeeps to use the utv trails too9/10/2022 29:50 AM52.2Snownobile rail access from Trail 1 to Eagle Lake boat landing Trail9/10/2022 8:22 AM53.5Great access from Trail 1 to Eagle Lake boat landing Trail9/10/2022 8:22 AM54.6Snownobile - road crossings9/10/2022 8:22 AM55.7get rid of them - not what we moved here for9/10/2022 8:22 AM56.7Create more ATV trails9/10/2022 8:12 AM57.7Courty wide access to ATV/ UV9/9/2022 9:51 PM58.8Maintenance more off highway trails9/8/2022 1:23 PM59.6Get them off roadways and into the forest9/8/2022 1:22 FM60.7Get them off roadways and into the forest9/8/2022 10:49 AM61.8ATV- a connection to downtown eagle river so we don't have to trailer over to Holiday and unload.9/8/2022 10:49 AM62.8ATV- a connection to downtown eagle river so we don't have to trailer over to Holiday and unload.9/7/2022 9:12 PM63.8ATV trail access on hwy ds9/7/2022 10:49 AM64.0Open more trails9/7/2022 9:12 PM65.1Td like to see the ATVers do more invasive weed control and help control invasive plants on their trails.9/7/2022 2:22 PM65.1Td like to see the ATVers do more invasive weed control and help control invasive plants on their trails.9/7/2022 2:22 PM66.1OHM - just more trails.9/7/2022 1:01 PM67.2Expand the OHM trails, separate from UTV routes with decent maps	249	Utv better access from west chain o lakes rd to eagle river	9/10/2022 10:57 AM
S2Allowing Jeeps to use the utv trails too9/10/2022 9:50 AMS3Snowmobile trail access from Trail 1 to Eagle Lake boat landing Trail9/10/2022 9:20 AMS4Snowmobile - road crossings9/10/2022 8:32 AMS5get tid of them - not what we moved here for9/10/2022 8:23 AMS6Create more ATV trails9/10/2022 8:23 AMS7County wide access to ATV/ UV9/9/2022 9:21 PMS6Maintenance more off highway trails9/9/2022 1:23 PMS9More snowmobile trails9/8/2022 1:23 PMS9More snowmobile trails9/8/2022 1:23 PMS6Get them off roadways and into the forest9/8/2022 1:23 PMS61ATV- a connection to downtown eagle river so we don't have to trailer over to Holiday and unload.9/8/2022 1:23 PMS62The overall improvement is there needs to be tighter regulations on everyone using these motorized vehicles. People who don't have driver's licenses or ability to get them shouldn't be altowed to operate the other motorized vehicles three trists obestopic9/7/2022 5:41 PMS63ATV trail access on these types of motorized conveyance or in charge of anything motorized9/7/2022 5:29 PMS75I'd like to see the ATVers do more invasive weed control and help control invasive plants on their trails.9/7/2022 1:21 PMS64OHM - just more trail.9/7/2022 1:21 PMS75More trails and would be nice if they were groomed. Snowmobile more frequent9/7/2022 1:21 PMS76ATV need more drival would be nice if they were groomed. Snowmobile more frequent9/7/2022 1:22 PMS77 <td>250</td> <td></td> <td>9/10/2022 10:49 AM</td>	250		9/10/2022 10:49 AM
SinceSnowmobile trail access from Trail 1 to Eagle Lake boat landing Trail9/10/2022 9:20 AM54Snowmobile - road crossings9/10/2022 8:32 AM55get rid of them - not what we moved here for9/10/2022 8:32 AM56Create more ATV trails9/10/2022 8:12 AM57County wide access to ATV/ UV9/9/2022 1:23 PM58Maintenance more off highway trails9/9/2022 1:23 PM59More snownobile trails9/8/2022 1:25 PM59More snownobile trails9/8/2022 1:25 PM60Get them off roadways and into the forest9/8/2022 1:25 PM61ATV- a connection to downtown eagle river so we don't have to trailer over to Holiday and unload.9/8/2022 1:25 PM62The overall improvement is there needs to be tighter regulations on everyone using thesa motorized vehicles. People who don't have driver's licenses or ability to get them shouldn't be allowed to be frank.9/7/2022 9:12 PM63ATV trail access on hwy 459/7/2022 5:29 PM64Open more trails9/7/2022 5:29 PM65The itrails.9/7/2022 1:20 PM66OHM - just more trails.9/7/2022 1:20 PM67Expand the OHM trails, separate from UTV routes with decent maps and increased difficulty, more technical challenging trail sections. More rocks, hills, slow, tight sections would be great.9/7/2022 1:20 PM68If is become very difficult to know which roads allow for ATVs and which do not. Shouldn't all unpaved, gravel roads allow ATVS? Wouldn't that be easy for ridres to understand? What would grooming.9/7/2022 1:20 PM71 <td>251</td> <td>None</td> <td>9/10/2022 10:45 AM</td>	251	None	9/10/2022 10:45 AM
54       Snowmobile - road crossings       9/10/2022 8:32 AM         55       get rid of them - net what we moved here for       9/10/2022 8:29 AM         56       Create more ATV trails       9/10/2022 8:12 AM         57       County wide access to ATV/ UIV       9/9/2022 9:51 PM         58       Maintenance more off highway trails       9/9/2022 1:23 PM         59       More snowmobile trails       9/9/2022 1:23 PM         50       Get them off roadways and into the forest       9/8/2022 1:25 FM         61       ATV-a connection to downtown eagle river so we don't have to trailer over to Holiday and unload.       9/8/2022 1:22 PM         62       The overall improvement is there needs to be tighter regulations on everyone using these metorized vehicles. People who don't have driver's licenses or ability to get them shouldn't be allowed to operate the other motorized vehicles either. This obsession with these types of recreation is minimg the peaceful nature of the outdors and is making things unsate as some have no bisiness on these types of motorized conveyance or in charge of anything motorized to be trank.       9/7/2022 5:29 PM         63       ATV trail access on hwy 45       9/7/2022 5:29 PM         64       Open more trails       9/7/2022 1:20 PM         65       I'd like to size the ATVers do more invasive weed control and help control invasive plants on more technical challenging trail sections. More rocks, hills, slow, tigit sections would be great.       9/7/2022 1:20 PM	252	Allowing Jeeps to use the utv trails too	9/10/2022 9:50 AM
55get id of them - not what we moved here for9/10/2022 8:29 AM56Create more ATV trails9/10/2022 8:12 AM57County wide access to ATV/ UtV9/9/2022 9:51 PM58Maintenance more off highway trails9/9/2022 1:23 PM59More snowmobile trails9/9/2022 1:23 PM50Get them off roadways and into the forest9/9/2022 1:2:5 PM51ATV-a connection to downtown eagle river so we don't have to trailer over to Holiday and unload.9/9/2022 1:2:5 PM52The overall improvement is there needs to be tighter regulations on everyone using these motorized vehicles. People who don't have driver's licenses or ability to get them shouldn't be necreation is ruining the peaceful nature of the outdoors and is making things unsafe as some have no business on these types of necreation is ruining the peaceful nature of the outdoors and is making things unsafe as some have no business on these types of necreation is ruining the peaceful nature of the outdoors and is making things unsafe as some have no business on these types of necreation is ruining the peaceful nature of the outdoors and is making things unsafe as some of recreation is ruining the peaceful nature of the outdoors and is making things unsafe as some to be frank.9/7/2022 5:29 PM63ATV trail access on hwy 459/7/2022 5:29 PM64Open more trails9/7/2022 1:20 PM65If di like to see the ATVers do more invasive weed control and help control invasive plants on their trails.9/7/2022 1:01 PM66OHM - just more trail.9/7/2022 1:01 PM67Expand the OHM trails, separate from UTV routes with decent maps and increased diff	253	Snowmobile trail access from Trail 1 to Eagle Lake boat landing Trail	9/10/2022 9:20 AM
66Create more ATV trails9/10/2022 8:12 AM57County wide access to ATV/ UIV9/9/2022 9:51 PM58Maintenance more off highway trails9/9/2022 1:23 PM59More snowmobile trails9/8/2022 2:11 PM59More snowmobile trails9/8/2022 2:12 PM50Get them off roadways and into the forest9/8/2022 1:2.25 PM61ATV-a connection to downtown eagle river so we don't have to trailer over to Holiday and unload.9/8/2022 1:2.25 PM62The overall improvement is there needs to be tighter regulations on everyone using these motorized vehicles. People who don't have diver's licenses or ability to get them shouldnt be and broads.9/7/2022 9:12 PM63ATV trail access on these types of motorized conveyance or in charge of anything motorized to be frank.9/7/2022 5:41 PM64Open more trails9/7/2022 5:29 PM65If di like to see the ATVers do more invasive weed control and help control invasive plants on their trails.9/7/2022 5:29 PM66OHM - just more trail.9/7/2022 5:20 PM67Expand the OHM trails, separate from UTV routes with decent maps and increased difficulty.9/7/2022 1:01 PM68It's become very difficult to know which roads allow for ATVs and which do not. Shouldn't all unpaxed, gravel roads allow ATVS? Wouldn't that be easy for riders to understand? What would the purpose be of not allowing ATVs on a gravel road?9/7/2022 1:20 PM70ATV more trails and would be nice if they were groomed. Snowmobile, more frequent grooming.9/7/2022 1:20 PM71snowmobile. Wider, less tight/sharp comers. Sharp/tight corners generalt	254	Snowmobile - road crossings	9/10/2022 8:32 AM
57County wide access to ATV/ UIV9/9/2022 9:51 PM58Maintenance more off highway trails9/9/2022 1:23 PM59More snownobile trails9/8/2022 2:11 PM60Get them off roadways and into the forest9/8/2022 1:2:25 PM61ATV- a connection to downtown eagle river so we don't have to trailer over to Holiday and unload.9/8/2022 1:2:25 PM62The overall improvement is there needs to be tighter regulations on everyone using these motorized vehicles. People who don't have driver's licenses or ability to get them shouldn'to word to operate the other motorized vehicles either. This obsession with these types of recreation is nuning the peaceful nature of the outdoors and is making things unsafe as some have no business on these types of motorized conveyance or in charge of anything motorized 9/7/2022 5:29 PM63ATV trail access on hwy 459/7/2022 5:29 PM64Open more trails9/7/2022 5:29 PM65I'd like to see the ATVers do more invasive weed control and help control invasive plants on more technical challenging trail sections. More rocks, hills, slow, tight sections would be great.9/7/2022 1:01 PM67Expand the OHM trails, separate from UTV routes with decent maps and increased difficulty, more technical challenging trail sections. More rocks, hills, slow, tight sections would be great.9/7/2022 1:02 PM68It's become very difficult to know which roads allow for ATVs and which do not. Shouldnt all uppaved, gravel roads allow ATVs? Wouldn't that be easy for riders to understand? What would the purpose be of not allowing ATVs would which roads allow for deas to be understand? What would the purpose be of not allowing ATVs would the rice if	255	get rid of them - not what we moved here for	9/10/2022 8:29 AM
S8Maintenance more off highway trails9/9/2022 1:23 PM59More snowmobile trails9/8/2022 2:11 PM50Get them off roadways and into the forest9/8/2022 1:2:5 PM61ATV- a connection to downtown eagle river so we don't have to trailer over to Holiday and unload.9/8/2022 1:2:25 PM62The overall improvement is there needs to be tighter regulations on everyone using these motorized vehicles. People who don't have driver's licenses or ability to get them shouldn't be allowed to operate the other motorized vehicles either. This obsession with these types of recreation is truining the peaceful nature of the outdoors and is making thrings unsale as some have no business on these types of motorized conveyance or in charge of anything motorized to be frank.9/7/2022 5:41 PM63ATV trail access on hwy 459/7/2022 5:29 PM64Open more trails9/7/2022 5:29 PM65I'd like to see the ATVers do more invasive weed control and help control invasive plants on their trails.9/7/2022 1:01 PM66OHM - just more trail.9/7/2022 1:01 PM67Expand the OHM trails, separate from UTV routes with decent maps and increased difficulty, more technical challenging trail sections. More rocks, hills, slow, tight sections would be great.9/7/2022 1:02 PM70ATV more trails9/7/2022 1:00 PM71snowmobile. Wider, less tight/Sharp corners. Sharp/tight corners generally make for rough/bumpy trails. Less safe.9/7/2022 1:20 PM71snowmobile. Wider, less tight/Sharp corners. Sharp/tight corners generally make for rough/bumpy trails. Less safe.9/7/2022 1:20 PM72Sy	256	Create more ATV trails	9/10/2022 8:12 AM
S9More snowmobile trails9/8/2022 1:11 PM60Get them off roadways and into the forest9/8/2022 12:25 PM61ATV- a connection to downtown eagle river so we don't have to trailer over to Holiday and unload.9/8/2022 10:49 AM62The overall improvement is there needs to be tighter regulations on everyone using these allowed to operate the other motorized vehicles either. This obsession with these types of reactation is ruining the peaceful nature of the outdoors and is making things unsafe as some have no business on these types of motorized conveyance or in charge of anything motorized to be frank.9/7/2022 5:41 PM63ATV trail access on hwy 459/7/2022 5:29 PM64Open more trails9/7/2022 5:29 PM65I'd like to see the ATVers do more invasive weed control and help control invasive plants on their trails.9/7/2022 1:20 PM66OHM - just more trail.9/7/2022 1:01 PM67Expand the OHM trails, separate from UTV routes with decent maps and increased difficulty, unpaved, gravel roads allow ATVS? Wouldn't that be easy for riders to understand? What would the purpose be of not allowing ATVs on a gravel road?9/7/2022 1:02 PM70ATV more trails and would be nice if they were groomed. Snowmobile groomed more frequently9/7/2022 1:20 PM71snowmobile-Wider, less tight/Sharp comers. Sharp/tight comers generally make for unpaved, gravel road avay to bridge the gap between east and west (bridge by boatsport). Many are unable to "legally" get from one side of Eagle River to the other, or to access some berky Track/Cincin's.9/7/2022 10:25 AM72We really need a way to bridge the gap between east and wes	257	County wide access to ATV/ UtV	9/9/2022 9:51 PM
60Get them off roadways and into the forest9/8/2022 12:25 PM61.ATV- a connection to downtown eagle river so we don't have to trailer over to Holiday and unload.9/8/2022 10:49 AM62.The overall improvement is there needs to be tighter regulations on everyone using these motorized vehicles. People who don't have driver's licenses or ability to get them shouldn't be allowed to operate the other motorized vehicles either. This obsession with these types of recreation is running the peaceful nature of the outdoors and is making things unsafe as some have no business on these types of motorized conveyance or in charge of anything motorized to be frank.9/7/2022 5:41 PM63.ATV trail access on hwy 459/7/2022 5:29 PM64.Open more trails9/7/2022 2:21 PM65.I'd like to see the ATVers do more invasive weed control and help control invasive plants on more technical challenging trail sections. More rocks, hills, slow, tight sections would be great.9/7/2022 1:01 PM67.Expand the OHM trails, separate from UTV routes with decent maps and increased difficulty, more technical challenging trail sections. More rocks, hills, slow, tight sections would be great.9/7/2022 1:01 PM68.I'ts become very difficult to know ATVs? Wouldn't hab te easy for riders to understand? What would the purpose be of not allowing ATVs on a gravel road?9/7/2022 1:02 PM70.ATV more trails and would be nice if they were groomed. Snowmobile groomed more frequently grooming which states as safe.9/7/2022 1:22 PM71.snowmobile- Wider, less tight/sharp corners. Sharp/tight corners generally make for morely/blumpy trails. Less safe.9/7/2022 1:22 PM72.W	258	Maintenance more off highway trails	9/9/2022 1:23 PM
61.ATV- a connection to downtown eagle river so we don't have to trailer over to Holiday and unload.9/8/2022 10:49 AM62.The overall improvement is there needs to be tighter regulations on everyone using these motorized vehicles. People who don't have driver's licenses or ability to get them shouldn't be allowed to operate the other motorized vehicles either. This obsession with these types of recreation is ruining the peaceful nature of the outdoors and is making things unsale as some have no business on these types of motorized conveyance or in charge of anything motorized to be frank.9/7/2022 5:41 PM63.ATV trail access on hwy 459/7/2022 5:29 PM64.Open more trails9/7/2022 2:21 PM65.I'd like to see the ATVers do more invasive weed control and help control invasive plants on more technical challenging trail sections. More rocks, hills, slow, tight sections would be great.9/7/2022 1:01 PM67.Expand the OHM trails, separate from UTV routes with decent maps and increased difficulty, more technical challenging trail sections. More rocks, hills, slow, tight sections would be great.9/7/2022 1:01 PM68.It's become very difficult to know which roads allow for ATVs and which do not. Shouldn't all uppaved, grave loads allow TVS'? Wouldn't that be easy for riders to understand? What would the purpose be of not allowing ATVs on a gravel road?9/7/2022 1:20 PM70.ATV more trails and would be nice if they were groomed. Snowmobile, more frequent grooming.9/7/2022 1:2:20 PM71.Snowmobile- Wider, less tight/sharp corners. Sharp/tight corners generally make for rough/bumpy trails. Less safe.9/7/2022 1:2:20 PM72.We really need a way to bridge the	259	More snowmobile trails	9/8/2022 2:11 PM
unload.62The overall improvement is there needs to be tighter regulations on everyone using these motorized vehicles. People who don't have driver's licenses or ability to get them shouldn't be allowed to operate the other motorized vehicles either. This obsession with these types of recreation is ruining the peaceful nature of the outdoors and is making things unsafe as some have no business on these types of motorized conveyance or in charge of anything motorized9/7/2022 5:41 PM63ATV trail access on hwy 459/7/2022 5:29 PM64Open more trails9/7/2022 1:20 PM65I'd like to see the ATVers do more invasive weed control and help control invasive plants on their trails.9/7/2022 1:21 PM66OHM - just more trail.9/7/2022 1:21 PM67Expand the OHM trails, separate from UTV routes with decent maps and increased ifficulty, unpawed, gravel roads allow ATVs? Wouldn't that be easy for riders to understand? What would the purpose be of not allowing ATVs on a gravel road?9/7/2022 1:00 PM69ATV more trails and would be nice if they were groomed. Snowmobile groomed more frequenty9/7/2022 1:22 PM70ATV need more off road trails, would be nice if they were groomed. Snowmobile, more frequenty9/7/2022 1:22 PM71snowmobile. Wider, less safe.9/7/2022 1:22 PM72We really need a way to bridge the gap between east and west (bridge by boatsport). Many ær bar/braturants. Another example is from Sweetwater/Kickback/chain O Lakes store, to the berby track/CincCincle9/7/2022 10:25 AM73would like to see the sunomobile trails widened. Most are too narrow as two sleds can barlery pass each other.9/7/2022 10:25	260	Get them off roadways and into the forest	9/8/2022 12:25 PM
motofized vehicles. People who don't have driver's licenses or ability to get them shouldn't be allowed to operate the other motorized vehicles either. This obsession with these types of have no business on these types of motorized conveyance or in charge of anything motorized63ATV trail access on hwy 459/7/2022 5:41 PM64Open more trails9/7/2022 5:29 PM65I'd like to see the ATVers do more invasive weed control and help control invasive plants on their trails.9/7/2022 4:26 PM66OHM - just more trail.9/7/2022 1:01 PM67Expand the OHM trails, separate from UTV routes with decent maps and increased difficulty, more technical challenging trail sections. More rocks, hills, slow, tight sections would be great.9/7/2022 1:01 PM68I'ts become very difficult to know which roads allow for ATVs and which do not. Shouldn't all unpaved, gravel roads allow ATVs? Wouldn't that be easy for riders to understand? What would the purpose be of not allowing ATVs on a gravel road?9/7/2022 1:20 PM70ATV more trails and would be nice if they were groomed. Snowmobile, more frequently grooming9/7/2022 1:20 PM71snowmobile. Wider, less tight/sharp comers. Sharp/tight comers generally make for or ough/bumpy trails. Less safe.9/7/2022 1:20 PM72We really need a way to bridge the gap between east and west (bridge by boatsport). Many are perby Track/Cincins.9/7/2022 1:20 PM73would like to see the snowmobile trails widened. Most are too narrow as two sleds can barely pass each other.9/7/2022 1:20 PM74Atv more trails. Another example is from Swetwater/Kickback/chain O Lakes store, to the perby Track/Cincins.	261		9/8/2022 10:49 AM
64Open more trails9/7/2022 5:29 PM65I'd like to see the ATVers do more invasive weed control and help control invasive plants on their trails.9/7/2022 4:26 PM66OHM - just more trail.9/7/2022 2:21 PM67Expand the OHM trails, separate from UTV routes with decent maps and increased difficulty, more technical challenging trail sections. More rocks, hills, slow, tight sections would be great.9/7/2022 1:01 PM68It's become very difficult to know which roads allow for ATVs and which do not. Shouldn't all unpaved, gravel roads allow ATVs? Wouldn't that be easy for riders to understand? What would the purpose be of not allowing ATVs on a gravel road?9/7/2022 1:00 PM69ATV more trails and would be nice if they were groomed. Snowmobile groomed more frequently grooming9/7/2022 12:20 PM70ATV need more off road trails, would be nice if they were groomed. Snowmobile, more frequent grooming9/7/2022 12:20 PM71snowmobile- Wider, less tight/sharp corners. Sharp/tight corners generally make for rough/bumpy trails. Less safe.9/7/2022 10:29 AM72We really need a way to bridge the gap between east and west (bridge by boatsport). Many are unable to "legally" get from one side of Eagle River to the other, or to access some bar/restaurants. Another example is from Sweetwater/Kickback/chain O Lakes store, to the Derby Track/CinCin's.9/7/2022 10:25 AM73would like to see the snowmobile trails widened. Most are too narrow as two sleds can barely pass each other.9/7/2022 8:34 AM74As a non-user, the dust that's kicked up by ATV use in the summer is incredible. Something needs to be done to the surfaces to make them not as	262	motorized vehicles. People who don't have driver's licenses or ability to get them shouldn't be allowed to operate the other motorized vehicles either. This obsession with these types of recreation is ruining the peaceful nature of the outdoors and is making things unsafe as some have no business on these types of motorized conveyance or in charge of anything motorized	9/7/2022 9:12 PM
65I'd like to see the ATVers do more invasive weed control and help control invasive plants on their trails.9/7/2022 4:26 PM66OHM - just more trail.9/7/2022 2:21 PM67Expand the OHM trails, separate from UTV routes with decent maps and increased difficulty, more technical challenging trail sections. More rocks, hills, slow, tight sections would be great.9/7/2022 1:01 PM68It's become very difficult to know which roads allow for ATVs and which do not. Shouldn't all unpaved, gravel roads allow ATVs? Wouldn't that be easy for riders to understand? What would the purpose be of not allowing ATVs on a gravel road?9/7/2022 1:00 PM69ATV more trails and would be nice if they were groomed. Snowmobile groomed more frequently grooming9/7/2022 12:20 PM70ATV need more off road trails, would be nice if they were groomed. Snowmobile, more frequent grooming9/7/2022 12:20 PM71snowmobile-Wider, less tight/sharp corners. Sharp/tight corners generally make for rough/bumpy trails. Less safe.9/7/2022 10:29 AM72We really need a way to bridge the gap between east and west (bridge by boatsport). Many are bar/restaurants. Another example is from Sweetwater/Kickback/chain O Lakes store, to the Derby Track/CinCin's.9/7/2022 10:25 AM73would like to see the snowmobile trails widened. Most are too narrow as two sleds can barely 	263	ATV trail access on hwy 45	9/7/2022 5:41 PM
their trails.9/7/2022 2:21 PM66OHM - just more trail.9/7/2022 1:01 PM67Expand the OHM trails, separate from UTV routes with decent maps and increased difficulty, more technical challenging trail sections. More rocks, hills, slow, tight sections would be great.9/7/2022 1:01 PM68It's become very difficult to know which roads allow for ATVs and which do not. Shouldn't all unpaved, gravel roads allow ATVs? Wouldn't that be easy for riders to understand? What would the purpose be of not allowing ATVs on a gravel road?9/7/2022 1:20 PM69ATV more trails and would be nice if they were groomed. Snowmobile groomed more frequently grooming9/7/2022 12:20 PM70ATV need more off road trails, would be nice if they were groomed. Snowmobile, more frequent grooming9/7/2022 12:20 PM71snowmobile. Wider, less tight/sharp corners. Sharp/tight corners generally make for nough/bumpy trails. Less safe.9/7/2022 10:29 AM72We really need a way to bridge the gap between east and west (bridge by boatsport). Many are bar/restaurants. Another example is from Sweetwater/Kickback/chain O Lakes store, to the Derby Track/CinCin's.9/7/2022 10:25 AM73would like to see the snowmobile trails widened. Most are too narrow as two sleds can barely pass each other.9/7/2022 8:34 AM74As a non-user, the dust that's kicked up by ATV use in the summer is incredible. Something needs to be done to the surfaces to make them not as dusty.9/7/2022 8:28 AM	264	Open more trails	9/7/2022 5:29 PM
67Expand the OHM trails, separate from UTV routes with decent maps and increased difficulty, more technical challenging trail sections. More rocks, hills, slow, tight sections would be great.9/7/2022 1:01 PM68It's become very difficult to know which roads allow for ATVs and which do not. Shouldn't all unpaved, gravel roads allow ATVs? Wouldn't that be easy for riders to understand? What would the purpose be of not allowing ATVs on a gravel road?9/7/2022 1:00 PM69ATV more trails and would be nice if they were groomed. Snowmobile groomed more frequently grooming9/7/2022 12:26 PM70ATV need more off road trails, would be nice if they were groomed. Snowmobile, more frequent grooming9/7/2022 12:20 PM71snowmobile- Wider, less tight/sharp corners. Sharp/tight corners generally make for rough/bumpy trails. Less safe.9/7/2022 12:20 PM72We really need a way to bridge the gap between east and west (bridge by boatsport). Many are unable to "legally" get from one side of Eagle River to the other, or to access some ba/restaurants. Another example is from Sweetwater/Kickback/chain O Lakes store, to the Derby Track/CinCins.9/7/2022 10:25 AM73would like to see the snowmobile trails widened. Most are too narrow as two sleds can barely pass each other.9/7/2022 8:34 AM74As a non-user, the dust that's kicked up by ATV use in the summer is incredible. Something needs to be done to the surfaces to make them not as dusty.9/7/2022 8:28 AM75Widen the snowmobile trails for safety9/7/2022 8:28 AM	265		9/7/2022 4:26 PM
more technical challenging trail sections. More rocks, hills, slow, tight sections would be great.68It's become very difficult to know which roads allow for ATVs and which do not. Shouldn't all unpaved, gravel roads allow ATVs? Wouldn't that be easy for riders to understand? What would the purpose be of not allowing ATVs on a gravel road?9/7/2022 1:00 PM69ATV more trails and would be nice if they were groomed. Snowmobile groomed more frequently grooming9/7/2022 12:26 PM70ATV need more off road trails, would be nice if they were groomed. Snowmobile, more frequent grooming9/7/2022 12:20 PM71snowmobile- Wider, less tight/sharp corners. Sharp/tight corners generally make for rough/bumpy trails. Less safe.9/7/2022 12:20 PM72We really need a way to bridge the gap between east and west (bridge by boatsport). Many are bar/restaurants. Another example is from Sweetwater/Kickback/chain O Lakes store, to the Derby Track/CinCin's.9/7/2022 10:29 AM73would like to see the snowmobile trails widened. Most are too narrow as two sleds can barely pass each other.9/7/2022 10:25 AM74As a non-user, the dust that's kicked up by ATV use in the summer is incredible. Something needs to be done to the surfaces to make them not as dusty.9/7/2022 8:34 AM75Widen the snowmobile trails for safety9/7/2022 8:28 AM	266	OHM - just more trail.	9/7/2022 2:21 PM
unpaved, gravel roads allow ATVs? Wouldn't that be easy for riders to understand? What would the purpose be of not allowing ATVs on a gravel road?9/7/2022 12:26 PM69ATV more trails and would be nice if they were groomed. Snowmobile groomed more frequently grooming9/7/2022 12:20 PM70ATV need more off road trails, would be nice if they were groomed. Snowmobile, more frequent grooming9/7/2022 12:20 PM71snowmobile- Wider, less tight/sharp corners. Sharp/tight corners generally make for rough/bumpy trails. Less safe.9/7/2022 12:20 PM72We really need a way to bridge the gap between east and west (bridge by boatsport). Many are bar/restaurants. Another example is from Sweetwater/Kickback/chain O Lakes store, to the Derby Track/CinCin's.9/7/2022 10:29 AM73would like to see the snowmobile trails widened. Most are too narrow as two sleds can barely pass each other.9/7/2022 10:25 AM74As a non-user, the dust that's kicked up by ATV use in the summer is incredible. Something needs to be done to the surfaces to make them not as dusty.9/7/2022 8:28 AM75Widen the snowmobile trails for safety9/7/2022 8:28 AM	267		9/7/2022 1:01 PM
ATV need more off road trails, would be nice if they were groomed. Snowmobile, more frequent grooming9/7/2022 12:20 PM71snowmobile- Wider, less tight/sharp corners. Sharp/tight corners generally make for rough/bumpy trails. Less safe.9/7/2022 12:20 PM72We really need a way to bridge the gap between east and west (bridge by boatsport). Many are unable to "legally" get from one side of Eagle River to the other, or to access some bar/restaurants. Another example is from Sweetwater/Kickback/chain O Lakes store, to the Derby Track/CinCin's.9/7/2022 10:29 AM73would like to see the snowmobile trails widened. Most are too narrow as two sleds can barely pass each other.9/7/2022 10:25 AM74As a non-user, the dust that's kicked up by ATV use in the summer is incredible. Something needs to be done to the surfaces to make them not as dusty.9/7/2022 8:34 AM75Widen the snowmobile trails for safety9/7/2022 8:28 AM	268	unpaved, gravel roads allow ATVs? Wouldn't that be easy for riders to understand? What would	9/7/2022 1:00 PM
grooming71snowmobile- Wider, less tight/sharp corners. Sharp/tight corners generally make for rough/bumpy trails. Less safe.9/7/2022 12:20 PM72We really need a way to bridge the gap between east and west (bridge by boatsport). Many are unable to "legally" get from one side of Eagle River to the other, or to access some bar/restaurants. Another example is from Sweetwater/Kickback/chain O Lakes store, to the Derby Track/CinCin's.9/7/2022 10:29 AM73would like to see the snowmobile trails widened. Most are too narrow as two sleds can barely pass each other.9/7/2022 10:25 AM74As a non-user, the dust that's kicked up by ATV use in the summer is incredible. Something needs to be done to the surfaces to make them not as dusty.9/7/2022 8:34 AM75Widen the snowmobile trails for safety9/7/2022 8:28 AM	269	ATV more trails and would be nice if they were groomed. Snowmobile groomed more frequently	9/7/2022 12:26 PM
rough/bumpy trails. Less safe.72We really need a way to bridge the gap between east and west (bridge by boatsport). Many are unable to "legally" get from one side of Eagle River to the other, or to access some bar/restaurants. Another example is from Sweetwater/Kickback/chain O Lakes store, to the Derby Track/CinCin's.9/7/2022 10:29 AM73would like to see the snowmobile trails widened. Most are too narrow as two sleds can barely pass each other.9/7/2022 10:25 AM74As a non-user, the dust that's kicked up by ATV use in the summer is incredible. Something needs to be done to the surfaces to make them not as dusty.9/7/2022 8:34 AM75Widen the snowmobile trails for safety9/7/2022 8:28 AM	270		9/7/2022 12:20 PM
unable to "legally" get from one side of Eagle River to the other, or to access some bar/restaurants. Another example is from Sweetwater/Kickback/chain O Lakes store, to the Derby Track/CinCin's.9/7/2022 10:25 AM73would like to see the snowmobile trails widened. Most are too narrow as two sleds can barely pass each other.9/7/2022 10:25 AM74As a non-user, the dust that's kicked up by ATV use in the summer is incredible. Something needs to be done to the surfaces to make them not as dusty.9/7/2022 8:34 AM75Widen the snowmobile trails for safety9/7/2022 8:28 AM	271		9/7/2022 12:20 PM
pass each other.74As a non-user, the dust that's kicked up by ATV use in the summer is incredible. Something needs to be done to the surfaces to make them not as dusty.9/7/2022 8:34 AM75Widen the snowmobile trails for safety9/7/2022 8:28 AM	272	unable to "legally" get from one side of Eagle River to the other, or to access some bar/restaurants. Another example is from Sweetwater/Kickback/chain O Lakes store, to the	9/7/2022 10:29 AM
needs to be done to the surfaces to make them not as dusty.         75       Widen the snowmobile trails for safety       9/7/2022 8:28 AM	273		9/7/2022 10:25 AM
	274		9/7/2022 8:34 AM
ATV - need to be able to cross hwy 70 east of town 9/6/2022 8:53 PM	275	Widen the snowmobile trails for safety	9/7/2022 8:28 AM
	276	ATV - need to be able to cross hwy 70 east of town	9/6/2022 8:53 PM

277	Snowmobile- they need increased grooming with the spike in users to not only smooth them out, but to preserve them	9/6/2022 6:54 PM
278	The Eagle River area gets so many people using the snowmobile trails they need to be groomed much much more than they currently are. We live in Vilas and trailer to other counties as to escape the horseshit trails around Eagle River! ALL renters should have to take a safety and courtesy class about riding snowmobiles and Atv and UTV's regardless of age. Mirrors should be mandatory as this will make the trails safer and more enjoyable.	9/6/2022 6:51 PM
279	Snomo. Groom more often	9/6/2022 6:19 PM
280	Better access around eagle river town.	9/6/2022 5:49 PM
281	Only use the motorized trails when riding horseback would like to see trails where horses can avoid motorized trails ie the railroad grade to get to ski hill trails and pioneer creek trails from the equestrian campground	9/6/2022 4:11 PM
282	More trails with good signage	9/6/2022 3:36 PM
283	Hook up Sugar Camp to trail system to Eagle River	9/6/2022 2:06 PM
284	Make wider. Maintance of highly used trails.	9/6/2022 1:58 PM
285	My snowmobile trail complaints are weather related, so I don't think you can fix that. Can I take 50cc dirt bikes on the trails?	9/6/2022 1:43 PM
286	I would like to see more ATV trails in the woods, such as using the snowmobile trails.	9/6/2022 12:59 PM
287	I found it confusing where I could and couldn't drive my atv. I'd like to see all roads open to it. I'd also like to see I trails that could be used going on hwy70 east out of eagle River over the bridge by boat sport marina	9/6/2022 12:48 PM
288	Grooming snowmobile	9/6/2022 12:11 PM
289	We are more hiking walking enthusiasts	9/6/2022 11:57 AM
290	I am honestly not a fan of ATV/UTV's. They are very noisy. The dirt they stir up and the sand they leave on the roadways is a mess. I think they are a safety risk to themselves and others!	9/6/2022 8:15 AM
291	Utv - better maintained. Remove rocks	9/6/2022 7:59 AM
292	lead an ATV trail into eagle River along USH 45 from the Chain of Lakes road north.	9/6/2022 7:56 AM
293	Improve snowmobile and Atv trails. Support clubs. Develop more trails.	9/6/2022 7:54 AM
294	less black top	9/6/2022 7:16 AM
295	ATV - additional trails going between towns without using asphalt roads	9/6/2022 7:10 AM
296	ATV - Trail marking, Maps, Added Trails	9/6/2022 6:54 AM
297	Easier access to eagle river from Phelps	9/6/2022 6:50 AM
298	Off asphalt atv trails	9/6/2022 6:50 AM
299	More off-road riding.	9/6/2022 6:23 AM
300	Limit all trails for motorized sports. Too many miles of trails for a small County forest. Erosion, and the spread of invasive are a major concern, and also noise and sign pollution are an issue.	9/6/2022 6:08 AM
301	Off Highway Motorcycle- more trails	9/5/2022 9:19 PM
302	More atv/utv trails to interconnect the area. More OHM trails	9/5/2022 7:23 PM
303	I would like the at utv trails on dirt, not blacktop	9/5/2022 4:50 PM
304	better signage	9/5/2022 4:32 PM
305	ATV/UTV Open ALL COUNTY ROADS Snowmobile Expand trails	9/5/2022 1:54 PM
306	ATV- maintenance. Simple as that. Grooming seems to be a couple times a season. Faded signs needing replacing, brush blocking signs or advance warning signs. Even found 2 stop signs down while some other work was being performed in area. Those signs were down all	9/5/2022 11:10 AM

season. Messages to ATV group when unanswered. I know a message to a snowmobile club during their season would result in immediate attention.

	5	
307	Would like trail access to the east side of South Twin Lake to the Phelps/Eagle River trail number 17	9/5/2022 11:01 AM
308	Snowmobile trail along highway G	9/5/2022 9:55 AM
309	ATV-UTV more forestry trails	9/4/2022 10:38 AM
310	More atv trails off the roads.	9/4/2022 7:39 AM
311	Why are utvs all over the roads?	9/4/2022 1:15 AM
312	OHM- my 12 year old son and I travel 4hrs to ride Tamaracks ohm trails. It is the best in the state! The trails are in great shape. So, just adding more would be the only improvement!	9/3/2022 10:02 PM
313	OHM- More opportunities	9/3/2022 5:04 PM
314	better directioal marking for people unfamiliar with the area	9/3/2022 2:40 PM
315	more trails and more connections in rural areas, better signage	9/3/2022 12:42 PM
316	Snowmobile road trails are plowed to the pavement. Need to leave more snow on the shoulders for sleds.	9/2/2022 10:19 PM
317	Would love to see more publicly owned ohm trails!!!	9/2/2022 5:12 PM
318	NA	9/2/2022 4:51 PM
319	Need more OHM trails	9/2/2022 4:44 PM
320	OHM more trails please	9/2/2022 4:24 PM
321	Again, if dual sport motorcycles continue to be excluded from county land atv/utv trails, then there are more welcoming places to support.	9/2/2022 4:01 PM
322	Need more of them in the county.	9/2/2022 3:48 PM
323	Too much gravel making the ATV s trails more like roads. The preferred experience is a rugged trail that uses the capability of the ATV/UTV. If I wanted to ride gravel I would ride road routes.	9/2/2022 3:42 PM
324	Improve grooming	9/2/2022 3:02 PM
325	I would love some camping area that is quiet and doesn't have ATV/UTV or off-highway motorcycles.	9/2/2022 2:45 PM
326	Snowmobile trails can be very rough and i enjoyable to ride on especially around eagle river	9/2/2022 2:18 PM
327	UTV - continue to work with enthusiasts and clubs to add additional routes and trails.	9/2/2022 1:44 PM
328	More. Maps that connect neighboring county trails	9/2/2022 12:46 PM
329	Allow access universally in the county so it is simple for those who ride	9/2/2022 11:58 AM
330	ATV/UTV - more access to local businesses and recreation areas like the snowmobile trails provide	9/1/2022 12:13 PM
331	ATV/UTV	9/1/2022 12:04 PM
332	At /Utv	9/1/2022 8:48 AM
333	ATV Winter trails	8/31/2022 6:17 PM
334	Question #14 is skewed for ATV/UTV, as it is unlikely that I will ride my snowmobile in the summer. I am an avid snowmobiler, but do not trail ride my ATV. You have made the assumption that all motorized sports riders are the same.	8/30/2022 11:13 AM
335	atv/utv are extremely rough	8/29/2022 3:41 PM
336	Atv	8/29/2022 2:47 PM
337	more connecting trails to other counties	8/27/2022 8:23 AM



ANSWER CHOICES	RESPOR	ISES
No way, no how. (I'm not interested in biking at all, not even for recreation.)	19.40%	193
Interested but concerned. (I like riding, but don't do it regularly. I'm generally concerned that my route is not safe to ride, so I don't ride often. I definitely do not ride when the weather is bad.)	32.26%	321
Enthusiastic and confident. (I feel comfortable sharing the road with motor vehicles, but I prefer to ride on separate facilities like bike lanes. I may or may not ride in inclement weather.)	43.42%	432
Strong and fearless. (I am confident in my abilities and will ride regardless of roadway conditions, amount of traffic, or inclement weather.)	4.92%	49
TOTAL		995

## Q53 What bicycling improvements are needed in Vilas County?(Please identify locations and improvements needed.)

Answered: 422 Skipped: 694

#	RESPONSES	DATE
1	Areas where sharing with autos are very dangerous due to lack of shoulders. We ride very often, but transport our bikes to a good starting point rather than ride the roads to get there.	10/3/2022 10:20 AM
2	Connection off road or big bike lane on Highway W from HWY J to HWY B in Presque Isle.	10/3/2022 10:03 AM
3	Wider shoulder. Better routes. Police the speeds on shared routes. Cars are routinely exceeding speed limits by 10-15 mph	10/3/2022 10:02 AM
4	Increased signage and promotion for economic growth	10/3/2022 7:06 AM
5	Lessons for ebike renters re speed & rules of mind he road. Mandatory helmet rules.	10/2/2022 5:00 PM
6	separate bike trails from road use	10/2/2022 3:43 PM
7	I would prefer bike lanes in higher speed access roads and signs to warn drivers of bicyclists.	10/2/2022 10:29 AM
8	More bike paths not located in highway corridors. Need more single track mountain biking opportunities.	10/2/2022 10:07 AM
9	More off road paths, not simply following in close proximity to highways	10/2/2022 9:58 AM
10	None	10/1/2022 11:08 PM
11	Excellent	10/1/2022 6:38 PM
12	Existing trails are much appreciated, we ride almost daily	10/1/2022 5:27 PM
13	More trails not next to highways	10/1/2022 12:10 PM
14	Route along 70 east	10/1/2022 11:54 AM
15	Woul like a bike trail from chain o lakes road into eagle river & up to conover	10/1/2022 10:35 AM
16	Would like to see a paved trail between Win-Man trails and town of Presque Isle	10/1/2022 10:14 AM
17	Wish the bridges could be changed to have diagonal planks and get rid of the metal things at the start and finish of each bridge. I'm essentially a road biker and so just take to the road when I get to a bridge!	10/1/2022 9:08 AM
18	Connecting trails	10/1/2022 8:57 AM
19	Better enforcement of single file riding on town roads.	10/1/2022 8:52 AM
20	Our family likes to ride near our home with our daughter, who is 10 years old. We are near Deerskin Rd.; Rangeline Rd. & Chain O' Lakes Rd., but there are no bike trails or bike lanes & drivers don't often obey speed limits. Also, ATV's fly down the roads, and we like to ride to friends houses, to town & just explore. It would be nice to see bike lanes but I get that's not possible everywhere, so maybe signage in areas of blind spots with flashing lights powered by solar energy could be added?	10/1/2022 8:32 AM
21	Protected bike lane on hwy 70 east as well maintenance on the bike path that does exist on the side of the road but is grown over	10/1/2022 8:21 AM
22	Less stop signs on trails unless they are crossing a road	10/1/2022 6:22 AM
23	Need a trail along County P. This road is too narrow and winding to be safe for bicycling.	10/1/2022 4:13 AM
24	great biking trails in our area	9/30/2022 8:15 PM
25	More off road bicycle trails like the ones in and around Boulder Juction, Manitowish waters etc	9/30/2022 3:21 PM

26	Expand paved trail system in Presque Isle area	9/30/2022 2:38 PM
27	Connect Heart of Vilas County payed trail with Presque Isle	9/30/2022 1:35 PM
28	Keeping trails clean and free of debris	9/30/2022 10:58 AM
29	More in Winchester and Presque Isle	9/30/2022 10:42 AM
30	We are just so pleased with the separate trails around Manitowish Waters and Boulder Jct. It has to be the most beautiful place to ride in the world. So my comment is only to increase the trail system when possible.	9/30/2022 10:42 AM
31	Bike trail along Hwy P would be nice	9/30/2022 10:28 AM
32	more trail connections	9/30/2022 9:48 AM
33	Like to see Madeline and raven better maintained	9/30/2022 8:06 AM
34	More trails!	9/30/2022 6:06 AM
35	Shoulders on roads to accommodate bikes.	9/29/2022 11:37 PM
36	Well marked roads so motorists can expect bicycles to be there	9/29/2022 7:53 PM
37	None. Great trails. But I think it would have been a good idea if you had asked me about "concerns" with ATVs! Bias survey?	9/29/2022 6:05 PM
38	More off road trails	9/29/2022 5:15 PM
39	AV needs a trail. St Germain to Eagle River also.	9/29/2022 3:10 PM
40	Upgrade to existing bike trails from Crystal Lake to Boulder Junction — the oldest part of the HOV which just acquired National Trail Status.	9/29/2022 1:58 PM
41	Bike trails needed in Presque Isle to join with Boulder Junction and Winchester	9/29/2022 1:33 PM
42	maintenance of the trails	9/29/2022 1:06 PM
43	1. widening because of dramatically increased useage, or at least more comprehensive brushing; 2. restricting e bikesthe riders generally drive too fast and are inexperienced riders from which safety for others suffers greatly.	9/29/2022 12:30 PM
44	For the most part they are great. It would be great if the bike trail from boulder would connect to the bike trail in Minocqua. It would really be helpful if trails would be maintained to remove the buckling asphalt. Post signs that say single file biking is safest. It is tough when a bike comes around the corner and is confronted by bikers who are using the entire trail. Especially if the biker is going downhill. Keep the trails away from ATV trails and other noisy things, as well as smelly things.	9/29/2022 11:45 AM
15	Bike lane on HWY H in LdF!!!	9/29/2022 11:14 AM
46	Keep bike riders off our roads and on the trails where they belong!	9/29/2022 6:51 AM
47	The North Creek Loop trail would be a great benefit.	9/28/2022 10:35 PM
48	More dedicated trail north of Gooches on hwy m going to presque Isle and land o lakes. Current trail dead ends at dairymen's rd.	9/28/2022 9:37 PM
49	None	9/28/2022 9:28 PM
50	More paved trails	9/28/2022 9:23 PM
51	Wider bike trails eg the Boulder Junction trail from downtown to County N is not up to today's standards. Also trail maintenance is sorely lacking on many bike trails eg from the intersection of M and N to Sayner has many uneven places due to tree roots and needs new asphalt.	9/28/2022 8:35 PM
52	Bicycle trails should be connected between more towns; St Germain to Eagle River. Vilas connected to Arbor Vitae to Minocqua or north to Land o Lakes even though S is a great bicycling route. Expand to any communities willing to be part of the present trail system.	9/28/2022 6:51 PM
53	widened shoulders on roads where possible for bicylists. We love to use bike shuttles for paddling, and to go to town (PI) to get food/drinks. Connect the paved trails where possible for silent sports recreation and transportation.	9/28/2022 4:39 PM

54	Bike trails should not intersect with or be parallel to motorized sports trails where the sandy soil is often disrupted to create clouds of dust that impact breathing and visibility.	9/27/2022 7:46 PM
55	Bicyclists have to realize there's enough room for all sports	9/27/2022 6:28 PM
56	Additional paved trails in eastern Vilas County. Development and construction of the River Trail, including the portion through the Town of Lincoln, and bridges across the Wisconsin River and Mud Creek. Additional trails from Eagle River to Conover and to Land O Lakes, that are not adjacent to existing ATV/UTV trails (see previous comments regarding ATV/UTV trail use). I appreciate the paved trails (Heart of Vilas) in Sayner, Boulder Junction and Manitowish Waters, and the absence of ATV/UTV trails in those communities. I also appreciate the new Conover-Phelps trail, even though the majority of the trail is not paved: ATVs and UTVs are prohibited there.	9/27/2022 6:05 PM
57	More connecting trails between towns would be great. I love the new trails that have been built in the last several years (Great Head Water Trails, Three Eagle Trail, Tara Lila)	9/27/2022 3:47 PM
58	direct bike trail connecting sayner and st germain on 155	9/27/2022 2:34 PM
59	More paved trails	9/27/2022 2:33 PM
60	More loop rides. Manitowish, Boulder are amazing!!	9/27/2022 12:34 PM
61	The Vilas County bike trails are wonderful. One improvement would be a few more trailside shelters in order to wait out rain showers / thunderstorms as well as strategic bathroom facilities along the trail system.	9/27/2022 10:33 AM
62	More quality mountain biking trails or upgrade the ones we have ; a road bike trail between Boulder Junction and Presque Isle	9/26/2022 8:46 PM
63	Trail between presque isle and boulder junction.	9/26/2022 8:45 PM
64	would be great if Winchester, Presque Isle & Land-O-Lakes had trails that connected & were connected to other trails in the county	9/26/2022 8:10 PM
65	i only do off road biking	9/26/2022 7:39 PM
66	Construct/complete the River trail connecting St. Germain and Eagle River.	9/26/2022 5:30 PM
67	Biking in vilas is great. Just don't get out hardly. Not concerned about safety	9/26/2022 3:49 PM
68	Dedicated paths are needed to link Presque Isle to the Heart of Vilas county network.	9/26/2022 11:31 AM
69	Wider paved shoulders	9/26/2022 10:32 AM
70	more designated paved bike trails. We love and use the ones already in place and use them regularly.	9/26/2022 8:50 AM
71	Love our trails and would like to see more	9/25/2022 9:18 PM
72	widen Vilas bike trail south of Boulder Junction to North Trout. Repair tire pump at H $\&$ K wayside. Inspect pumps at other locations.	9/25/2022 8:48 PM
73	More bike lanes	9/25/2022 8:06 PM
74	We have wonderful bicycle trails.	9/25/2022 7:12 PM
75	More bike trails.	9/25/2022 6:02 PM
76	The bicycling trails are great!	9/25/2022 5:38 PM
77	Please keep working to connect bike trails	9/25/2022 4:58 PM
78	More paths adjacent to town or countty roads when the roads get upgraded.	9/25/2022 4:05 PM
79	connect Manitowish Waters & Minocqua bike path from M & N to St Germain needs upkeep	9/25/2022 3:34 PM
80	Bike trails should honor the northwoods and not be a reason for fertilized lawns.	9/25/2022 3:16 PM
81	trail system fantastic	9/25/2022 1:32 PM
82	expand the network of bike trails connecting the entire county. more mountain bike trails	9/25/2022 8:36 AM

83	connect existing trails between communities	9/25/2022 7:52 AM
84	Better maintenance of bike trails	9/25/2022 7:26 AM
85	Maintain and build new bike trails, both paved and single track	9/25/2022 12:47 AM
86	Bike self-repair stands along the paths periodically would be nice in case of a flat, etc	9/25/2022 12:29 AM
87	Bike path finished on H and K	9/24/2022 11:17 PM
88	Snowmobile trails should be maintained and utilized as bicycle trails during non winter months.	9/24/2022 10:46 PM
89	Keep ATV trails away from bike trails! I will never go back to trail from Forest Lake to Land O'Lakes because I had dust and fumes in my face, almost skidded on gravel from where trails cross, and had to drive off the road section due to kids on ATVs driving way too fast. Also, build bike trail from Boulder Junction near Gooches into Presque Isle town center	9/24/2022 10:45 PM
90	Do not want to ride on many roads. Am grateful for bike paths.	9/24/2022 9:33 PM
91	Some of the bike trails around Boulder Jct need some TLC	9/24/2022 8:57 PM
92	Extend Hwy W trail to Presque Isle. Trail for Hwy J to Mercer is good because it's not safe. Trail on H from K to 51.	9/24/2022 8:36 PM
93	more trails, more connectivity	9/24/2022 8:12 PM
94	More trails, expecially in Presque Isle	9/24/2022 8:05 PM
95	Continue to increase biking paths - we've become a Midwest destination for many bikers, and that's really a wonderful thing.	9/24/2022 7:43 PM
96	Vilas has great trails. Bike lanes on roads would be nice.	9/24/2022 7:35 PM
97	More paved trails! More information to motorists that we can ride ON THE ROADS BY LAW! It would be good to put signs to this effect everywhere.	9/24/2022 7:13 PM
98	Connect Eagle River to the Heart of Vilas Trail. Add bike lanes to Highway 70 and 45 North to Chain o' Lakes Road.	9/24/2022 11:51 AM
99	Bike path that connects Presque Isle to Boulder Junction and Manitowish Waters.	9/24/2022 10:30 AM
100	Nothing that I can think of. Great bike trails and mountain bike trails at Fern Trail	9/24/2022 8:03 AM
101	Extend paved trails	9/23/2022 10:08 PM
102	more trails- better maint.	9/23/2022 6:03 PM
103	None	9/23/2022 11:19 AM
104	Finishing connecting trails thru Eagle River in all directions, especially Toward St. Germain	9/23/2022 10:54 AM
105	We have the most beautiful trailsmaintenance is needed in several areas. (Of course not in Manitowish to Boulder Junction. This is pristine!)	9/23/2022 9:48 AM
106	We ride regularly on the the Boulder Junction / Manitowish Waters trail, which is a wonderful asset.	9/23/2022 8:26 AM
107	More paved off-road bicycle trails are needed. Few roads otherwise have safe shoulders for bikes.	9/23/2022 8:18 AM
108	Hey G to the school needs a separate bike lane, not just a shoulder bike lane.	9/23/2022 6:40 AM
109	Pave trail from Conover to phelps Also Eagle River to Three Lakes	9/22/2022 10:19 PM
110	Wider lanes along the highway and through Eagle River.	9/22/2022 6:48 PM
111	I am concerned as a motorist with the point where trails meet roadways, driveways and intersections. Way too often bikes go through trail stop signs, without looking for traffic or put their hand out assuming they have the right away. This is not only unsafe for the bicyclist but for anyone traveling behind on auto that needs to quickly stop.	9/22/2022 3:59 PM
112	More trails connected to Boulder Junction/Manitowish Waters system	9/22/2022 3:52 PM
113	More trails! The ones that exist are wonderful.	9/22/2022 3:34 PM

114	Keep it going, with ebikes I will continue to bring my family for generations to villas county for the silent rides, cute towns and amazing paths	9/22/2022 2:59 PM
115	Great biking area. I have no requests.	9/22/2022 2:09 PM
116	More north south trails. Inter county trails. Vilas to Oneida	9/22/2022 1:30 PM
117	My location takes me on county B in Presque Isle until I can get to safer roads.? It would have been good to pave 1.5 feet on the shoulder each side.	9/22/2022 1:27 PM
118	Made the bridges a little easier to ride on. Add trail from Winman to Presque Isle	9/22/2022 1:04 PM
119	The trails are exceptional.	9/22/2022 11:47 AM
120	More trails! Especially River trail to St. Germain and trails to connect CP Trail to Land O Lakes and to Eagle River	9/22/2022 8:51 AM
121	A off road trail from Eagle River to St. Germain	9/22/2022 8:47 AM
122	Increased trail systems. I do not feel safe riding on the roads around here due to inexperienced drivers when bicycles are present, intoxicated drivers and large trucks.	9/22/2022 8:30 AM
123	Close ATV trails. The Town of Conover does not own the County Forest.	9/22/2022 8:09 AM
124	Off road trails inPl	9/22/2022 7:22 AM
125	connect Heart of Vilas to Eagle River and beyond	9/22/2022 5:17 AM
126	Extended trails. Cty B for instance. I'm m an avid biker generally confident in roads but roads like cty B are too narrow and curvy to feel/be safe. Paths are needed there or at least closer access	9/22/2022 5:14 AM
127	Signage asking bicyclists to inform walkers that they are coming up behind them!	9/21/2022 9:10 PM
L28	Can't think of any. Bike trails are impressive and the new Conover-Phelps is GREAT!	9/21/2022 7:24 PM
129	Connect ER to St Germain	9/21/2022 6:38 PM
130	None	9/21/2022 6:37 PM
131	Better existing trail cleanup; County K & County N segments	9/21/2022 6:11 PM
132	Presque Isle needs a bicycle trail or some access to the Heart of Vilas County trail.	9/21/2022 4:53 PM
133	Please keep as is. Some are TOO overdeveloped!	9/21/2022 4:05 PM
134	connect all communities with bike path	9/21/2022 3:47 PM
135	Keep extending the trails; been riding them since original Boulder trail. Keep ATV trails away from bike trails - the dust and gravel really are a safety issue for bicycles. Start thinking of how to handle addition of e-bikes. Many of these riders are not as experienced; what physically slows down a muscle rider doesn't impact an ebike. The hills and turns are fun, but as trails get crowded, becomes an issue.	9/21/2022 3:06 PM
136	We need to create more off-road trails. They can be adjacent to roads. Also, we need to create more trail loops, both short and long.	9/21/2022 2:19 PM
137	More trails	9/21/2022 10:07 AM
138	Better bike signage (share the road) and bike lane designations (painted) in all Vilas County towns, especially those with connecting HOV bike trails.	9/21/2022 7:52 AM
139	Finish the Eagle River to St Germain trail	9/21/2022 7:23 AM
140	More off road trails like those in BJ and MW would be great.	9/21/2022 6:11 AM
141	Addition of rest rooms/rest stops; better direct trail access to eliminate need to ride on busy roads	9/21/2022 12:15 AM
142	Trails	9/20/2022 11:49 PM
143	safe route from Eagle River to St Germain and connector routes going north	9/20/2022 10:27 PM

144	????	9/20/2022 9:03 PM
145	Paved off road trail connecting Conover to Land OLakes and paved off road trail connecting Boulder Junction to Land O Lakes.	9/20/2022 8:36 PM
146	We have easy access to Heart of Vilas County trails - they are beautiful	9/20/2022 8:20 PM
147	Better bicycle routes in Presque Isle township (the ones in Boulder Junction and Mani waters are fantastic).	9/20/2022 8:19 PM
148	maintaining existing trails and expanding them to connect more towns. additional outhouses along the trail	9/20/2022 8:05 PM
149	Paved bike trails in Presque Isle area. One shouldn't have to drive 15 miles to get to a bike trail. It is too bad that an additional 2' of asphalt couldn't have been added to highway B when it was resurfaced. Vehicles pulling boats and trailers cut off bikers so riding on B isn't an option.	9/20/2022 7:44 PM
150	Continue to promote and build bike trails	9/20/2022 7:28 PM
151	Bike lanes on roadways where bike trail options don't exist and to connect or gain access to bike trails.	9/20/2022 6:06 PM
152	I am NOT concerned about safety, I just haven't ridden much in years.	9/20/2022 5:53 PM
153	More mountain bike options, having off road routes utilizing snowmobile trails that are maintaned in the summer	9/20/2022 5:34 PM
154	Fewer loaded Packers fans!	9/20/2022 5:25 PM
155	Connect the trails	9/20/2022 4:29 PM
156	Heart of Vilas expansion to Eagle River	9/20/2022 4:13 PM
157	More trails and connection between existing trails. Trails should be separate from highways.	9/20/2022 3:55 PM
158	Would like to see something done with Hwy S to make it wider or get a separate bike path so we could truly use it as a way to get to Eagle River. Is currently designated a bike route but is very scary to ride on the way it is. Also, would like the Conover trail paved.	9/20/2022 3:20 PM
159	more off road trails	9/20/2022 2:17 PM
160	More connections to more trails. Better loops. More single track/dirt trails.	9/20/2022 1:15 PM
161	More trails to connect to other towns. More winter bike trails	9/20/2022 12:03 PM
162	Try to connect St. Germain with trails to the east	9/20/2022 11:52 AM
163	increasing bike ability to grocery store and main street shops in St Germain would be appreciated (identified cross walks on hy 151)with police enforcement for violators who do not yield	9/20/2022 11:36 AM
164	Development of bike trails in areas where there are none and connect them to existing off road trails. Many of our roads are hilly and/or very curvy making them less safe to ride on the shoulder which is also sometimes not even suitable to bike on.	9/20/2022 10:37 AM
165	More paved trails connecting communities.	9/20/2022 10:32 AM
166	When county highways are repaved would be great to have road a foot wider, so that white lines could be painted leaving 6 inches of pavement for a safety buffer	9/20/2022 10:30 AM
167	greater safety awareness by trail users	9/20/2022 10:17 AM
168	Extended trails	9/20/2022 10:10 AM
169	I ride both roads and paths. Have been a long distance biker too. Would like to see warnings to people who don't ride carefully on the paths - like single file around curves and people talking in groups And I hate the bridges - boards laid across instead of diagonally mostly - I go on the road instead!	9/20/2022 10:02 AM
170	I would like a bike trail to go from the bike trail at hwy 70/South Bay Road in saint Germain, to Eagle River.	9/20/2022 10:01 AM
171	more silent sport trails especially in presque isle	9/20/2022 9:46 AM

172	Keep developing paved trails and bike routes.	9/20/2022 9:42 AM
173	Maintain county roads-they're the best for road biking.	9/20/2022 9:36 AM
174	more bike trails, better parking at trailheads - Three Eagle Trail	9/20/2022 9:35 AM
175	We need a bike trail along Hwy B with a connection between Boulder Junction and Presque Isle	9/20/2022 9:27 AM
176	fine as is	9/20/2022 9:01 AM
177	New tail from Saint Germain to Eagle River & Saint Germain to Woodruff	9/20/2022 8:45 AM
178	Presque Isle	9/20/2022 8:40 AM
179	Prefer single track. Love WinMan.	9/20/2022 8:39 AM
180	Paved trail on Hwy P from W to K	9/20/2022 8:34 AM
181	Presque Isle needs to connect with Manitowish waters trails.	9/20/2022 8:22 AM
182	Extend trails. Presque isle for example.	9/20/2022 8:19 AM
183	More trails	9/20/2022 8:04 AM
184	Signs warning atv users of bicycles entering bike trail at Halberstadt road where bikes cross 70 and access the trail in the wooded lane. Atvs cannot see bicyclists from the atv trail.	9/20/2022 7:50 AM
185	More trails and better maintenance.	9/20/2022 7:47 AM
186	Continue the bike path to Presque Isle	9/20/2022 7:34 AM
187	Very interested in an off road paved path extension along Cut-Off Rd (Cty M) from existing path ending at Dairyman's north to Cty B. B is designated a road bike route by several groups/maps, but M feels narrower and less safe riding on. Finishing that connector would be an important link to Boulder Junction and the Heart of Vilas trail.	9/20/2022 7:30 AM
188	Bike trails near me are fabulous.	9/20/2022 7:28 AM
100	Road route map to identify. Bike trail on CR W from the end of bike route, south of Presque	9/20/2022 7:16 AM
189	Isle, to connect with trail at winman. Riding on W is extremely dangerous.	5/20/2022 1.10 AM
190		9/20/2022 6:45 AM
	Isle, to connect with trail at winman. Riding on W is extremely dangerous.	
190	Isle, to connect with trail at winman. Riding on W is extremely dangerous. More biking trails	9/20/2022 6:45 AM
190 191	Isle, to connect with trail at winman. Riding on W is extremely dangerous. More biking trails More paved trails.	9/20/2022 6:45 AM 9/20/2022 6:27 AM
190 191 192	Isle, to connect with trail at winman. Riding on W is extremely dangerous. More biking trails More paved trails. Adding bike lanes to county roads	9/20/2022 6:45 AM 9/20/2022 6:27 AM 9/20/2022 2:52 AM
190 191 192 193	Isle, to connect with trail at winman. Riding on W is extremely dangerous.         More biking trails         More paved trails.         Adding bike lanes to county roads         Consequences for drivers who harass cyclists, putting them in more dangerous situations         An Actual bike trail around Presque Isle that actually connects to other local trails.	9/20/2022 6:45 AM 9/20/2022 6:27 AM 9/20/2022 2:52 AM 9/20/2022 1:39 AM
190 191 192 193 194	Isle, to connect with trail at winman. Riding on W is extremely dangerous. More biking trails More paved trails. Adding bike lanes to county roads Consequences for drivers who harass cyclists, putting them in more dangerous situations An Actual bike trail around Presque Isle that actually connects to other local trails. Enforcement of improper driving close to cyclists.	9/20/2022 6:45 AM 9/20/2022 6:27 AM 9/20/2022 2:52 AM 9/20/2022 1:39 AM 9/19/2022 11:42 PM
190 191 192 193 194 195	Isle, to connect with trail at winman. Riding on W is extremely dangerous. More biking trails More paved trails. Adding bike lanes to county roads Consequences for drivers who harass cyclists, putting them in more dangerous situations An Actual bike trail around Presque Isle that actually connects to other local trails. Enforcement of improper driving close to cyclists. More seperated trails and some shoulder improvements but leave k and razorback as they are Be sure to recognize that motorized activities are inherently incompatible with non motorized	9/20/2022 6:45 AM 9/20/2022 6:27 AM 9/20/2022 2:52 AM 9/20/2022 1:39 AM 9/19/2022 11:42 PM 9/19/2022 10:44 PM
190 191 192 193 194 195 196	Isle, to connect with trail at winman. Riding on W is extremely dangerous. More biking trails More paved trails. Adding bike lanes to county roads Consequences for drivers who harass cyclists, putting them in more dangerous situations An Actual bike trail around Presque Isle that actually connects to other local trails. Enforcement of improper driving close to cyclists. More seperated trails and some shoulder improvements but leave k and razorback as they are Be sure to recognize that motorized activities are inherently incompatible with non motorized activities.	9/20/2022 6:45 AM 9/20/2022 6:27 AM 9/20/2022 2:52 AM 9/20/2022 1:39 AM 9/19/2022 11:42 PM 9/19/2022 10:44 PM 9/19/2022 10:09 PM
190 191 192 193 194 195 196 197	Isle, to connect with trail at winman. Riding on W is extremely dangerous. More biking trails More paved trails. Adding bike lanes to county roads Consequences for drivers who harass cyclists, putting them in more dangerous situations An Actual bike trail around Presque Isle that actually connects to other local trails. Enforcement of improper driving close to cyclists. More seperated trails and some shoulder improvements but leave k and razorback as they are Be sure to recognize that motorized activities are inherently incompatible with non motorized activities. Road shoulder and signed bike routes	9/20/2022 6:45 AM 9/20/2022 6:27 AM 9/20/2022 2:52 AM 9/20/2022 1:39 AM 9/19/2022 11:42 PM 9/19/2022 10:44 PM 9/19/2022 10:09 PM 9/19/2022 10:08 PM
190 191 192 193 194 195 196 197 198	Isle, to connect with trail at winman. Riding on W is extremely dangerous. More biking trails More paved trails. Adding bike lanes to county roads Consequences for drivers who harass cyclists, putting them in more dangerous situations An Actual bike trail around Presque Isle that actually connects to other local trails. Enforcement of improper driving close to cyclists. More seperated trails and some shoulder improvements but leave k and razorback as they are Be sure to recognize that motorized activities are inherently incompatible with non motorized activities. Road shoulder and signed bike routes Keep up the fine work and extend our existing bike trails - they're a treasure	9/20/2022 6:45 AM 9/20/2022 6:27 AM 9/20/2022 2:52 AM 9/20/2022 1:39 AM 9/19/2022 11:42 PM 9/19/2022 10:44 PM 9/19/2022 10:09 PM 9/19/2022 10:08 PM 9/19/2022 9:56 PM
190 191 192 193 194 195 196 197 198 199	Isle, to connect with trail at winman. Riding on W is extremely dangerous. More biking trails More paved trails. Adding bike lanes to county roads Consequences for drivers who harass cyclists, putting them in more dangerous situations An Actual bike trail around Presque Isle that actually connects to other local trails. Enforcement of improper driving close to cyclists. More seperated trails and some shoulder improvements but leave k and razorback as they are Be sure to recognize that motorized activities are inherently incompatible with non motorized activities. Road shoulder and signed bike routes Keep up the fine work and extend our existing bike trails - they're a treasure Trail from Powell RD to Greer's pier in Man Waters Need a bike trail from Powell Rd/Hwy 51 in Manitowish Wayers. to north Creek Rd in Boulder	9/20/2022 6:45 AM 9/20/2022 6:27 AM 9/20/2022 2:52 AM 9/20/2022 1:39 AM 9/19/2022 11:42 PM 9/19/2022 10:44 PM 9/19/2022 10:09 PM 9/19/2022 10:08 PM 9/19/2022 9:56 PM 9/19/2022 9:51 PM
190 191 192 193 194 195 196 197 198 199 200	Isle, to connect with trail at winman. Riding on W is extremely dangerous. More biking trails More paved trails. Adding bike lanes to county roads Consequences for drivers who harass cyclists, putting them in more dangerous situations An Actual bike trail around Presque Isle that actually connects to other local trails. Enforcement of improper driving close to cyclists. More seperated trails and some shoulder improvements but leave k and razorback as they are Be sure to recognize that motorized activities are inherently incompatible with non motorized activities. Road shoulder and signed bike routes Keep up the fine work and extend our existing bike trails - they're a treasure Trail from Powell RD to Greer's pier in Man Waters Need a bike trail from Powell Rd/Hwy 51 in Manitowish Wayers. to north Creek Rd in Boulder Jct	9/20/2022 6:45 AM 9/20/2022 6:27 AM 9/20/2022 2:52 AM 9/20/2022 1:39 AM 9/19/2022 11:42 PM 9/19/2022 10:44 PM 9/19/2022 10:09 PM 9/19/2022 10:08 PM 9/19/2022 9:56 PM 9/19/2022 9:51 PM

	the area, especially ones that route bikers down scenic roads like Crab Lake Rd (Presque Isle).	
204	More trails connecting to existing trails, preferably off road. Along highways would also be ok.	9/19/2022 9:23 PM
205	More trails	9/19/2022 9:18 PM
206	None	9/19/2022 8:59 PM
207	Just roads that are smoother (newer asphalt). Current bike trails are awesome.	9/19/2022 8:58 PM
208	No new bike trails in Presque Isle except along Highway B or W.	9/19/2022 8:57 PM
209	Connect Presque Isle to BJ and MWW trails	9/19/2022 8:48 PM
210	Presque Ilse needs bike trails to link with other towns.	9/19/2022 8:45 PM
211	Keep expanding, this is an amazing place for cyclists and we have many, many friends up throughout the spring, summer, and fall for biking and they all love it (and spend a fair amount of money)	9/19/2022 8:41 PM
212	More paved trails	9/19/2022 8:40 PM
213	More off highway paved trails. I'm not one to ride on highways/county paved roads. Wider shoulder for bike trails.	9/19/2022 8:39 PM
214	More well designed mtb and fatbike trails between minacqua and Presque Isle. Also, a paved roadbiking route from boulder junction to minacqua, the minacqua to manitowish (along 51)	9/19/2022 8:39 PM
215	more paved trails for road cyclists	9/19/2022 8:33 PM
16	None, all very nice	9/19/2022 8:22 PM
217	Trail finished to St Germain from Eagle River.	9/19/2022 5:03 PM
218	Additional off road trails (paved) would be nice. Love biking on newly paved roads.	9/19/2022 4:35 PM
219	More connections between communities- Conover to Eagle River, Conover to Land O Lakes	9/19/2022 4:20 PM
220	The paved trails should have signs telling people to bike single file. Also center lines would be nice. Too many people use the whole trail and there are many blind corners due to all the trees.	9/19/2022 4:01 PM
221	More trails off the road	9/19/2022 2:51 PM
222	More biking trails separate from roads	9/19/2022 1:55 PM
23	more connected trails!! connect phelps-conover to eagle	9/19/2022 1:44 PM
224	Adding on to the existing trails to connect more towns. Most of the existing trails are in great shape & well maintained. The Conover-Phelps Trail could use some maintenance to control the ruts & weeds.	9/19/2022 1:30 PM
25	Great trails! Keep up the good work on developing trails!	9/19/2022 1:07 PM
226	Love separate trails away from motorized vehicles. We do not like to ride roads or share trail with utv/atvs	9/19/2022 1:01 PM
227	Less comfortable on roads every day. Too many speeding distracted drivers. Please connect ER and StG with an off road trail. ER is missing the boat on this opportunity.	9/19/2022 12:54 PM
228	Connecting various trails together including the Eagle River to St Germain, Conover to Land O Lakes and Eagle River.	9/19/2022 12:33 PM
229	Need more trails for those who live in St. Germain. Go east toward Eagle River please. What little we have is very nice.	9/19/2022 11:34 AM
30	Question 20 is poorly conceived. I am an enthusiastic bicyclist but not comfortable on roads.	9/19/2022 11:08 AM
31	Attitudes of the people, not the trails	9/19/2022 11:04 AM
232	More trails	9/19/2022 10:47 AM
33	Extending bike trail from Arbor Vitae to intersection at M and N.	9/19/2022 10:32 AM

234	Need to connect and pave trail systems in Phelps, Conover, Land o Lake, and Eagle River to get full economic benefit	9/19/2022 10:26 AM
235	Add more separate bike routes within right-of-way but physically separated from roads. Biking is a good alternative to driving when a separate path is available.	9/19/2022 10:08 AM
236	We love the bicycle trails. Don't like the idea of sharing them with motorized vehicles such as ATVs or motorcycles.	9/19/2022 10:04 AM
237	Riding all over the county I find the eastern side in need of either more specific bike trails or safer road ways. I ride county Rd S 50 plus times a year to get to other trails and it is the most dangerous ride ever. Needs either a bike lane or a trail, preferred trai.	9/19/2022 10:01 AM
238	Three Eagle Trail gates are NOT user friendly to recumbent trikes! Gates close too narrow, and have to actually get off and lift trike to pass through! If they could be raised higher so trike could fit under, or if they right and left were staggered so we could put one side through and then the other, that would help.	9/19/2022 9:51 AM
239	Bathrooms	9/19/2022 9:26 AM
240	More bike paths	9/19/2022 9:25 AM
241	more trails linking communities	9/19/2022 8:48 AM
242	Alternative to cross Hwy 70. (Lights? Ridge?)	9/19/2022 8:45 AM
243	trail system that leads north to conover and west to St.Germain from Eagle River	9/19/2022 8:25 AM
244	Should have some type of annual pass to use the bike trail, just like atvs and snowmobiles. Use for trail maintenance and development.	9/19/2022 7:06 AM
245	LOVE the paved bike trails we have!	9/18/2022 9:57 PM
246	Doing great on Bicycle offerings. The new trails at Fernridge are outstanding. The Heart of Vilas world class! Let's connect Eagle River to St. Germain with a bicycle trail.	9/18/2022 9:30 PM
247	Extend the Heart of Vilas Trail to Eagle River. Have better signage for routes. Educate motorists & cyclists as to their rights and responsibilities	9/18/2022 6:58 PM
248	Definitely prefer bike trails and not riding with traffic.	9/18/2022 6:17 PM
249	Trail system is extensive and quality.	9/18/2022 5:11 PM
250	pave trail to eagle river	9/18/2022 3:47 PM
251	Connecting heart of vilas to 3 eagle. Connecting mercer to winman. Separate trail off road.	9/18/2022 2:29 PM
252	None	9/18/2022 2:21 PM
253	Perhaps speed limits for electric bikes on the bike trail. It is disconcerting to have them zoom by so fast when bicycling	9/18/2022 1:44 PM
254	More designated bike routes like Hwy J.	9/18/2022 11:29 AM
255	More Bike trails and lanes on roads	9/18/2022 11:17 AM
256	I believe completing the missing trail link from St. Germain to Eagle River, along Hwy 70, will be a big attraction for bicycling tourists.	9/18/2022 11:04 AM
257	None	9/18/2022 10:34 AM
258	Safer / better access to paved trails from residential areas north of St. Germain.	9/18/2022 10:06 AM
259	More paved, connected trails & parking areas	9/18/2022 9:45 AM
260	Keep connecting bicycle paths so one can ride from Three Lakes to Manitowish Waters, as an example.	9/18/2022 9:31 AM
261	Continue to connect network of bike trails	9/18/2022 9:15 AM
262	Better signage	9/18/2022 9:11 AM
263	Create beautiful paved trails in the Conover/Phelps/Land O Lakes areas. Like the trails in the	9/18/2022 8:53 AM

267None9/19/2022 8:12 AM268Re above: I don't like riding on roads with more than minimal traffic. Extending the trail from St Germain to Eagle River would be excellent9/18/2022 7:10 AM268An occasional port a potty would be great9/18/2022 6:34 AM270I would like to see Eagle River connect to the Heart of Vilas trail.9/18/2022 5:59 AM271More cansist rentals9/17/2022 9:53 PM272bicyclists. Especially multiple day indes.9/17/2022 9:14 PM273Extend bike trails. The more you build and more they're connected will attract more 9/17/2022 9:00 PM274Bike trail access on Hwy 155 to st g or sayner-trails we have near us are good though9/17/2022 9:36 PM275Frinish the Vilas Loop!!! The bike trail is amazing. A counter was placed at H and K and connecting to 3 lakes9/17/2022 8:36 PM276Finish heart of Vilas trail with the addition of Rivertrail in Eagle River to complete the connecting to 3 lakes9/17/2022 7:32 PM277More trails, especially in Presque Isle and Winchester9/17/2022 7:32 PM278One of the biggest improvements would be to develop bike trails to connect from Land O' Lakes to Convoer-Phelps to Eagle River and then to the HoV trail is St. Germain.9/17/2022 7:21 PM280No hills9/17/2022 7:22 PM281more paved and gravel trails for all types of bicycles (road bikes, gravel bikes, mountain bikes, lakes, b-especially extension of the trail to Eagle River9/17/2022 7:21 PM282We have beautiful paved trails. Keep bicycles of all roads and on the trails9/17/2022 7:21 PM283		west part of the county and the Highland Forest area.	
266No bike trail off 155 hard to transport bike to trail off of 70918/2022 8:20 AM267None91/8/2022 8:12 AM268Re above: 1 don't like riding on roads with more than minimal traffic. Extending the trail from St grinamin to Eagle River would be eyecal91/8/2022 7:10 AM269An occasional port a potty would be great91/8/2022 5:59 AM270I would like to see Eagle River connect to the Heart of Vilas trail.91/8/2022 5:59 AM271More eassist rentals91/7/2022 9:33 PM272bicyclists. Especially multiple day riders.91/7/2022 9:31 PM273Extend bike trail form St Germain to Eagle River91/7/2022 9:30 PM274Bike trail access on Hwy 155 to st g or asynet-trails we have near us are good though91/7/2022 9:34 PM275Finish the Vilas LoopII! The bike trail is amazing. A counter was placed at H and K and connecting to 3 lakes91/7/2022 8:34 PM276Finish heart of Vilas trail with the addition of Rivertrail in Eagle River to complete the connecting to 3 lakes91/7/2022 8:34 PM276Finish heart of Vilas trail with the addition of Rivertrail in Eagle River to complete the connecting to 3 lakes91/7/2022 8:34 PM277More trails, especially in Presque Isle and Winchester91/7/2022 8:34 PM278Che of the biggest improvements would be to develop bike trails to connect from Land O' Lakes to Convoer-Philes to Eagle River and hen to the HoV trail's St. Germain.91/7/2022 7:45 PM278No a hilis91/7/2022 7:45 PM91/7/2022 7:45 PM279In deal the off road bike trails around BoulderJunction. The	264	Paved trail improvements in the St Germain area	9/18/2022 8:35 AM
267None9/19/2022 8:12 AM268Re above: I don't like ning on roads with more than minimal traffic. Extending the trail from St9/18/2022 7:10 AM269An occasional port a potty would be excellent9/18/2022 6:34 AM270I would like to see Eagle River connect to the Heart of Vilas trail.9/18/2022 6:34 AM271More cassist rentals9/17/2022 9:59 AM272bicyclists. Especially multiple day rides.9/17/2022 9:59 AM273Extend bike trails. The more you build and more they're connected will attract more9/17/2022 9:00 PM274Bike trail access on Hwy 155 to st g or sayner-trails we have near us are good though9/17/2022 9:36 PM275Frinish the Vilas LoopII! The bike trail is amazing. A counter was placed at H and K and connecting to 3 lakes9/17/2022 8:36 PM276Finish heart of Vilas trail with the addition of Rivertrail in Eagle River to complete the connecting to 3 lakes9/17/2022 7:32 PM278One of the biggest improvements would be to develop bike trails to connect from Land O' Lakes to Conveer-Phelps to Eagle River and then to the Ho'V trail is St. Germain.9/17/2022 7:32 PM279Inde all the off road bike trails around BoulderJunction. The above selections don't apply.9/17/2022 7:45 PM280No hills9/17/2022 7:45 PM281more paved and gravel trails. Keep bicycles (road bike, gravel bikes, mountain bikes, late hise, rebukes) - especially extension of the St. Germain Trail to Eagle River9/17/2022 7:45 PM282We have beautiful paved trails. Keep bicycles off all roads and on the trails9/17/2022 6:47 PM	265	Love the bike trails along the county highways	9/18/2022 8:23 AM
Readow:         I don't like riding on roads with more than minimal traffic. Extending the trail from St Germain to Eagle River would be excellent         9/18/2022 1:0 AM           269         An occasional port a potty would be great         9/18/2022 5:59 AM           270         I would like to see Eagle River connect to the Heart of Vilas trail.         9/18/2022 5:59 AM           271         More eassist retrails         9/17/2022 9:33 PM           272         More connected bike trails. The more you build and more they're connected will attract more bicyclists. Especially multiple day riders.         9/17/2022 9:34 PM           273         Extend bike trail from St Germain to Eagle River         9/17/2022 9:34 PM           274         Bike trail access on thwy 155 to st or sayner-trails we have near us are good though         9/17/2022 8:35 PM           275         Finish the Vilas Loop!!! The bike trail is amazing. A counter was placed at H and K and registered over 25000 users to date!         9/17/2022 8:32 PM           276         Forie the biggest rimprovements would be to develop bike trails to connect from Land O' Likes to Convoer-Phyles to Eagle River and then to the HoV Itali St. Germain.         9/17/2022 7:52 PM           278         I deal the off road bike trails around BoulderJunction. The above selections don't apply, 111         9/17/2022 7:22 PM           279         I ride all the off road bike trails for all types of bicycles (road bikes, gravel bikes, mountain bikes, fat bikes, e-bikes) - especially extension of the St. G	266	No bike trail off 155 hard to transport bike to trail off of 70	9/18/2022 8:20 AM
Germain to Eagle River would be excellent269An occasional port a polty would be great9/18/2022 6.34 AM270I would like to see Eagle River connect to the Heart of Vilas trail.9/18/2022 6.35 AM271More eassist rentals9/17/2022 9.13 PM272Bicyclists: Especially multiple day riders.9/17/2022 9.14 PM273Extend bike trails. The more you build and more they're connected will attract more9/17/2022 9.02 PM274Bike trail access on Hwy 155 to st g or sayner-trails we have near us are good though9/17/2022 8.36 PM274Bike trail access on Hwy 155 to st g or sayner-trails we have near us are good though9/17/2022 8.32 PM275Finish the Vilas Loop!!! The bike trail is amazing. A counter was placed at H and K and9/17/2022 8.32 PM276More trails, especially in Presque Isle and Winchester9/17/2022 8.32 PM277More trails, especially in Presque Isle and Winchester9/17/2022 8.32 PM278Che of the biggest improvements would be to develop bike trails to connect from Land O'9/17/2022 7.32 PM279Inde all the off road bike trails around Boulde-Junction. The above selections don't apply, III9/17/2022 7.45 PM279More trails, especially extension of the St. Germain Trail to Eagle River9/17/2022 7.02 PM270More trails, especially estension of the St. Germain Trail to Eagle River9/17/2022 7.45 PM271More trails, to eagle River and then isse9/17/2022 7.02 PM272Mark the activation of atviralis the all reads and gravel trails for all types of bicycles (road bikes, gravel bikes, mountain bik	267	None	9/18/2022 8:12 AM
270I would like to see Eagle River connect to the Heart of Vilas trail.9/18/2022 5:59 AM271More eassist rentals9/17/2022 9:53 PM272More eassist rentals9/17/2022 9:14 PM273Extend bike trail from St Germain to Eagle River9/17/2022 9:14 PM274Bike trail access on Hwy 155 to st g or sayner-trails we have near us are good though9/17/2022 8:36 PM275Finish the Vilas Loop!!! The bike trail is amazing. A counter was placed at H and K and9/17/2022 8:36 PM276Finish the Vilas trail with the addition of Rivertrail in Eagle River to complete the connecting to 3 lakes9/17/2022 8:32 PM276Finish hear of Vilas trail with the addition of Rivertrail in Eagle River to complete the connecting to 3 lakes9/17/2022 8:32 PM277More trails, especially in Presque Isle and Winchester9/17/2022 8:32 PM278Den of the biggest improvements would be to develop bike trails to connect from Land O' Lakes to Convoer-Phelps to Eagle River and then to the HoV trail is St. Germain9/17/2022 7:45 PM279I ride all the off road bike trails around BoulderJunction. The above selections don't apply, I'I mark one., I don't ride on roads.9/17/2022 7:21 PM281more paved and gravel trails for all types of bicycles (road bikes, gravel bikes, mountain bikes.9/17/2022 6:47 PM282We have beautiful paved trails. Keep bicycles off all roads and on the trails9/17/2022 6:47 PM283Prevent intersection n of atv trails with bike trails9/17/2022 6:47 PM284Fixes of humpy section state of Highway M. I'd also like to see improvements to the souts	268		9/18/2022 7:10 AM
271More easist rentals9/17/2022 9:53 PM272More connected bike trails. The more you build and more they're connected will attract more bicyclists. Especially multiple day iders.9/17/2022 9:14 PM273Extend bike trail from St Germain to Eagle River9/17/2022 9:00 PM274Bike trail access on Hwy 155 to st g or asymer-trails we have near us are good though9/17/2022 8:36 PM275Finish the Vilas LoogIII The bike trail is amazing. A counter was placed at H and K and registered over 25000 users to date!9/17/2022 8:32 PM276Finish hear of Vilas trail with the addition of Rivertrail in Eagle River to complete the connecting to 3 lakes9/17/2022 8:32 PM277More trails, especially in Presque Isle and Winchester9/17/2022 8:32 PM278One of the biggest improvements would be to develop bike trails to connect from Land O' Lakes to Convoer-Phelps to Eagle River and then to the HoV trail is St. Germain.9/17/2022 7:45 PM279I ride all the of troad bike trails round BoulderJunction. The above selections dont apply, III mark one, I don't ride on roads.9/17/2022 7:45 PM280No hills9/17/2022 7:45 PM281more paved and gravel trails. Keep bicycles (road bikes, gravel bikes, mountain bikes.9/17/2022 7:45 PM282We have beautiful paved trails. Keep bicycles of all roads and on the trails9/17/2022 6:47 PM283Prevent intersection of atv trails with bike trails9/17/2022 6:47 PM284Fixes of humpy sections just east of Highway M. I'd also like to see improvements to the section that crosse the St. Germain River/dam area, like a clearly marked alternative	269	An occasional port a potty would be great	9/18/2022 6:34 AM
272More connected bike trails. The more you build and more they're connected will attract more bicyclists. Especially multiple day riders.9/17/2022 9:14 PM273Extend bike trail from SI Germain to Eagle River9/17/2022 8:54 PM274Bike trail access on Hwy 155 to st g or sayner-trails we have near us are good though9/17/2022 8:54 PM275Finish the Vilas Loop!!! The bike trail is amazing. A counter was placed at H and K and registered over 25000 users to date!9/17/2022 8:32 PM276Finish heart of Vilas trail with the addition of Rivertrail in Eagle River to complete the connecting to 3 lakes9/17/2022 8:32 PM277More trails, especially in Presque Isle and Winchester9/17/2022 7:52 PM278One of the biggest improvements would be to develop bike trails to connect from Land O' mark one., 1 don't foral bike trails around BoulderJunction. The above selections don't apply, I'll mark one., 1 don't doite trails for all types of bicycles (road bikes, gravel bikes, mountain bikes, gravel fat bikes, e-bikes) - especially extension of the St. Germain Trail to Eagle River9/17/2022 7:02 PM280No hills9/17/2022 7:02 PM9/17/2022 6:47 PM281Frevent intersection n datv trails with bike trails9/17/2022 6:47 PM282We have beautiful paved trails. Keep bicycles off all roads and on the trails9/17/2022 6:47 PM283Prevent intersection n datv trails with bike trails9/17/2022 6:41 PM284Fixes of burpy sections just east of Highway M. I'd also like to see improvements to the lare on Hwy. 70 that avoids the dam area.9/17/2022 6:41 PM285Expansion of bike trails at Fern Ridge	270	I would like to see Eagle River connect to the Heart of Vilas trail.	9/18/2022 5:59 AM
bicyclists. Especially multiple day riders.273Extend bike trail from SI Germain to Eagle River9/17/2022 9:00 PM274Bike trail access on Hwy 155 to st g or sayner-trails we have near us are good though9/17/2022 8:36 PM275Finish the Vilas Loop!!! The bike trail is amazing. A counter was placed at H and K and9/17/2022 8:32 PM276Finish heart of Vilas trail with the addition of Rivertrail in Eagle River to complete the connecting to 3 lakes9/17/2022 8:32 PM277More trails, especially in Presque Isle and Winchester9/17/2022 8:32 PM278One of the biggest improvements would be to develop bike trails to connect from Land O' lakes to Convoer-Phelps to Eagle River and then to the HoV trail is St. Germain.9/17/2022 7:52 PM279Iride all the off road bike trails around BoulderJunction. The above selections dont apply, I'll mark one., I dont ride on roads.9/17/2022 7:02 PM280No hilis9/17/2022 7:02 PM9/17/2022 6:47 PM281more paved and gravel trails for all types of bicycles (road bikes, gravel bikes, mountain bikes, 9/17/2022 6:47 PM9/17/2022 6:47 PM282We have beautiful paved trails. Keep bicycles off all roads and on the trails9/17/2022 6:41 PM283Fixes of bumpy Sections just east of Highway M. I'd also like to see improvements to the section that crosses the St. Germain River/dam area, like a clearly marked alternative bike section that crosses the St. Germain River/dam area, like a clearly marked alternative bike lane on Hwy. 70 that avoids the dam area.9/17/2022 6:41 PM284Kees of bumpy sections just east of Highway M. I'd also like to see improvements to the se	271	More eassist rentals	9/17/2022 9:53 PM
274Bike trail access on Hwy 155 to st g or sayner-trails we have near us are good though9/17/2022 8:54 PM275Finish the Vilas Loop!!! The bike trail is amazing. A counter was placed at H and K and registered over 25000 users to date!9/17/2022 8:36 PM276Finish heart of Vilas trail with the addition of Rivertrail in Eagle River to complete the connecting to 3 lakes9/17/2022 8:32 PM277More trails, especially in Presque Isle and Winchester9/17/2022 8:32 PM278One of the biggest improvements would be to develop bike trails to connect from Land O' Lakes to Convoer-Phelps to Eagle River and then to the HoV trail is St. Germain.9/17/2022 7:52 PM279I ride all the off road bike trails around BoulderJunction. The above selections don't apply, I'll mark one,. I don't ride on roads.9/17/2022 7:22 PM280No hills9/17/2022 7:02 PM281more paved and gravel trails for all types of bicycles (road bikes, gravel bikes, mountain bikes. g 1/17/2022 6:47 PM282We have beautiful paved trails. Keep bicycles off all roads and on the trails9/17/2022 6:47 PM283Prevent intersection n of atv trails with bike trails9/17/2022 6:41 PM284Fixes of bumpy sections just east of Highway M. I'd also like to see improvements to the section that croses the St. Germain River/dam area, like a clearly marked alternative bike a game changer9/17/2022 5:43 PM285Expansion of bike trails in eastern Vilas county. The new Conover - Phelps trail is outstanding. Please use your influence to get the proposed River Trail off the ground. It could be a game changer9/17/2022 5:43 PM286We need more bi	272		9/17/2022 9:14 PM
275Finish the Vilas Loop!!! The bike trail is amazing. A counter was placed at H and K and registered over 25000 users to date!9/17/2022 8:36 PM276Finish heart of Vilas trail with the addition of Rivertrail in Eagle River to complete the connecting to 3 lakes9/17/2022 8:32 PM277More trails, especially in Presque Isle and Winchester9/17/2022 8:32 PM278One of the biggest improvements would be to develop bike trails to connect from Land O' Lakes to Convoer-Phelps to Eagle River and then to the HoV trail is St. Germain.9/17/2022 7:52 PM279I ride all the off road bike trails around BoulderJunction. The above selections don't apply, I'll mark one,. I don't ride on roads.9/17/2022 7:21 PM280No hills9/17/2022 7:22 PM281more paved and gravel trails for all types of bicycles (road bikes, gravel bikes, mountain bikes, fat bikes, e-bikes) - especially extension of the St. Germain Trail to Eagle River9/17/2022 6:47 PM282We have beautiful paved trails. Keep bicycles off all roads and on the trails9/17/2022 6:47 PM283Prevent intersection n of atv trails with bike trails9/17/2022 6:41 PM284Fixes of bumpy sections just east of Highway M. I'd also like to see improvements to the section that crosses the St. Germain River/dam area, like a clearly marked alternative bike lane on Hwy. 70 that avoids the dam area.9/17/2022 5:43 PM285Expansion of bike trails ystem.9/17/2022 5:43 PM286We need more bike trails a term Ridge and development of Musky Mountain9/17/2022 5:43 PM287Additional mountain bike trails a term Ridge and development of Musky Mountain <td< td=""><td>273</td><td>Extend bike trail from St Germain to Eagle River</td><td>9/17/2022 9:00 PM</td></td<>	273	Extend bike trail from St Germain to Eagle River	9/17/2022 9:00 PM
registered over 25000 users to date!276Finish heart of Vilas trail with the addition of Rivertrail in Eagle River to complete the connecting to 3 lakes9/17/2022 8:32 PM277More trails, especially in Presque Isle and Winchester9/17/2022 8:19 PM278One of the biggest improvements would be to develop bike trails to connect from Land O' Lakes to Convoer-Phelps to Eagle River and then to the HoV trail is St. Germain.9/17/2022 7:45 PM279I ride all the off road bike trails around BoulderJunction. The above selections don't apply. I'II mark one I don't ride on roads.9/17/2022 7:45 PM280No hills9/17/2022 7:20 PM281more paved and gravel trails for all types of bicycles (road bikes, gravel bikes, mountain bikes, at bikes, e-bikes) - especially extension of the St. Germain Trail to Eagle River9/17/2022 6:47 PM281We have beautiful paved trails. Keep bicycles off all roads and on the trails9/17/2022 6:45 PM283Prevent intersection n of atv trails with bike trails9/17/2022 6:41 PM284Expansion of bike trails ato of Highway M. I'd also like to see improvements to the section that crosses the St. Germain River/dam area, like a clearly marked alternative bike lean en Mw. 70 that avoids the dam area.9/17/2022 6:41 PM285Expansion of bike trails in eastern Vilas county. The new Conover - Phelps trail is be a game changer9/17/2022 5:43 PM286Route from Half Mile road to town of St. Germain9/17/2022 5:43 PM287Moritarian pike trails in Boulder Junction and Manitowish Waters.9/17/2022 5:10 PM288Route from Half Mile road to town of St. Germain </td <td>274</td> <td>Bike trail access on Hwy 155 to st g or sayner-trails we have near us are good though</td> <td>9/17/2022 8:54 PM</td>	274	Bike trail access on Hwy 155 to st g or sayner-trails we have near us are good though	9/17/2022 8:54 PM
connecting to 3 lakes277More trails, especially in Presque Isle and Winchester9/17/2022 8:19 PM278One of the biggest improvements would be to develop bike trails to connect from Land O Lakes to Convoer-Phelps to Eagle River and then to the HOV trail is St. Germain.9/17/2022 7:52 PM279I ride all the off road bike trails around BoulderJunction. The above selections don't apply, III mark one. I don't ride on roads.9/17/2022 7:21 PM280No hills9/17/2022 7:02 PM281more paved and gravel trails for all types of bicycles (road bikes, gravel bikes, mountain bikes, fat bikes, e-bikes) - especially extension of the St. Germain Trail to Eagle River9/17/2022 6:47 PM282We have beautiful paved trails. Keep bicycles off all roads and on the trails9/17/2022 6:47 PM283Prevent intersection n of atv trails with bike trails9/17/2022 6:41 PM284Fixes of bumpy sections just east of Highway M. I'd also like to see improvements to the section that crosses the St. Germain River/dam area, like a clearly marked alternative bike ane on Hwy. 70 that avoids the dam area. like a clearly marked alternative bike be a game changer9/17/2022 6:41 PM285Expansion of bike trails system.9/17/2022 6:42 PM286Route from Half Mile road to town of St. Germain Buryer/dam area, like a clearly marked alternative bike be a game changer9/17/2022 5:43 PM287Informe-bike trails in Boulder Junction and Manitowish Waters.9/17/2022 5:42 PM288Route from Half Mile road to town of St. Germain9/17/2022 5:10 PM289Impressed with bike trails in Boulder Junction and Manitowis	275		9/17/2022 8:36 PM
278One of the biggest improvements would be to develop bike trails to connect from Land O' Lakes to Convoer-Phelps to Eagle River and then to the HoV trail is St. Germain.9/17/2022 7:52 PM279I ride all the off road bike trails around BoulderJunction. The above selections don't apply, I'll mark one, I don't ride on roads.9/17/2022 7:21 PM280No hills9/17/2022 7:21 PM281more paved and gravel trails for all types of bicycles (road bikes, gravel bikes, mountain bikes, fat bikes, e-bikes) - especially extension of the St. Germain Trail to Eagle River9/17/2022 6:47 PM282We have beautiful paved trails. Keep bicycles off all roads and on the trails9/17/2022 6:47 PM283Prevent intersection n of atv trails with bike trails9/17/2022 6:41 PM284Fixes of bumpy sections just east of Highway M. I'd also like to see improvements to the lane on Hwy. 70 that avoids the dam area.9/17/2022 6:41 PM285Expansion of bike trails in eastern Vilas county. The new Conover - Phelps trail is outstanding. Please use your influence to get the proposed River Trail of the ground. It could be a game changer9/17/2022 5:43 PM286Route from Half Mile road to town of St. Germain9/17/2022 5:30 PM287Additional mountain bike trails at Fern Ridge and development of Musky Mountain9/17/2022 5:30 PM288Route from Half Mile road to town of St. Germain9/17/2022 5:30 PM289Impressed with bike trails in Boulder Junction and Manitowish Waters.9/17/2022 5:10 PM289Inform e-bikers that their excess speed makes them a danger to rider and others on the trail.9/17/2022 5:10 PM <t< td=""><td>276</td><td></td><td>9/17/2022 8:32 PM</td></t<>	276		9/17/2022 8:32 PM
Lakes to Convoer-Phelps to Eagle River and then to the HoV trail is St. Germain.279I ride all the off road bike trails around BoulderJunction. The above selections don't apply, I'll mark one,. I don't ride on roads.9/17/2022 7:21 PM280No hills9/17/2022 7:21 PM281more paved and gravel trails for all types of bicycles (road bikes, gravel bikes, mountain bikes, fat bikes, e-bikes) - especially extension of the St. Germain Trail to Eagle River9/17/2022 7:02 PM282We have beautiful paved trails. Keep bicycles off all roads and on the trails9/17/2022 6:47 PM283Prevent intersection n of atv trails with bike trails9/17/2022 6:47 PM284Fixes of bumpy sections just east of Highway M. I'd also like to see improvements to the section that crosses the St. Germain River/dam area, like a clearly marked alternative bike lane on Hwy. 70 that avoids the dam area.9/17/2022 6:11 PM285Expansion of bike trails system.9/17/2022 6:11 PM286Route from Half Mile road to town of St. Germain outstanding. Please use your influence to get the proposed River Trail off the ground. It could be a game changer9/17/2022 5:30 PM287Additional mountain bike trails at Fern Ridge and development of Musky Mountain9/17/2022 5:30 PM289Impressed with bike trails in Boulder Junction and Manitowish Waters.9/17/2022 3:29 PM291Extend Eagle River trail to St Germain9/17/2022 3:29 PM292Continue to update and add mileage to paved bike trails. Keep utv/at wawy from bikectrails.9/17/2022 3:06 PM293Safety- bike lanes plus off road trails due to heavy traffic9/17/2022 3:	277	More trails, especially in Presque Isle and Winchester	9/17/2022 8:19 PM
mark one, I dont ride on roads.9/17/2022 7:21 PM280No hills9/17/2022 7:02 PM281more paved and gravel trails for all types of bicycles (road bikes, gravel bikes, mountain bikes, at bikes, e-bikes) - especially extension of the St. Germain Trail to Eagle River9/17/2022 7:02 PM282We have beautiful paved trails. Keep bicycles off all roads and on the trails9/17/2022 6:47 PM283Prevent intersection n of atv trails with bike trails9/17/2022 6:45 PM284Fixes of bumpy sections just east of Highway M. I'd also like to see improvements to the section that crosses the St. Germain River/dam area, like a clearly marked alternative bike lane on Hwy. 70 that avoids the dam area.9/17/2022 6:41 PM285Expansion of bike trails system.9/17/2022 6:41 PM286We need more bike trails in eastern Vilas county. The new Conover - Phelps trail is outstanding. Please use your influence to get the proposed River Trail off the ground. It could be a game changer9/17/2022 5:42 PM287Additional mountain bike trails at Fern Ridge and development of Musky Mountain9/17/2022 5:30 PM289Impressed with bike trails in Boulder Junction and Manitowish Waters.9/17/2022 5:10 PM290Inform e-bikers that their excess speed makes them a danger to rider and other trail.9/17/2022 3:29 PM291Extend Eagle River trail to St Germain9/17/2022 3:06 PM292Continue to update and add mileage to paved bike trails. Keep utv/atv away from bikectrails.9/17/2022 3:06 PM293Safety- bike lanes plus off road trails due to heavy traffic9/17/2022 10:38 AM	278		9/17/2022 7:52 PM
281more paved and gravel trails for all types of bicycles (road bikes, gravel bikes, mountain bikes, fat bikes, e-bikes) - especially extension of the St. Germain Trail to Eagle River9/17/2022 7:02 PM282We have beautiful paved trails. Keep bicycles off all roads and on the trails9/17/2022 6:47 PM283Prevent intersection n of atv trails with bike trails9/17/2022 6:45 PM284Fixes of bumpy sections just east of Highway M. I'd also like to see improvements to the section that crosses the St. Germain River/dam area, like a clearly marked alternative bike lane on Hwy. 70 that avoids the dam area.9/17/2022 6:41 PM285Expansion of bike trail system.9/17/2022 6:11 PM286We need more bike trails in eastern Vilas county. The new Conover - Phelps trail is outstanding. Please use your influence to get the proposed River Trail off the ground. It could be a game changer9/17/2022 5:42 PM287Additional mountain bike trails at Fern Ridge and development of Musky Mountain9/17/2022 5:42 PM288Route from Half Mile road to town of St. Germain9/17/2022 5:00 PM289Impressed with bike trails in Boulder Junction and Manitowish Waters.9/17/2022 5:10 PM291Inform e-bikers that their excess speed makes them a danger to rider and others on the trail.9/17/2022 3:29 PM292Continue to update and add mileage to paved bike trails. Keep utv/atv away from bikectrails.9/17/2022 3:29 PM293Safety- bike lanes plus off road trails due to heavy traffic9/17/2022 10:38 AM	279		9/17/2022 7:45 PM
fat bikes, e-bikes) - especially extension of the St. Germain Trail to Eagle River282We have beautiful paved trails. Keep bicycles off all roads and on the trails9/17/2022 6:47 PM283Prevent intersection n of atv trails with bike trails9/17/2022 6:45 PM284Rives of bumpy sections just east of Highway M. I'd also like to see improvements to the section that crosses the St. Germain River/dam area, like a clearly marked alternative bike lane on Hwy. 70 that avoids the dam area.9/17/2022 6:41 PM285Expansion of bike trail system.9/17/2022 6:11 PM286We need more bike trails in eastern Vilas county. The new Conover - Phelps trail is outstanding. Please use your influence to get the proposed River Trail off the ground. It could be a game changer9/17/2022 5:42 PM287Additional mountain bike trails at Fern Ridge and development of Musky Mountain be a game changer9/17/2022 5:30 PM289Impressed with bike trails in Boulder Junction and Manitowish Waters.9/17/2022 5:20 PM290Inform e-bikers that their excess speed makes them a danger to rider and others on the trail.9/17/2022 4:52 PM291Extend Eagle River trail to St Germain 2929/17/2022 3:29 PM292Continue to update and add mileage to paved bike trails. Keep utv/atv away from bikectrails.9/17/2022 3:06 PM293Safety- bike lanes plus off road trails due to heavy traffic9/17/2022 10:38 AM	280	No hills	9/17/2022 7:21 PM
283Prevent intersection n of atv trails with bike trails9/17/2022 6:45 PM284Fixes of bumpy sections just east of Highway M. I'd also like to see improvements to the section that crosses the St. Germain River/dam area, like a clearly marked alternative bike lane on Hwy. 70 that avoids the dam area.9/17/2022 6:41 PM285Expansion of bike trail system.9/17/2022 6:11 PM286We need more bike trails in eastern Vilas county. The new Conover - Phelps trail is outstanding. Please use your influence to get the proposed River Trail off the ground. It could be a game changer9/17/2022 5:43 PM287Additional mountain bike trails at Fern Ridge and development of Musky Mountain9/17/2022 5:42 PM288Route from Half Mile road to town of St. Germain9/17/2022 5:30 PM289Impressed with bike trails in Boulder Junction and Manitowish Waters.9/17/2022 4:52 PM291Extend Eagle River trail to St Germain9/17/2022 3:29 PM292Continue to update and add mileage to paved bike trails. Keep utv/atv away from bikectrails.9/17/2022 3:06 PM293Safety- bike lanes plus off road trails due to heavy traffic9/17/2022 10:38 AM	281		9/17/2022 7:02 PM
284Fixes of bumpy sections just east of Highway M. I'd also like to see improvements to the section that crosses the St. Germain River/dam area, like a clearly marked alternative bike lane on Hwy. 70 that avoids the dam area.9/17/2022 6:41 PM285Expansion of bike trail system.9/17/2022 6:11 PM286We need more bike trails in eastern Vilas county. The new Conover - Phelps trail is outstanding. Please use your influence to get the proposed River Trail off the ground. It could be a game changer9/17/2022 5:43 PM287Additional mountain bike trails at Fern Ridge and development of Musky Mountain9/17/2022 5:42 PM288Route from Half Mile road to town of St. Germain9/17/2022 5:30 PM289Impressed with bike trails in Boulder Junction and Manitowish Waters.9/17/2022 5:10 PM291Extend Eagle River trail to St Germain9/17/2022 4:52 PM292Continue to update and add mileage to paved bike trails. Keep utv/atv away from bikectrails.9/17/2022 3:06 PM293Safety- bike lanes plus off road trails due to heavy traffic9/17/2022 10:38 AM	282	We have beautiful paved trails. Keep bicycles off all roads and on the trails	9/17/2022 6:47 PM
section that crosses the St. Germain River/dam area, like a clearly marked alternative bike lane on Hwy. 70 that avoids the dam area.285Expansion of bike trail system.9/17/2022 6:11 PM286We need more bike trails in eastern Vilas county. The new Conover - Phelps trail is outstanding. Please use your influence to get the proposed River Trail off the ground. It could be a game changer9/17/2022 5:43 PM287Additional mountain bike trails at Fern Ridge and development of Musky Mountain9/17/2022 5:42 PM288Route from Half Mile road to town of St. Germain9/17/2022 5:30 PM289Impressed with bike trails in Boulder Junction and Manitowish Waters.9/17/2022 5:10 PM291Extend Eagle River trail to St Germain9/17/2022 3:29 PM292Continue to update and add mileage to paved bike trails. Keep utv/atv away from bikectrails.9/17/2022 3:06 PM293Safety- bike lanes plus off road trails due to heavy traffic9/17/2022 10:38 AM	283	Prevent intersection n of atv trails with bike trails	9/17/2022 6:45 PM
286We need more bike trails in eastern Vilas county. The new Conover - Phelps trail is outstanding. Please use your influence to get the proposed River Trail off the ground. It could be a game changer9/17/2022 5:43 PM287Additional mountain bike trails at Fern Ridge and development of Musky Mountain9/17/2022 5:42 PM288Route from Half Mile road to town of St. Germain9/17/2022 5:30 PM289Impressed with bike trails in Boulder Junction and Manitowish Waters.9/17/2022 5:10 PM290Inform e-bikers that their excess speed makes them a danger to rider and others on the trail.9/17/2022 4:52 PM291Extend Eagle River trail to St Germain9/17/2022 3:29 PM292Continue to update and add mileage to paved bike trails. Keep utv/atv away from bikectrails.9/17/2022 3:06 PM293Safety- bike lanes plus off road trails due to heavy traffic9/17/2022 10:38 AM	284	section that crosses the St. Germain River/dam area, like a clearly marked alternative bike	9/17/2022 6:41 PM
outstanding. Please use your influence to get the proposed River Trail off the ground. It could be a game changer287Additional mountain bike trails at Fern Ridge and development of Musky Mountain9/17/2022 5:42 PM288Route from Half Mile road to town of St. Germain9/17/2022 5:30 PM289Impressed with bike trails in Boulder Junction and Manitowish Waters.9/17/2022 5:10 PM290Inform e-bikers that their excess speed makes them a danger to rider and others on the trail.9/17/2022 4:52 PM291Extend Eagle River trail to St Germain9/17/2022 3:29 PM292Continue to update and add mileage to paved bike trails. Keep utv/atv away from bikectrails.9/17/2022 3:06 PM293Safety- bike lanes plus off road trails due to heavy traffic9/17/2022 10:38 AM	285	Expansion of bike trail system.	9/17/2022 6:11 PM
288Route from Half Mile road to town of St. Germain9/17/2022 5:30 PM289Impressed with bike trails in Boulder Junction and Manitowish Waters.9/17/2022 5:10 PM290Inform e-bikers that their excess speed makes them a danger to rider and others on the trail.9/17/2022 4:52 PM291Extend Eagle River trail to St Germain9/17/2022 3:29 PM292Continue to update and add mileage to paved bike trails. Keep utv/atv away from bikectrails.9/17/2022 3:06 PM293Safety- bike lanes plus off road trails due to heavy traffic9/17/2022 10:38 AM	286	outstanding. Please use your influence to get the proposed River Trail off the ground. It could	9/17/2022 5:43 PM
289Impressed with bike trails in Boulder Junction and Manitowish Waters.9/17/2022 5:10 PM290Inform e-bikers that their excess speed makes them a danger to rider and others on the trail.9/17/2022 4:52 PM291Extend Eagle River trail to St Germain9/17/2022 3:29 PM292Continue to update and add mileage to paved bike trails. Keep utv/atv away from bikectrails.9/17/2022 3:06 PM293Safety- bike lanes plus off road trails due to heavy traffic9/17/2022 10:38 AM	287	Additional mountain bike trails at Fern Ridge and development of Musky Mountain	9/17/2022 5:42 PM
290Inform e-bikers that their excess speed makes them a danger to rider and others on the trail.9/17/2022 4:52 PM291Extend Eagle River trail to St Germain9/17/2022 3:29 PM292Continue to update and add mileage to paved bike trails. Keep utv/atv away from bikectrails.9/17/2022 3:06 PM293Safety- bike lanes plus off road trails due to heavy traffic9/17/2022 10:38 AM	288	Route from Half Mile road to town of St. Germain	9/17/2022 5:30 PM
291Extend Eagle River trail to St Germain9/17/2022 3:29 PM292Continue to update and add mileage to paved bike trails. Keep utv/atv away from bikectrails.9/17/2022 3:06 PM293Safety- bike lanes plus off road trails due to heavy traffic9/17/2022 10:38 AM	289	Impressed with bike trails in Boulder Junction and Manitowish Waters.	9/17/2022 5:10 PM
292Continue to update and add mileage to paved bike trails. Keep utv/atv away from bikectrails.9/17/2022 3:06 PM293Safety- bike lanes plus off road trails due to heavy traffic9/17/2022 10:38 AM	290	Inform e-bikers that their excess speed makes them a danger to rider and others on the trail.	9/17/2022 4:52 PM
293       Safety- bike lanes plus off road trails due to heavy traffic       9/17/2022 10:38 AM	291	Extend Eagle River trail to St Germain	9/17/2022 3:29 PM
	292	Continue to update and add mileage to paved bike trails. Keep utv/atv away from bikectrails.	9/17/2022 3:06 PM
294       Keep developing more off road bike trails       9/17/2022 8:28 AM	293	Safety- bike lanes plus off road trails due to heavy traffic	9/17/2022 10:38 AM
	294	Keep developing more off road bike trails	9/17/2022 8:28 AM

295	Connect Winchester and Presque Isle to Boulder Jct. and Manitowish bike systems that are in turn connected to the rest of the county.	9/17/2022 7:54 AM
296	support the further development of designated and safe bike trails; I live in Presque Isle and we suffer from a lack of development of good, safe trails - particularly any that connect to other trails in the county	9/16/2022 9:26 PM
297	Wider bike lanes on designated roads.	9/16/2022 8:31 PM
298	More trails	9/16/2022 7:19 PM
299	The Boulder Junction trail near M is too narrow, hilly, and curvy to meet today's standards. The trail west of the M/N Junction towards Sayner needs to be redone. The wooden bike boardwalks between downtown MW and K are so bumpy, they're dangerous, and should be redone.	9/16/2022 6:20 PM
300	More trails	9/16/2022 5:26 PM
301	More bike trails but NO ATV's or UTV's.	9/16/2022 5:20 PM
302	Finish the North Creek Loop Trail in Boulder Junction before someone dies on Hwy H.	9/16/2022 4:50 PM
303	We are fortunate to have great trails. Still would like to have one west of 51 between MW and BJ like the MW Mercer trail.	9/16/2022 4:42 PM
304	Keep the trails free of root cracks, frost cracks. Keep boards on bridges in good repair.	9/16/2022 4:29 PM
305	A paved trail system through Vilas county connecting the towns.	9/16/2022 4:15 PM
306	Enforcement of vehicle laws that also apply to bicyclist, especially stop sign violations.	9/16/2022 2:43 PM
307	Mountain bike trails, larger "bike lanes" or at least a white line with 2' of pavement on the right.	9/16/2022 2:10 PM
308	I don't bike, but am impressed with the trails near Boulder Junction. Well maintained! They fit into the landscape well. Trails should be added where bikes are forced to ride on the road. County H is a bad one, although a trail is planned.	9/16/2022 1:38 PM
309	promotion of trails	9/16/2022 1:15 PM
310	Smooth county road surfaces	9/16/2022 12:59 PM
311	the off-road bike trails are amazing and should be expanded!	9/16/2022 12:53 PM
312	More and safer bike paths.	9/16/2022 12:09 PM
313	Dedicated bike trail from Presque Isle along B to Natural Lakes at M & then connect to the existing bike trail to Boulder Junction. COMPLETE THE PROPOSED 100 MILE CIRCLE WHICH IS WHY WE PURCHASED PROPERTY IN VILAS COUNTY!	9/16/2022 11:43 AM
314	When the DOT resurfaces CTH K from Star Lake to CTH M in 2025, they should definitely keep a bike path separate to preserve the rustic road quality and safety.	9/16/2022 11:34 AM
315	Continue to expand the bike path	9/16/2022 11:06 AM
316	No atv/utvs on or near bike trails	9/16/2022 11:05 AM
317	More interconnected trails. Keep them away from or separated ATV trails ,off roads	9/16/2022 10:28 AM
318	I am comfortable riding bike trails, but I am NOT comfortable sharing the road with motor vehicles. I think it's best to stick to the trails when on a bike.	9/16/2022 10:14 AM
319	Love our bike trails for my family. Need to expand north to B and finish the North Loop trail.	9/16/2022 9:59 AM
320	Bike trails are great as well as some Town and County Hwys for bikes. There are a few routes that would be nice to connect- but please do not over improve our roads and highways by enlarging the pavement, cutting down trees, etc Future bike lanes could be developed on old railroad grades and through state land. Bike trails that parallel county highways are good- but take away from the scenic beauty of the roads. A bike route that connects Sayner to Star Lake to Boulder Junction would be great- but only if it is not placed along the side of Rustic Road 60. Keep the bike trails on town roads, railroad grades and state land.	9/16/2022 9:57 AM
321	Like to ride a lot, but bicycles and motor vehicles of any type need to be kept separate	9/16/2022 9·12 AM

321 I like to ride a lot, but bicycles and motor vehicles of any type need to be kept separate. 9/16/202

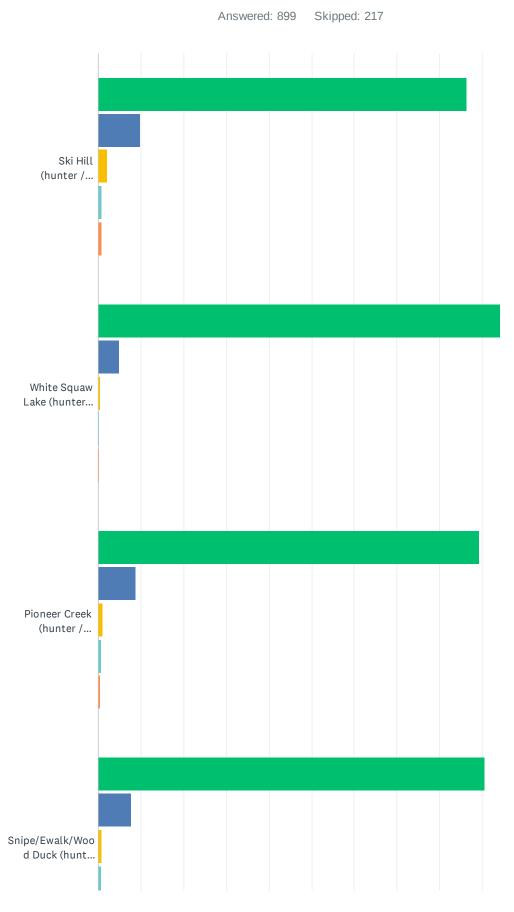
	Paved bicycle trails away from roads are an enormous draw for tourists - and me.	
322	Prefer single track and off road trails	9/16/2022 8:55 AM
323	Maintain the existing trail system, E-Bike users have no eudicot and reach speeds of 20 MPH making some hazardous situations.	9/16/2022 8:28 AM
324	Maintain the excellent Heart of Vilas trail system pavement and signage. With the popularity of Ebikes we need speed limits and signage about proper trail behavior.	9/16/2022 8:25 AM
325	Never mix bikes with motorized vehicles	9/16/2022 8:24 AM
326	single track mountain bike trails	9/16/2022 6:48 AM
327	Trail from Eagle river to St Germain	9/15/2022 12:33 PM
328	Finish up paved bike trail sections that are underway. Have better shoulders on highways and county-maintained roads for bicycling.	9/15/2022 11:16 AM
329	More trails! And bike lanes on all County roads.	9/15/2022 10:57 AM
330	Designated bike lanes in downtown and surrounding area. Improved pavement for bike lanes	9/15/2022 9:07 AM
331	More bike lanes	9/14/2022 7:16 PM
332	More continuous trails between towns- can actually use bikes for shopping etc	9/14/2022 3:31 PM
333	We need usable off road bicycle and utv trails along hwy 70 inbetween hwy 17 and club denoyer and eagle river.	9/14/2022 2:26 PM
334	Bike lanes on busy roads	9/14/2022 12:38 PM
335	None that I can see @	9/14/2022 12:00 PM
336	Off-road trail along highway 70 from Eagle river to St Germain. Most immediate need is the 2 miles from Hwy 17 by Club Denoyer to town of Eagle River. My husband is legally blind and can't drive, so he is not able to get to town independently without any sidewalk or bike trail.	9/14/2022 11:15 AM
337	More signage for bicyclist on the road way and also signage encouraging people to use the bike trails and not the roads. To dangerous with all the vehicle traffic up here now.	9/14/2022 11:10 AM
338	More trail connections	9/14/2022 10:59 AM
339	More trails with repair kiosks	9/14/2022 1:15 AM
340	More trails needed to connect all towns.	9/13/2022 9:24 PM
341	Add a trail from eagle river to st. Germain	9/13/2022 10:25 AM
342	Bicycle trail between Win-man and Presque Isle along County Hwy W	9/13/2022 9:55 AM
343	More dedicated trails would be great.	9/12/2022 8:30 PM
344	Paved paths with easy grades geared for families.	9/12/2022 7:03 PM
345	Help build bike trails especially the River Trail to connect to Heart of Vilas. Help connect communities in eastern Vilas County. Eagle River, Conover, Land O'Lakes, Phelps and St Germain. Also connect to the Three Eagle Trail which goes into Oneida Cc.	9/12/2022 3:16 PM
346	Eagle River needs to connect into the herd of Vilas trail system. We need a paved trail from St. Germain and up to Conover.	9/12/2022 1:50 PM
347	Improve and add paved trails. Trail between Conover and Phelps definitely needs additional work.	9/12/2022 10:48 AM
348	Trail devlopment and diversification. It would be great to link Eagle River to the HOV system.	9/12/2022 8:42 AM
349	Add/Widen shoulders on roads for bike safety. Expand bike paths.	9/11/2022 9:15 PM
350	All trails are great, altho it can be a little dangerous near the Tiki Hut in St. Germain having to go on the road and cross traffic without a designated crossing.	9/11/2022 8:19 PM
351	Never road ride. Only trails and paths. Love mtb systems but also family friendly paths	9/11/2022 6:51 PM

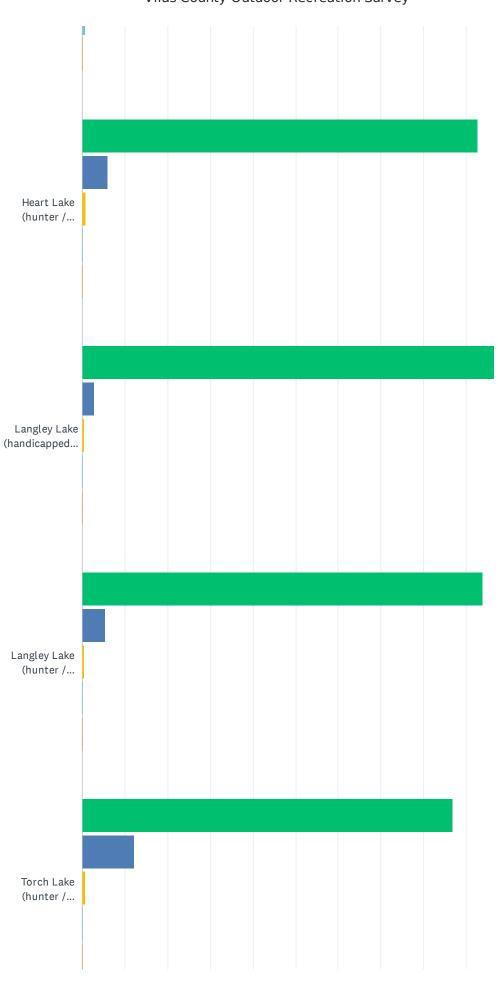
352	A bike trail on HWY 70 that is separated from the road similar to the set up Boulder Junction did with their bike trails.	9/11/2022 4:56 PM
353	More bike/walk/hike trails in general.	9/11/2022 1:42 PM
354	More connectors between established trails	9/11/2022 12:41 PM
355	Connecting the Heart of Vilas Trail with Eagle River and the Three Eagle Trail.	9/11/2022 12:06 PM
356	Change the choices in Q21! I DO NOT fell comfortable riding on any road in Vilas County, including so-called Bike Lanes. I am Enthusiastic and Confident riding on separate OFF-ROAD facilities, not ike Lanes. The COUNTY should be supporting development of more OFF-ROAD Bike/Ped trails/paths. That would be an improvement.	9/11/2022 11:24 AM
357	Would like to see more bike trails for all kinds of bikes that are not on the roads	9/11/2022 9:04 AM
358	Paved trails	9/10/2022 9:17 PM
359	better trail to Land O Lakes and much more support for trail to st germain	9/10/2022 5:31 PM
360	Connect to other trails	9/10/2022 11:06 AM
361	Fix the biking path on Hwy 70 E. Whatever happened to it?	9/10/2022 10:50 AM
362	More hard surfaces.	9/10/2022 10:46 AM
363	Trails connecting Eagle River with Conover and St. Germain	9/10/2022 8:19 AM
364	Extensive bike trails	9/10/2022 8:12 AM
365	Connect Conover , Phelps, Land O Lakes to Heart of Vilas trails	9/9/2022 8:21 AM
366	Extension of the Heart of Vilas Trail System, signage to direct people to family-friendly trails, boosting accessibility and promoting biking and walking to promote wellness and helping people stay active	9/8/2022 2:38 PM
367	More paved trails	9/8/2022 2:12 PM
368	Broader shoulders on main roads.	9/8/2022 1:48 PM
369	More single track mountain bike trails, more groomed fat bike trails	9/8/2022 12:26 PM
370	Stop encouraging people to use roads for biking. Either have them share trails or get off the road. The road is for cars not recreation	9/7/2022 9:14 PM
371	Open trails to atv use	9/7/2022 5:30 PM
372	trial to connect Eagle River with St Germain and the Heart of Vilas Trail. Trail connection from Boulder to Land O. Trail connection from Land O to Phelps. Trail connection from Phelps to ER through Washington	9/7/2022 4:28 PM
373	The River Trail is an excellent idea. It's too bad Town of Lincoln is hindering the development. Otherwise there are some beautiful trails in the County, along with lightly traveled roads that make biking enjoyable. The "bike lane" on Highway G is too narrow to feel safe, and not appropriately marked. I certainly wouldn't take a child on that specific route.	9/7/2022 8:35 AM
374	a trial from minocqua to vilas. Many trail in vilas and many trail in onieda but nothing that connects Minocqua to st germain except HWY J	9/7/2022 6:22 AM
375	More paved trails and/or bike lanes	9/6/2022 10:24 PM
376	Hwy 70 bike trail would be nice	9/6/2022 9:48 PM
377	Minor roughness on Heart of Vilas trail where tree roots are starting to grow up, nothing that bad, but it does seem to be getting a little worse each year, between M/N and Firefly. Again, nothing major, we LOVE the Vilas Trails !!!	9/6/2022 8:36 PM
378	Phelps-Conover trail; needs improvement to surface. Crushed limestone and possible widening.	9/6/2022 7:42 PM
379	More trails not on roads	9/6/2022 6:20 PM
380	Bike trails separate from roads/highways connecting Eagle River to Conover, Conover to Land	9/6/2022 4:27 PM

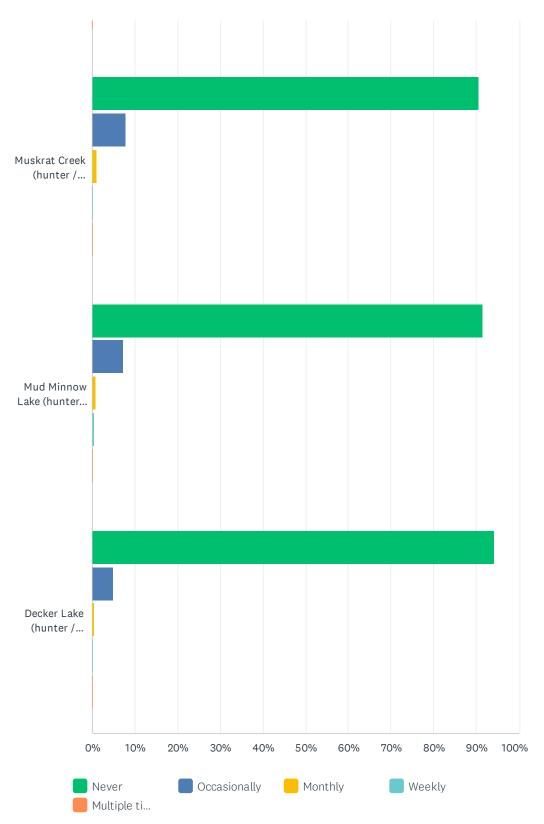
	O'Lakes, Land O'Lakes to Boulder Junction, Eagle River to Sayner and Saint Germain.	
381	More trails needed for experienced off road ridding & hard surface trails.	9/6/2022 3:38 PM
382	MORE Bike trails off the road paved or pea gravel	9/6/2022 2:56 PM
383	More paved trails	9/6/2022 2:56 PM
384	Would love the paved bike trail connect St. Germain and Eagle River.	9/6/2022 2:20 PM
385	Pave the 3 Eagles trail and connect to St Germain and that network of trails. Work with Oneida County and loop in Sugar Camp.	9/6/2022 1:45 PM
386	Cars drive way too fast on winding roads	9/6/2022 1:15 PM
387	None I can think of. However, I think bicyclists that try riding on roads over 35 aren't smart since you can't always see them in front the car in front of you. So there's been some close calls in my lifetime.	9/6/2022 12:51 PM
388	Maybe some mountain biking trails would be nice, nothing crazy. Just an enjoyable ride	9/6/2022 11:58 AM
389	Trail to St Germaine	9/6/2022 10:46 AM
390	Connect Eagle River with the trail system	9/6/2022 8:36 AM
391	More paved trails in the eastern third/half of the county!	9/6/2022 8:16 AM
392	Better bike trails - off the highway	9/6/2022 7:55 AM
393	Bicycles should have to by trail passes like the snowmobilers/ATVer's do. The tax payers should not be responsible for developing the bike trails & to maintain them. The snowmobile & ATV clubs have to maintain the owner trails without the support of our local government.	9/6/2022 7:45 AM
394	More off road single track	9/5/2022 9:19 PM
395	Some sort of bike path from hwy 17 by parsons into eagle river	9/5/2022 4:52 PM
396	would love the completion of the River Trail from St. Germain to Eagle River	9/5/2022 4:33 PM
397	More trails like Phelps-Conover.	9/5/2022 4:25 PM
398	Enforcement of laws especially stop signs and single file riding. Keep E-Bikes off of trails.	9/5/2022 1:57 PM
399	Trail gets a little dangerous by the tiki bar (St. Germain) when you have to rid the shoulder and crossover the road to get to the trail without a crossing.	9/5/2022 9:58 AM
400	Bike trail connection out of Torch Lake. Better signage on bike routes on public roads.	9/5/2022 8:22 AM
401	Trail between Eagle River and St Germain.	9/4/2022 7:43 AM
402	More connector trails	9/4/2022 1:16 AM
403	Additional miles of trail connecting areas that are not connected now.	9/3/2022 6:35 PM
404	Access to Holiday campground	9/3/2022 5:04 PM
405	Asphalt pavement of gravel trails.	9/3/2022 11:04 AM
406	Road bike maps, trails only for bikes ( not for ATVs)	9/3/2022 6:31 AM
407	More trails	9/2/2022 5:12 PM
408	NA	9/2/2022 4:52 PM
409	None that I can think of.	9/2/2022 3:49 PM
410	Safe route from St. Germain to Eagle River	9/2/2022 3:08 PM
411	More traffic bond surfaced off road trails	9/2/2022 1:38 PM
412	Paved paths	9/2/2022 1:30 PM
413	less space between trails so don't have to ride along highways; better parking if bike transport is needed; on-site bike/e-bike rental program	9/2/2022 1:30 PM

414	We need flat trailsless hills where possible.	9/2/2022 1:21 PM
415	Pave any gravel bike paths as in Conover/Phelps trail.	9/2/2022 12:25 PM
416	Separate all trails from road use.	9/2/2022 12:04 PM
417	Complete the River trail to St Germaine. Very dangerous for all of the cyclists riding the narrow shoulder along 70	9/2/2022 11:03 AM
418	eagle river to St germain trail is needed	9/2/2022 11:00 AM
419	More trails connecting between MW Chamber of Commerce and further south.	9/2/2022 9:05 AM
420	wider roads so bikes can actually share the road with drivers. The roads that are marked as bike trail do not have enough room for both vehicles and motorists, and often very dangerous	9/1/2022 3:04 PM
421	Bike Trail in Arbor Vitae	8/31/2022 3:02 PM
422	Question #18 appears to be skewed. I feel that more bike trails would be great, but don't feel comfortable sharing with motorized sports.	8/30/2022 11:17 AM

# Q54 How often do you use the following Summer Silent Sport Trails?

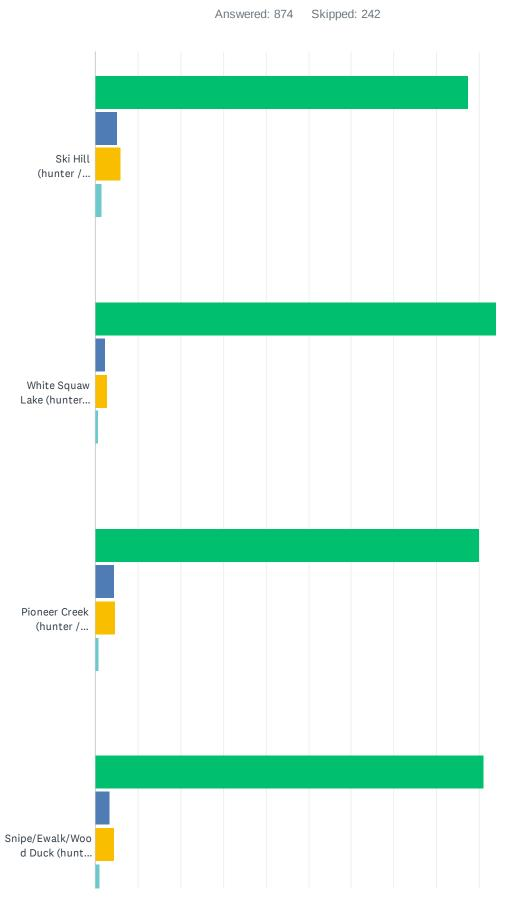


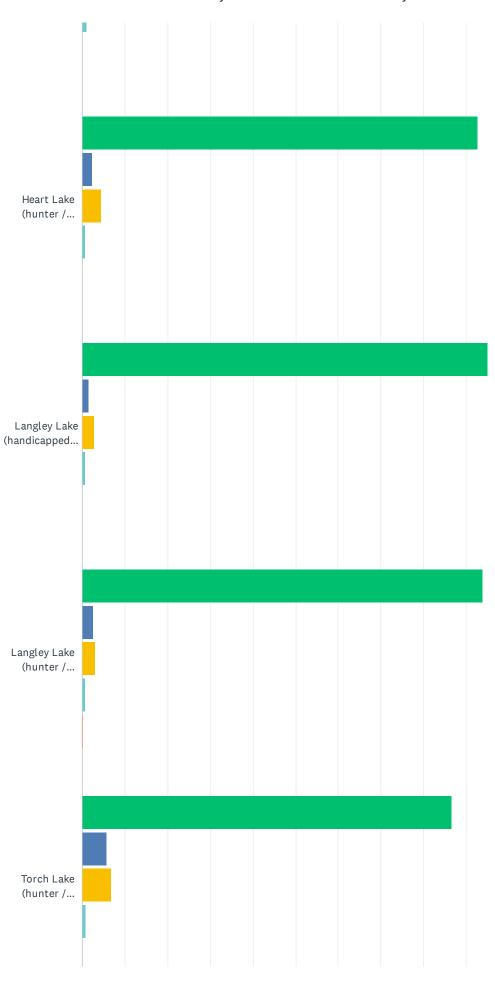


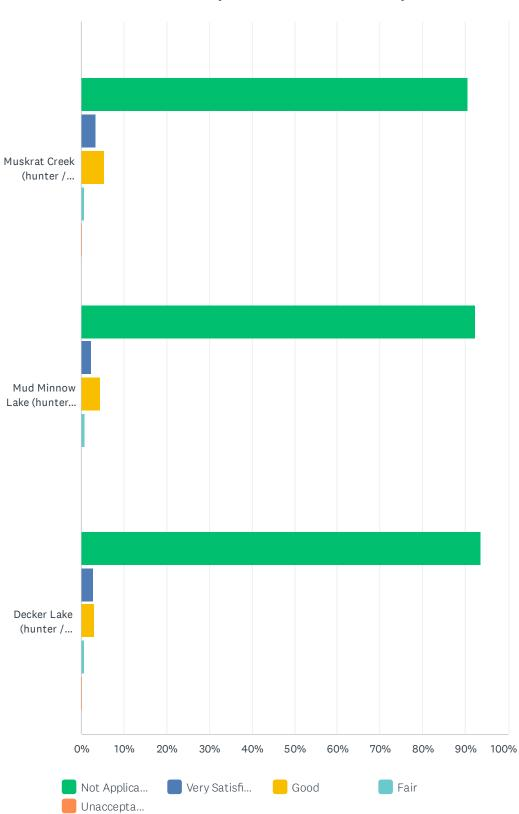


	NEVER	OCCASIONALLY	MONTHLY	WEEKLY	MULTIPLE TIMES PER WEEK	TOTAL
Ski Hill (hunter / hiking trail)	86.33% 764	9.72% 86	2.15% 19	0.90% 8	0.90% 8	885
White Squaw Lake (hunter / hiking trail)	94.14% 820	4.94% 43	0.46% 4	0.23% 2	0.23% 2	871
Pioneer Creek (hunter / hiking trail)	89.33% 779	8.72% 76	1.03% 9	0.57% 5	0.34% 3	872
Snipe/Ewalk/Wood Duck (hunter / hiking trail)	90.67% 787	7.72% 67	0.81% 7	0.58% 5	0.23%	868
Heart Lake (hunter / hiking trail)	92.85% 805	5.88% 51	0.92% 8	0.23% 2	0.12% 1	867
Langley Lake (handicapped trail)	96.52% 831	2.79% 24	0.35% 3	0.23% 2	0.12% 1	861
Langley Lake (hunter / hiking trail)	93.79% 815	5.41% 47	0.46% 4	0.23% 2	0.12% 1	869
Torch Lake (hunter / hiking trail)	86.75% 753	12.21% 106	0.58% 5	0.23% 2	0.23%	868
Muskrat Creek (hunter / hiking trail)	90.70% 790	7.81% 68	1.03% 9	0.23% 2	0.23%	871
Mud Minnow Lake (hunter / hiking trail)	91.44% 801	7.19% 63	0.91% 8	0.34% 3	0.11%	876
Decker Lake (hunter / hiking trail)	94.34% 816	4.86% 42	0.46% 4	0.23% 2	0.12%	865

# Q55 Rate your overall satisfaction with the Summer Silent Sport Trails?







	NOT APPLICABLE (I DON'T USE THIS TRAIL.)	VERY SATISFIED	GOOD	FAIR	UNACCEPTABLE	TOTAL
Ski Hill (hunter / hiking trail)	87.47% 754	5.22% 45	5.92% 51	1.39% 12	0.00% 0	862
White Squaw Lake (hunter / hiking trail)	94.06% 792	2.38% 20	2.85% 24	0.71% 6	0.00% 0	842
Pioneer Creek (hunter / hiking trail)	89.93% 759	4.38% 37	4.74% 40	0.95% 8	0.00% 0	844
Snipe/Ewalk/Wood Duck (hunter / hiking trail)	91.11% 769	3.32% 28	4.50% 38	1.07% 9	0.00% 0	844
Heart Lake (hunter / hiking trail)	92.65% 782	2.25% 19	4.50% 38	0.59% 5	0.00% 0	844
Langley Lake (handicapped trail)	94.99% 797	1.55% 13	2.86% 24	0.60% 5	0.00% 0	839
Langley Lake (hunter / hiking trail)	93.79% 785	2.51% 21	2.99% 25	0.60% 5	0.12% 1	837
Torch Lake (hunter / hiking trail)	86.53% 726	5.84% 49	6.79% 57	0.83% 7	0.00% 0	839
Muskrat Creek (hunter / hiking trail)	90.56% 758	3.35% 28	5.38% 45	0.60% 5	0.12% 1	837
Mud Minnow Lake (hunter / hiking trail)	92.24% 773	2.39% 20	4.53% 38	0.84% 7	0.00% 0	838
Decker Lake (hunter / hiking trail)	93.55% 769	2.68% 22	3.04% 25	0.61% 5	0.12% 1	822

# Q56 What improvements to Summer Silent Sport Trails would you like to see?(Identify a trail, then list improvements.)

Answered: 130 Skipped: 986

#	RESPONSES	DATE
1	Better publications concerning the locations, access points, etc. Never heard of any of these trails.	10/3/2022 10:04 AM
2	I live in Presque Isle and Winchester areas. Limited Vilas parks in this area. Overall more effort by Vilas put into this part of the county.	10/3/2022 7:08 AM
3	try building some in Presque Isle that hook up with Boulder Junction and Manitowish Waters	10/2/2022 3:44 PM
4	None	10/1/2022 11:08 PM
5	I am still learning where hiking trails are in the area so I have not yet visited the above mentioned trails. Happy to have this list now.	10/1/2022 8:32 AM
6	We weren't familiar with these trails. We would use them if we knew. A question should be "are you familiar with or aware of"	9/30/2022 10:31 AM
7	Put out a map or flier never heard of these and I live here	9/30/2022 8:07 AM
8	No concerns with the trails I use.	9/29/2022 11:39 PM
9	I must apologize I am not aware of these trails and will do some investigation to check them out	9/29/2022 7:54 PM
10	More bike trails in the Vilas county area	9/29/2022 5:16 PM
11	Create bike trails in Presque Isle	9/29/2022 1:35 PM
12	None	9/28/2022 9:29 PM
13	Have I been living under a rock? I recreate all the time, but was not aware of these places - or I'm just not paying attention to the names of trails.	9/28/2022 4:41 PM
14	More bike trails. More separation of ATV'sUTVs from silent sports	9/27/2022 12:35 PM
15	None are in the western part of Vilas County	9/27/2022 9:53 AM
16	Most of these are not sought after is my experience, why is that? We would use more if better marked, accessible and developed towards their strengths	9/26/2022 8:48 PM
17	Get more information out to the public on these trails! I had no idea they existed until now. I am a fairly avid hiker.	9/26/2022 8:54 AM
18	More clean up of deadfall's	9/25/2022 8:09 PM
19	Lumberjack Trail needs a new bridge.	9/25/2022 7:13 PM
20	I use other Summer Silent Sport Trails.	9/25/2022 5:39 PM
21	more in western part of county	9/25/2022 8:37 AM
22	More Pickleball courts	9/25/2022 7:28 AM
23	Maintain and build more trails , both paved and unpaved	9/25/2022 12:51 AM
24	Develop more trails throughout the county - the north and western part of the county are neglected as indicated by the trails referenced above	9/24/2022 8:14 PM
25	Sorry - I use mostly NFS and DNR trails.	9/24/2022 7:44 PM
26	Why are you only asking about trails in eagle River?? there is an entire county!! We have great trails!	9/24/2022 7:14 PM

27	None	9/23/2022 11:20 AM
28	Not applicable	9/23/2022 8:28 AM
29	I mostly use Catherine Wolter - needs more regular mowing! - and the Lumberjack trails.	9/22/2022 2:10 PM
30	I've never heard of these trails? Have I been living under a rock?	9/22/2022 1:59 PM
31	Wider shoulders on main roads for bikes.	9/22/2022 1:28 PM
32	We live in Manitowish Waters and bike the Heart of Vilas County Trail System 3-5 times a week so don't often use other trails.	9/22/2022 11:55 AM
33	Better monitoring of ATV/UTV so that they stay off bike/hike trails and do not cause so much damage to the environment/landscape	9/22/2022 8:54 AM
34	I live near Boulder Junction and do not see any trails within 10 -15 miles.	9/22/2022 8:32 AM
35	Keep them silent. Keep Motorized users on roads.	9/22/2022 8:11 AM
36	allow mountain bikes on these spots	9/22/2022 5:19 AM
37	None	9/21/2022 9:40 PM
38	More trails in my area would be nice.	9/21/2022 9:13 PM
39	None	9/21/2022 6:38 PM
10	???	9/20/2022 9:05 PM
11	All of these trails are very far from the corner of Vilas county where I live - hard to say.	9/20/2022 8:21 PM
12	I live in the Presque Isle area and this survey seems to not include any activities near here.	9/20/2022 8:07 PM
43	Northern Highlands was a beautiful trail then logging destroyed it they should clean up their mess, big ruts fill with water increase mosquitos fallen trees all over looks a mess	9/20/2022 11:39 AM
14	Increase awareness of where these trails are. I might use them but I have no idea where they are.	9/20/2022 10:23 AM
15	fine as is - I like the trails just south of Boulder Junction in the NHAL	9/20/2022 9:04 AM
6	More in Saint Germain	9/20/2022 8:46 AM
7	help with trails in Presque Isle	9/20/2022 8:41 AM
18	None in my area. Need more in areas other than Eagle River and Woodruff.	9/20/2022 8:06 AM
19	Maintain Grooming trails	9/20/2022 4:31 AM
50	Rest Stations near water/lakes Small shelters along trails for breaks/storms	9/19/2022 11:44 PM
51	Apparently, I'd like to learn more about the existing trails that I've never heard of!! Are there books/pamphlets documenting the trails?	9/19/2022 9:59 PM
52	More trails in the northwest part of the county!	9/19/2022 9:26 PM
53	Better trail markjng	9/19/2022 9:19 PM
54	Possibly removing some of the dead and downed trees, maybe thinning the areas or logging for better wildlife	9/19/2022 2:37 PM
55	More trails	9/19/2022 10:49 AM
6	Didn't even know most of those trails above existed.	9/19/2022 10:28 AM
57	Tell us more about them. I haven't heard of most of these trails.	9/18/2022 9:32 PM
58	We just moved here so haven't had time to explore these	9/18/2022 11:30 AM
59	None	9/18/2022 10:40 AM
60	I believe we use State trails more than County trails. I honestly don't know where these trails are.	9/18/2022 9:33 AM

61	None	9/18/2022 8:13 AM
62	I didn't know these trails existed. Improve publicity of what you already have to offer. Recommend maps to locations w information on each trail (length, difficulty level). Like what u see at national parks. Maybe instead of adding more you need to let residents know what you already have to offer.	9/18/2022 8:10 AM
63	More bike trails	9/18/2022 7:45 AM
64	Rarely use	9/18/2022 7:11 AM
65	Signage improvements	9/17/2022 9:57 PM
66	Maybe maps of where they are -never knew these existed	9/17/2022 8:55 PM
67	I didn't know these trails existed	9/17/2022 8:20 PM
68	None	9/17/2022 7:54 PM
69	More trails in western Vilas co	9/17/2022 7:49 PM
70	Not going to hike if they are hunting	9/17/2022 7:23 PM
71	Lumbering along the Madeline Lake trail has really reduced its appeal. Please make improvements. Also, please install more wooden boardwalks along low-lying sections on Shannon Lake trail.	9/17/2022 6:22 PM
72	More bike trails. Get the River Trail going	9/17/2022 5:45 PM
73	Manage all trails to remove water so that erosion is minimized. This avoids excessive trip hazards and helps people of all capabilities to use the trails.	9/17/2022 8:04 AM
74	More county trails in western Vilas County.	9/16/2022 8:33 PM
75	More trails near Land OLakes	9/16/2022 7:21 PM
76	Better signage on NHAL trails	9/16/2022 6:21 PM
77	Not to allow ATV's or UTV's anywhere near the communities that have said no to allowing them in there towns.	9/16/2022 5:21 PM
78	Signage	9/16/2022 4:46 PM
79	Dedicated Nordic trails, groomed for skate skiing and warming but with plumbing.	9/16/2022 4:19 PM
80	More that comply with the Americans with Disabilities Act	9/16/2022 2:46 PM
81	I'd love to connect the bike trails to Presque isle	9/16/2022 1:22 PM
82	Since the pandemic, we have not been using public trails VILAS COUNTY NEEDS A NEW PROMOTION PUBLICIZING THE LOCATION OF THE SILENT SPORT TRAILS & AREAS - something like " WE ARE STILL HERE & ARE EXCITED TO WELCOME YOU BACK!!"	9/16/2022 11:46 AM
83	Mainly use lumberjack & escanabs and like it just the way it is	9/16/2022 11:06 AM
84	Not familiar with these parks. You need to have better communication regarding these facilities.	9/16/2022 10:30 AM
85	Only know the trails around Boulder Junction and they are great, busy. Keep expanding!	9/16/2022 10:01 AM
86	Not allow atv/utv usage anywhere	9/16/2022 9:59 AM
87	Heart of Vilas County & associated trails are great! I also ride on snowmobile trails and other woods roads during bicycling seasons.	9/16/2022 9:14 AM
88	Always better marking and advertise I wasn't aware of some of these	9/16/2022 8:57 AM
89	Now that I know these trails exist, I will go out and use them.	9/16/2022 8:39 AM
90	Trails should be developed on the west side of the county.	9/16/2022 8:28 AM
91	Didn't know about these trails	9/15/2022 12:35 PM
92	Most are concentrated in Conover so expanding forest holdings and offerings in other areas of	9/15/2022 11:23 AM

	the county would be beneficial. The # of trail intersections at the properties visited make it confusing.	
93	I have not hiked these trails but will. We often hike Anvil, star lake, hidden lakes, porcupine's etc	9/15/2022 9:11 AM
94	I have not walked any trails this year but on the 3 times we tried last year we found the trails between Eagle River and Conover to be overgrown and almost impassible.	9/14/2022 4:15 PM
95	Leave wild. U	9/14/2022 12:03 PM
96	More options	9/13/2022 9:26 PM
97	More trails developed in the Central and NW portions of the County	9/13/2022 9:57 AM
98	Get the Town of Lincoln on board with Summer Silent Sports. They appear to want to live in their own little world.	9/12/2022 8:47 AM
99	The ones I use are good.	9/11/2022 1:44 PM
100	Publicity of where located.	9/11/2022 11:26 AM
101	Publicize them, I never knew they existed	9/10/2022 11:55 AM
102	Na	9/10/2022 11:10 AM
103	Make them a priority over motorized sports.	9/10/2022 10:52 AM
104	Not aware of anything.	9/10/2022 10:49 AM
105	The trail was not at all maintained	9/9/2022 11:22 PM
106	More equestrian trails. A horse crossing sign to alert motorist on Hwy 45 where horses cross from get to the Ski Hill Equestrian trail and back to River Rd Campground.	9/8/2022 6:40 PM
107	Spread trails around County not just Conover	9/8/2022 12:28 PM
108	access from equestrian campground without ATV trail	9/8/2022 10:05 AM
109	horse trails. 20 plus miles of single track trails wouldcause me to come use them if there was a place for horse camping. Doesnt need fancy, just hitch rails or highlines at first and places to park big rigs, like 40 plus feet. Can add electricity, pens and water to them if usage increases.	9/7/2022 7:43 PM
110	Better maps posted on the trails	9/7/2022 4:30 PM
111	The county could do a better job of cleaning up down trees and trail system there's been some pretty large weather events in trails haven't been cleaned up	9/6/2022 6:45 PM
112	No comments to offer.	9/6/2022 4:28 PM
113	Don't extensively log trail areas like was done by Madeline Lake!	9/6/2022 1:47 PM
114	After taking the survey I had no idea any of these trails existed it would be great to have some for published list And perhaps that already exist	9/6/2022 1:41 PM
115	More walking hiking trails around torch lake	9/6/2022 12:00 PM
116	Ask me again after I have knee replacement! :) Campers at Torch Lake would like more hiking trail access and better signage to find what is there.	9/6/2022 8:17 AM
117	Didn't realize there were so many trails. How do we gets maps for these. Are they ever mentioned with maps in the vilas news vacationweekly segment.	9/6/2022 7:41 AM
118	none	9/6/2022 7:18 AM
119	Promote them more	9/6/2022 6:10 AM
120	I generally use these trails for horseback riding. The trail system is good but I think could be improved if there was a better way to ride between the three equestrian trail systems without having to ride the long, straight route down the shared use ATV trail.	9/5/2022 9:45 PM
121	N/A	9/5/2022 1:58 PM
122	Better signage on roads.	9/5/2022 8:24 AM

123	have the silent sport people use the trails not the highways	9/4/2022 10:41 AM
124	I use some of these trails in the fall for deer and grouse hunting.	9/4/2022 7:47 AM
125	Maybe more outreach letting people know these lands exist for recreation. I havent heard of most of these	9/2/2022 10:32 PM
126	NA	9/2/2022 4:53 PM
127	Why are there no trails/campgrounds in the western part of the countyonly eastern?	9/2/2022 2:47 PM
128	I've never heard of any of these. Publicity of area trails could be done more to let people know of them.	9/2/2022 1:32 PM
129	Didn't know these existed. Need to be promoted more.	8/31/2022 6:18 PM
130	None of these trails are near my part of the county.	8/30/2022 11:19 AM

# Q57 Do you have any other concerns or comments?

Answered: 312 Skipped: 804

#	RESPONSES	DATE
1	Comment to Vilas County in general. Be more concerned about misuse of waterways by those who have money to burn and bribe county officials with so you look the other way. The area is rarely quiet. It's a constant party or tournament on most lakes.	10/3/2022 10:07 AM
2	Should improve Cranberry Island sight. This is a longtime favorite and offers a Uneek experience. Couple grills, and tables.	10/2/2022 10:11 PM
3	The county has done nothing that I am aware of for the Presque Isle area silent sports.	10/2/2022 3:45 PM
4	Speed limits of 45 mph on Deerskin Road. Excessive ATV traffic and noise on that road.	10/2/2022 10:32 AM
5	Continue emphasis on silent sport access.	10/2/2022 10:10 AM
6	I would like Vilas County to remain committed to the environment and Bicycling /hiking and not promote utv/ atv trails as there are plenty of these trails in Price/Oneida/Iron counties. Vilas should stay pristine for future generations to enjoy the peace and quiet of natural habitats.	10/1/2022 11:16 PM
7	Too many people	10/1/2022 6:39 PM
8	Speed limit on Deerskin Road headed northeast from Rangeline to the Nicolet Forest needs to be lowered to 35 mph. Large groups of ATVs/UTVs pass through right next to high density cottages and can be heard from out on Deerskin Lake. Traffic of any sort going by at that speed with the turns in the road and the slight changes in elevation present a danger to pedestrians and bicyclists.	10/1/2022 5:38 PM
9	I am concerned about the conflict between hiking trails and ATV/UTV use and ATV/UTV degradation of the forest. Snowmobile trails recover in the summer and don't present the usage conflicts as do ATVs -UTVs!	10/1/2022 11:01 AM
10	I wish ATV's didn't have accessibility to main roads. We live in a forest & all these "machines" endanger wildlife & the habitat.	10/1/2022 8:37 AM
11	Too much emphasis is put on the motorized sports. They contribute income to the area, but so does the beauty of silence. People come here for quiet and relaxation more.	10/1/2022 8:19 AM
12	Protection of our forests	10/1/2022 6:24 AM
13	I am concerned about the increasing use of ATV/UTV. We initially moved to Vilas County because it was closed to ATV/UTV traffic.	10/1/2022 4:17 AM
14	I am totally opposed to ATV & UTV's on our roads in Manitowish Waters. We do not have to provide every type of outdoor activity available, We have beautiful bike trails available and an increased amount of traffic due to increase in tourism. We do not need to add something else to our already congested roads.	9/30/2022 10:15 PM
15	Not my comments on logging	9/30/2022 8:17 PM
16	I wish Vilas County did not allow ATV/UTV use.	9/30/2022 7:59 PM
17	Fear ATV/UTV coming into my area and being allowed on the roads and state trails. Hate the noise and destruction they cause. I come for the silent sports and peace I don't have in the city.	9/30/2022 3:31 PM
18	Prohibit ATVs and UTVs on roads. Require those vehicles to have liability insurance. Car/ATV and UTV crashes are going to happen and need to protect motorists. Limit wake boats and jet skis. Noisy, dangerous to lakes and many drivers are irresponsible.	9/30/2022 1:40 PM
19	I have very strong concerns about ATV/UTV's being allowed on county roads and the capacity of our lakes for wake boats and the potential damage they cause.	9/30/2022 11:22 AM

20	Please help keep ATVs off our roads. TY	9/30/2022 11:00 AM
21	See last section. It would be nice to know about more recreational opportunities. How do we find out?	9/30/2022 10:32 AM
22	I oppose ATV use in the and do not like having them near bike trails.	9/29/2022 11:40 PM
23	I feel that the hike, bike, paddle popularity is growing in Vilas Cty and would love to see it continue. It can grow without destroying ghe natural environment. I do not want to hear, see, or deal with ATVs in our area. I am not a snowmobile fan, but we are not generally in the same area or on the same trails.	9/29/2022 11:14 PM
24	Wake boats are bad for all of the lakes! Please ban them. In fact, I love the lakes that allow no water skiing or jet skis after 6 or 7 pm or before 9. It's fair to all. Make it county wide	9/29/2022 6:09 PM
25	No more ATV trails	9/29/2022 5:17 PM
26	I am AGAINST wake boarding and wake-ballasted boats. On our lake they would be/are an ecological disaster. Tourism dollars should never come before preservation of lake ecology.	9/29/2022 4:54 PM
27	Please continue to realize if towns do not want motorized vehicles, they should be allowed to maintain that status.	9/29/2022 2:01 PM
28	Do not create ATV trails in Vilas County. ATV's destroy nature and have offensive noise	9/29/2022 1:37 PM
29	no	9/29/2022 1:08 PM
30	ATV's and UTV's distract from my, and all of my friend's, enjoyment of Vilas Co wherever they are found.	9/29/2022 12:33 PM
31	I hope that ATV UTV are prohibited in the coming years, They are noisy and polluting	9/29/2022 11:31 AM
32	I had no idea these facilities, parks, trails, etc. existed. How do I get a map and more information?	9/29/2022 11:17 AM
33	I am very concerned at the potential development of motorized vehicle trails in Vilas County. I think this would be a huge detriment to the already booming attraction of the bicycle trails.	9/28/2022 10:38 PM
34	I'm concerned that ATV use will find its way into Manitowish Waters where the public has already voted to not have it present.	9/28/2022 9:42 PM
35	Addressing atv utv spreading of invasive species and wake boat disturbance of shoreline and other water users.	9/28/2022 9:41 PM
36	More opportunities in Manitowish Waters/Mercer area for kids	9/28/2022 9:30 PM
37	Our 3 generations of family was drawn to Vilas Co for the peace and quiet. Keep ATV/UTV out of Vilas Co	9/28/2022 9:25 PM
38	I think there needs to be more emphasis on hiking and exercise and not riding motorized vehicles in forests and other outdoor venues. Motorized vehicles are pollutants, noisy, and not any exercise. I prefer to enjoy forests for their natural beauty and quietness.	9/28/2022 8:43 PM
39	For the past 10 years I have encouraged 10 to 20 folks from the Milw area to spend a 5 day weekend biking with me on the Vilas Cty bike trail system and area roads. They spend money on lodging, food, souvenirs, some have bought property, rafting, kayaking, rentals, &hiking, eating ice cream, etc. The economic impact is significant just with the small group. Encourage Oneida Cty to jump on the bandwagon with bicycling improvements. Build the trails and we will come. Thank you	9/28/2022 7:03 PM
40	I chose Vilas County 22 years ago for it's dark skies, abundant wildlife, silent sports, occassional motorized sports such as waterskiing, fishing and snowmobiling, and have loved to see the paddling and biking and skiing culture grow. I chose it for the winding roads and water at every viewpoint. Don't add danger and noise and wildlife degradation. Vilas should remain quiet and let that economy grow and thrive.	9/28/2022 4:45 PM
41	Number 1 thing I would like to see is more roads in Lac Du Flambeau open to ATV's. I love ice fishing and it would be nice to lake hop on my ATV, versus loading everytime on a trailer.	9/28/2022 3:43 PM
42	concerned about increased noise levels and negative impact of wakes by wake boats, water skiers, and jet skiers.	9/28/2022 12:40 PM

43	Aside from the dust created by ATV/UTV's, the erosion and destruction of the forest soils, and the quick routing of invasive species into forest areas, my concerns are also with the impact of the noise of these recreational vehicles on residents. As an example, those who have property on lakes that border Boot Lake Road and Hunter Lake Road have to deal with engine noise generated by ATV/UTV traffic, especially on weekends. These roads are the only routes that can be followed to access designated trails near Buckatabon Rd. The disruptive sound of these engines is akin to the noise found near a race track, since ATV/UTV vehicles do not require mufflers and frequently travel in groups. This noise is the antithesis of peaceful living in the Northwoods. Therefore please direct your efforts to preserving the sounds of the natural forest by re-routing motorized sports trails to areas where citizens who live in Vilas County aren't highly impacted by the noise or the traffic generated by recreational motorized vehicles. And you might also consider the additional environmental effects mentioned earlier which are also the result of motorized sport vehicles: soil destruction/erosion, introduction of invasive species, and airborne dust. "The mission of the Vilas County Forest is to manage, conserve, and protect our natural resources on a sustainable basis for present and future generations. Management must also balance local management objectives with broader state, national, and global concerns. Through integration of sound forestry, wildlife, fisheries, endangered resources, water quality, soil, and recreational practices, management will provide resource sustainable forest management standards of the Sustainable Forest Initiative®." Those words are meaningless if ATV/UTV vehicles continue on the same path as currently. I strongly urge the Committee to consider the points brought up in my comments.	9/27/2022 8:19 PM
44	Noise pollution, Destruction of forest lands, habitat, wetlands by ATV's	9/27/2022 2:36 PM
45	Keep ATV's UTV's out of communities that don't want them. There are plenty of opportunities for that in other counties.	9/27/2022 12:36 PM
46	ATV/UTC Usage in areas they are not permitted to be in and the use of wakeboats in lake they dont belong in.	9/27/2022 11:58 AM
47	Majority of Vilas County managed out door facilities are in the eastern & southern parts of the county.	9/27/2022 9:55 AM
48	not protecting our lakes from overuse (eg wake boats and large boats on lakes not well suited for their use); not protecting our water and forest resources from invasives; education of part time residents (and some full) of preserving and protecting the up north experience including shoreline protection, dark sky lighting; gentrification	9/26/2022 8:54 PM
49	Motorized equipment for outdoor recreation continues to evolve with faster, more complicated, more "exciting" features which delight those who recreate by seeking thrills and action. But there are limits to the carrying capacity of our lakes, our woods, and the imposition posed on those who do not enjoy these forms of recreation. There have to be limits or ways to manage the competing interests and we cannot continue to just expect to accommodate the bigger, better, faster, flashier machines, just because the sporting goods industry has them to offer.	9/26/2022 8:16 PM
50	Manitowish Waters resident. I use trails in this area	9/26/2022 5:20 PM
51	Do not want atv use in Manitowish Waters.	9/26/2022 5:13 PM
52	Atv/utv's disturb the peace and quite that I enjoy and allowing them in all areas of Vilas County would be a shame.	9/26/2022 4:29 PM
53	I have a HUGE safety concern regarding ATV/UTV's on the roads. The ATV's & UTV's should stay on the trails; not on the paved roads	9/26/2022 4:10 PM
54	I fear that no matter what the majority wants you will stuff ATV's on us!	9/26/2022 10:36 AM
55	Respect community wishes when there is opposition to ATV access	9/26/2022 10:02 AM
56	Thank you for all the you do for the trails	9/26/2022 9:53 AM
57	No to atv and utv	9/25/2022 10:04 PM
58	Concerned about push for ATV TRAILS in communities who have voted against having them.	9/25/2022 9:20 PM
59	My wife and I love Vilas Co. and welcome any improvements to habitat and limiting ATV's to restricted areas. The St. Germain area is getting very dangerous to walk leashed dogs on trails	9/25/2022 8:16 PM

or roads during ATV season lately. DNR should patrol more ATV trails as they do for snowmobiles.

60	I hope we allow parts of the county that do not have ATV/UTV access to remain that way. The voters have addressed this and that is what they want.	9/25/2022 7:15 PM
61	Do not allow ATV's in Vilas County.	9/25/2022 6:06 PM
62	I don't use most of the trails mentioned in the survey since I live in western Vilas County. I have kayaked the Wisconsin River several times and it is a great experience. I don't mind snowmobilers when the ground is frozen but have concerns about the erosion that ATV's cause during the warmer weather. And they are not safe on roadways.	9/25/2022 4:08 PM
63	citizens need to be reasonable - not allowing sports is not good for the community, tourism and businesses; the UTV and excessive wakes issues are being way overblown by a select few who are VERY vocal	9/25/2022 3:47 PM
64	Vilas county is becoming over developed. We need to manage wake based recreation, and keep ORVs away.	9/25/2022 3:20 PM
65	ATV traveling on roads not to be used by them & going into private properties	9/25/2022 1:41 PM
66	I do not want ATV trails added	9/25/2022 9:23 AM
67	Most trails are in the eastern part of the county. We need more in the west.	9/25/2022 8:38 AM
68	Do not want to see more ATV/UTV usage on roads or trails.	9/25/2022 8:26 AM
69	I appreciated this survey. The questions and construct of the survey oddly illustrates that the focus is on eastern Vilas county. Manitowish Waters and western Vilas county is really not part of this inquiry. No parks, trails, or access points are near my home. The recreational divide between the eastern and western Vilas county is clear. I fear, the absence of western Vilas county focus except a chance to support ATV's and UTV in my area feeds an unfortunate stereotype from Eagle River leadership. I did appreciate the chance to give input on boat landings and new recreational opportunities. Going forward, you may wish to vet surveys like this with moderate folks who want to preserve the uniqueness of the Northwoods while allowing for smart growth.	9/25/2022 8:09 AM
70	No ATVs on trails or roads	9/25/2022 7:39 AM
71	Pickleball has grown so large that there aren't enough dedicated courts to keep up with the demand.	9/25/2022 1:49 AM
72	Too much ATV and snowmobile focus	9/25/2022 12:53 AM
73	Please no ATVs! They are far too loud, a drunk the serenity of the woods.	9/25/2022 12:32 AM
74	Wakeboats are ruining our lakes for fishermen, paddlers and all others. We were almost hit by one due to them not seeing us over their high bow. (we were anchored). Twice I was almost capsized. We have to leave the lake when they come out and dominate the entire lake because despite being very capable canoers it is no fun constantly watching for the big wake to arrive and turn into it to avoid being dumped in the middle of the lake.	9/24/2022 10:57 PM
75	Vilas County would benefit from maintaining and utilizing our snowmobile trails as bicycle trails during non winter months.	9/24/2022 10:53 PM
76	Stop trying to force ATV use on the roads, they belong on TRAILS, and not in swamps - destroying habitat	9/24/2022 8:16 PM
77	Less ATV UTV. Noisy and very dusty.	9/24/2022 8:07 PM
78	stop pushing ATV use/opening roads in towns that have voted not to have them!	9/24/2022 7:48 PM
79	I am very concerned that the Rec Department is skewed to putting ATV's everywhere. We need to preserve some areas in the county for activities that don't ruin the environment.	9/24/2022 7:15 PM
		0/24/2022 0:00 414
80	Prefer silent sports keeping the beauty and quietness of Northwoods. That's why we came here.	9/24/2022 9:09 AM
80 81		9/24/2022 9:09 AM 9/24/2022 8:05 AM

83	stop ATV expansion!	9/23/2022 6:05 PM
84	We seem to be catering to those living in urban areas who come to the north woods to "have fun" riding motorized vehicles while making environmental impact on our lakes and forested areas. GREED is a terrible human characteristic.	9/23/2022 9:57 AM
85	Strongly opposed to ATV/UTV use on county roads. Besides the obvious safety concern, these vehicles are a noisy nuisance to an otherwise quiet and peaceful northwoods landscape. As a lakeside property owner, I am likewise very concerned about shoreline damage from hazardous wakes, and vigorously encourage hazardous wake regulation to protect our invaluable lakes and waterways.	9/23/2022 8:41 AM
86	We mostly use the same trails both winter and summer, but mostly the State owned and maintained trails. We use maps and the Map it Vilas County app to choose our trails.	9/22/2022 7:55 PM
87	The bike/walking trail off Hwy 45 (coming from the park on County K E is really nice. We use it all the time. Like the fact that it goes to Phelps. You have trees and the creek/ wet lands. We notice people riding bikes all the time. Not just on weekends. We walk there most days until snowmobile season starts. I can also snowshoe there during the days. Too many snowmobiles on the weekends.	9/22/2022 7:16 PM
88	Keep ATV/utvs out of Boulder Junction and Highland Forest.	9/22/2022 3:59 PM
89	Please don't open up more atv stuff. They are loud and dusty and they tear up the trails. You started this great bike destination and people flock in every summer for the miles of awesome trails.	9/22/2022 3:40 PM
90	I'd like to keep ATV's off our roads.	9/22/2022 2:11 PM
91	UTVs on state highways and speeding. They are not governed.	9/22/2022 1:34 PM
92	Please keep wake boats out of Vilas County. Encourage silent sports so that Vilas is known for them.	9/22/2022 1:06 PM
93	A number of surveys iin the Manitowish Waters area have voted down ATV access. We hope the majority results of these surveys will be honored.	9/22/2022 12:00 PM
94	I have property in Manitowish Waters. I am very concerned about jet ski, wake boat and extremely high volume of music on the MW chain. I oppose UTV/ATV in MW area. All the noise, light, etc is disturbing to me as well as the birds & animals that must contend with the racket all the time. The peace & quiet is being destroyed.	9/22/2022 10:42 AM
95	Continue to update and promote Vilas County Map It App. Great tool!!	9/22/2022 8:57 AM
96	Yes. I'm very concerned about the allowance of ATV use on local roads. They are very noisy and disruptive. I've seen firsthand how they have changed the town of Moab, UT and would not want the same to happen in this area. Keep them out.	9/22/2022 8:37 AM
97	Your County Board has a bad attitude toward public land.	9/22/2022 8:15 AM
98	Most of these trails are unfamiliar to us as we're new (5/21), seasonal residents who will retire here at some point, at least for non winter months. We love the outdoors and will look forward to exploring more in the coming years.	9/22/2022 5:18 AM
99	No	9/21/2022 6:38 PM
100	We prefer to limit the number of motorized vehicles allowed on trails or on the roads.	9/21/2022 6:36 PM
101	I am opposed to ATV/UTV trails/road use.	9/21/2022 6:31 PM
102	stop wake boats	9/21/2022 5:15 PM
103	The northwoods seems to be overdeveloped in certain areas. Too much sod, non-woods landscaping. I have a house here because of the woods and nature. I don't want a suburban look.	9/21/2022 4:09 PM
104	all the trash left by people visiting the north woods!!	9/21/2022 3:01 PM
105	I am concerned wake boats are having on the ecology of our lake. If people want to surf, they should go to the oceans or Great Lakes.	9/21/2022 2:23 PM

106	As mentioned earlier I enjoy fish, as well as peaceful lake. I'm concerned, deeply, about what the wake boats are doing to the fishing lake bottoms and shorline. As for the noise, the Northwoods are known for peace and quiet. Even though the wake boats and others are told to keep the music at a reasonable volume, most do not. In my opinion, something should be done, before the Northwoods completely change, forever!	9/21/2022 10:56 AM
107	We should look to better protect shorelines via enforcing wake rules. Protect our smaller lakes with limitations on large power boats and jet skis.	9/21/2022 10:10 AM
108	There was no mention of the Heart of Vilas County Bike trail system which one of the biggest tourist attractions in the county. Why not?	9/21/2022 7:56 AM
109	I would like to see better boating regulations posted like no wake times	9/21/2022 7:27 AM
110	I would like too see a greater DNR presence on Oxbow Lake enforcing boating laws.	9/21/2022 6:37 AM
111	Hate all terrains vehicles	9/21/2022 6:12 AM
112	Suggest adding pickle ball courts to St Germain - indoor as well as outdoor access	9/21/2022 12:17 AM
113	No ATV/UTV on county or town roads No wake or surf boats	9/20/2022 8:22 PM
114	maintain what exists then add new. expand bike trail to Presque Isle	9/20/2022 8:08 PM
115	No utv/atv on highway or in town, no wake boarding/ surf boats	9/20/2022 8:05 PM
116	I would like to see recreation opportunities for senior citizens. Access to walking and biking area in a variety of areas are badly needed.	9/20/2022 7:47 PM
117	I think promoting more silent sports would be an economic incentive to the area.	9/20/2022 5:55 PM
118	Keeping silent and motorized sports separated on trails/roads. I'm fine with motor boats (not wake boats), paddling boats and sailboats coexisting on lakes, but we don't drive 4 hours into Northern Wisconsin to be assaulted by noise and fumes. The Northwoods are a treasure. Let's try not to destroy that.	9/20/2022 5:43 PM
119	Would NOT like to see expanded atv trails	9/20/2022 5:39 PM
120	NO BALLASTED WATER SPORTS	9/20/2022 5:28 PM
121	No wake boats on Vilas Cty Lakes. Restrict water skiing hours	9/20/2022 4:16 PM
122	Should prohibit wake board boats from operating within 700 feet of shore on all lakes. Do it now before more permanent is done.	9/20/2022 4:01 PM
123	ATVs, jet skies, power boats are fine, but those can be used just about anywhere in WI or IL. Vilas County has unique natural resource attributes that cannot be found in other parts of WI and IL. I am Concerned that some want to make Vilas County like any other part of WI or IL	9/20/2022 2:56 PM
124	ATVs are incompatible with other users, especially bicycles	9/20/2022 2:20 PM
125	Thank you for asking our opinion!	9/20/2022 1:18 PM
126	Please extend the bike walking path to half mile in St Germain would be so nice to safely bike and connect to the larger trail system	9/20/2022 11:44 AM
127	We need a bike trail along Hwy B with a connecting link between Boulder Junction and Presque Isle	9/20/2022 9:28 AM
128	I am a fan of restricting wake boats and limiting ATV/UTV access to County roads.	9/20/2022 9:10 AM
129	Too many ATVs/UTVs and dirt bikes on the roads. Especially without licensing.	9/20/2022 9:08 AM
130	To preserve our natural splendor in Vilas county. To save it for our next generation. Stop building these huge storage units. And destroying all our trees!!!!!	9/20/2022 8:49 AM
131	Keep atv and utv traffic off roads	9/20/2022 8:36 AM
132	I'd like to see a bike lane or path from presque isle to boulder junction. A lot of us bike on hwy b!	9/20/2022 8:32 AM
133	The beauty of Vilas county is the nature. I really dislike all loud, polluting, disturbing motorized vehicles/boats.	9/20/2022 8:24 AM

134	People come here for the outdoor beauty. Need more protection for lake quality and noise pollution. Need to protect wilderness that remain.	9/20/2022 8:10 AM
135	Most of the parks and trails listed I have never heard of. The ones I do use like Shannon Lake, Fern ridge, Crystal Lake, Fallison, Awassa were not mentioned.	9/20/2022 7:51 AM
136	Concerned about hazardous wakes harming the shorelines. Concerned about too many UTVs and ATVs around.	9/20/2022 7:29 AM
137	Against wake boating and ATV access to trails and roadways	9/20/2022 4:34 AM
138	Deteriorating fishing and hunting due to excessive motorized sports	9/20/2022 3:03 AM
139	No atv or utv on public roads	9/20/2022 1:42 AM
140	ATV's, UTV's were forced on our township by a sneak vote then objections unheard or no opportunity to review and comment adequately on trails before they were imposed.	9/19/2022 11:47 PM
141	Please address the wake surfing issue. These will destroy our beautiful lakes if allowed to use them.	9/19/2022 10:48 PM
142	Love Vilas Cty	9/19/2022 10:29 PM
143	My family is vested in silent sport activities. We're pretty much opposed to ATV/UTV use in the county.	9/19/2022 10:02 PM
144	Keep ATVs and UTVs off the roadways	9/19/2022 9:55 PM
L45	ATV. UTV. Do not belong on county highways	9/19/2022 9:54 PM
L46	Keep utv/ATV's off highways! Put in bike trails to also keep bikes off highways.	9/19/2022 9:40 PM
47	Thank you for offering the survey.	9/19/2022 9:30 PM
148	We need more options for outdoor activities in the northwest part of the county. Better and more canoe and kayak access. More hiking and biking trails.	9/19/2022 9:29 PM
L49	Problems associated with use of motorized vehicles	9/19/2022 9:21 PM
150	I like Vilas County as it is. There are almost too many people. I understand the need for change and improvement, but Vilas County is slowly becoming "over developed ". Of course I am older and more set in my ways	9/19/2022 9:04 PM
151	I hate wake boats! It supposed to be Wisconsin's last wilderness- we need to work to keep it for future generations	9/19/2022 9:03 PM
152	Outlaw the creation of large, artificially created wakes on all but the largest lakes and no closer than 1000ft from shore. And do more enforcement of PWC violations.	9/19/2022 8:53 PM
153	Allow ATV/UTVs on County Rd•less polluting than cars & trucks, less fuel consumption	9/19/2022 8:47 PM
.54	Do not allow ATVs on county roads anywhere in Vilas County	9/19/2022 8:42 PM
155	Atv/utv county road usage approved in all cities. This is for enjoyment as well as additional revenue for businesses.	9/19/2022 8:42 PM
156	I am VERY concerned about the proliferation of loud machines, i.e. ATV/UTV's in the north woods especially on public roads. We travel here for for the quiet beauty and this type of noise and commotion severely disrupts the environment physically and emotionally.	9/19/2022 8:39 PM
157	Silent Sports are an undervalued community asset that should be further developed for the entire region. Thee are substantial social and economic values to natural resources that enhance the quality of life for visitors and residents.	9/19/2022 8:37 PM
L58	Catching game fish seems to be reduced	9/19/2022 8:26 PM
.59	Always enjoy Vilas County outdoor opportunities, keep up the good work.	9/19/2022 4:36 PM
160	NO	9/19/2022 4:03 PM
161	Biking trails are the hottest thing in the north woods and it feels like the eastern part of the county is neglected. they are planning a new road in S and the design doesn't even mention a	9/19/2022 2:38 PM

9/19/2022 12:54 PM         9/19/2022 12:36 PM         9/19/2022 12:36 PM         cal,         9/19/2022 10:18 AM         ces.         9/19/2022 10:09 AM         ese         9/19/2022 9:53 AM         9/19/2022 8:15 AM         t         9/18/2022 9:33 PM         st
9/19/2022 10:18 AM         cces.         9/19/2022 10:09 AM         ese       9/19/2022 9:53 AM         9/19/2022 8:15 AM         1       9/18/2022 9:33 PM         st       9/18/2022 7:02 PM
cal, ces. 9/19/2022 10:09 AM ese 9/19/2022 9:53 AM 9/19/2022 8:15 AM t 9/18/2022 9:33 PM 9/18/2022 7:02 PM st
ese 9/19/2022 9:53 AM 9/19/2022 8:15 AM t 9/18/2022 9:33 PM 9/18/2022 7:02 PM st
9/19/2022 8:15 AM t 9/18/2022 9:33 PM 9/18/2022 7:02 PM st
t 9/18/2022 9:33 PM 9/18/2022 7:02 PM st
9/18/2022 7:02 PM st
st
9/18/2022 6:19 PM
9/18/2022 5:12 PM
the 9/18/2022 3:52 PM
s, 9/18/2022 2:32 PM
9/18/2022 2:22 PM
9/18/2022 1:49 PM r
9/18/2022 10:42 AM
be 9/18/2022 10:36 AM ut.
9/18/2022 9:47 AM
t 9/18/2022 9:28 AM to
9/18/2022 9:17 AM
9/18/2022 8:25 AM
9/18/2022 8:22 AM
9/18/2022 8:15 AM d ls to nger re

185	Νο	9/18/2022 7:12 AM
186	I'd love to see someone working on the "Swimmer itch" parasite problem in some of the lakes.	9/18/2022 6:36 AM
187	Sidewalks for east side of Hwy 70 in st Germain would be helpful too	9/17/2022 11:08 PM
188	The vision of the northwoods is quiet clean and green. We need to focus on this vision proactively	9/17/2022 9:59 PM
189	We don't need any more motorized sports. We don't need ATV/UTV traffic every where in the county.	9/17/2022 9:17 PM
190	Many of these areas I did not know about-getting the info out to the public could be done in a better manner.	9/17/2022 8:57 PM
191	Leave the towns to determine what works for them economically.	9/17/2022 8:38 PM
192	We need to expand ATV/UTV trails into Town of Town Plum Lake and elsewhere as soon as possible.	9/17/2022 8:36 PM
193	ATV's greatly disrupt other users of the forest. It is very sad that some county board members would force ATV/UTC use on county roads on those towns whose residents or town boards by majority vote oppose opening the town to ATV/UTV use.	9/17/2022 8:23 PM
194	Connecting Eagle River to other major Vilas County bike trails seems to me to be the most significant concern for biking in Vilas County. Also, getting the Town of Lincoln on board with bike trail development through their precious township is a significant concern.	9/17/2022 7:58 PM
195	Never heard of the trails or areas you mention. Is everything just Eagle River	9/17/2022 7:25 PM
196	maintenance of hiking/biking/snowshoeing trails for year round use (Shannon Lake, Fallison Lake, etc good examples). WATER QUALITY on all county lakes is critical.	9/17/2022 7:05 PM
197	We have enough tourists here. Do not encourage anymore. The infrastructure cannot handle it, nor can locals!!!	9/17/2022 6:49 PM
198	Groom XC ski trails and keep hikers off when groomed	9/17/2022 5:43 PM
199	Would like to see availability of the parks listed in survey. Didn't know they existed.	9/17/2022 5:14 PM
200	Water rules enforcement officer is needed for Little St. Germain lake.	9/17/2022 5:05 PM
201	Keep atv's off trails	9/17/2022 5:04 PM
202	Need more boating size restrictions on lakes. Also No wakeboard s /and no wake times on lakes .	9/17/2022 2:44 PM
203	Please let the individual towns make decisions about atv and Ute usage.	9/17/2022 8:29 AM
204	Enjoy the outdoors in all its splendor including silent sports but always enjoy fireworks and the noisy pursuits too! The Snowmobile Derby comes to mind. What a great and unique event!	9/17/2022 8:08 AM
205	no	9/16/2022 9:28 PM
206	Most questions do not have locations in the western area of the county.	9/16/2022 8:35 PM
207	Against ATVs	9/16/2022 5:28 PM
208	I fear that if we allow ATV"s or UTV's in the communities that have said "no" to allowing them, I fear that the bicycle activity that we currently have will disappear if we allow them. I have spoken to several people biking who were from out of state, I asked them if they would come to bike in BJ if we allowed ATV/UTV's and they immediately said "NO".	9/16/2022 5:25 PM
209	ATV/UTVs detract from outdoor recreation and the economic vitality in Vilas County	9/16/2022 4:53 PM
210	Thanks for asking.	9/16/2022 4:48 PM
211	Vilas county attempted to override our town's decision to ban ATV's on town roads by changing county ordinance to allow any individual to request opening county roads to ATV traffic and bypass the wishes of the local town citizens. Get rid of that ordinance change. What happened to democracy?	9/16/2022 4:35 PM
212	Recreational outdoor sports(Nonmotorized) activities needs attention throughout Vilas county. I	9/16/2022 4:32 PM

travel throughout northern Wisconsin/Michigan to participate in winter skiing,biking,snowshoeing events. Vilas county has none!

213	I am sick and tired of simple minded assholes that can't take NO for an answer! The residents of my community have overwhelmingly voted against ATVs on our roads and in our forrests. Why are there still debates on this? Why are our paid officials still trying to BULLRUSH this issue into law. If ATVs are allowed in my surrounding forest land, THERE WILL BE HELL TO PAY!!!	9/16/2022 3:03 PM
214	Your staff need more training to recognize issues.	9/16/2022 2:47 PM
215	I'm really concerned that ATV trails will be forced on townships where the majority of the taxpayers would rather not have them.	9/16/2022 1:41 PM
216	More bikes less ATVS	9/16/2022 1:22 PM
217	When assigning users to recreational trails, use 2011-2015 SCORP report to insure the recreational activities are compatible.	9/16/2022 1:22 PM
218	Please do not cater only to motorized sports. I understand the participants bring in tourism \$ but they can be so damaging, disruptive and noisy.	9/16/2022 1:02 PM
219	It is very important to me to separate different kinds of users: hikers, cross country skiers, canoe & kayakers need to have designated spaces a significant distance away from hunters, ATV riders, and motorboaters.	9/16/2022 1:00 PM
20	ATV/UTV use is creating dangerous practices in the north woods.	9/16/2022 12:22 PM
21	I am VERY concerned about the encroachment of ATV's in the towns that do not want them. Please keep them out of Boulder Junction, Manitowish Waters, Winchester and Presque Isle.	9/16/2022 12:11 PM
222	ATV/UTVs are a scourge on the beautiful Northwoods we have 7+ acres that should protects us from the noise & irritation but it is a constant buzzing. It is like living along 94 in Chicagoland which is what we wanted to avoid. ALSO 35 years & NEVER had a problem with tresspassers we had 2 incidents this summer, including a theft! Apparently these folks think they can go & do whatever & not be held accountable. Yes, the incidents were reported to the Sheriff's Office.	9/16/2022 11:49 AM
23	I am concerned that the Boulder Junction area is still in dispute over ATV use, when there have been multiple surveys over the years showing the majority of residents don't want them. That area should be preserved without ATVs/	9/16/2022 11:37 AM
24	No ATVs or Utvs on or near Boulder Junction	9/16/2022 11:07 AM
25	Keep ATVs out of communites that do not want them. Wisconsin has 10,000 miles of ATV trails. It's nice to have a few areas where people can still enjoy quieter more natural activities without the noise and safety issues associated with ATV use. Nature, clean water and fresh air are our most valuable assets for residents and visitors alike.	9/16/2022 10:40 AM
26	My age and physical condition prohibit all but passive recreation, both mine and my husband's. When out of state family visit, they primarily fish and use biking trails for running.	9/16/2022 10:23 AM
27	I am against allowing ATVs/UTVs on trails in Vilas County. Often, when I see these vehicles on trailers, they are covered with mud. That indicates riders make a point of riding through mud, which roughs up trails and potentially off-trail land. Such tearing up of land is destructive to wildlife, forests, open areas and any creeks, rivers, ponds or bogs these vehicles are traveling through. I believe ATVs/UTVs harm the environment and the serenity for which Vilas County is famous and much beloved.	9/16/2022 10:22 AM
228	I am concerned about the safety of atv/utv use on local roads. Also the dirt and noise are offensive.	9/16/2022 10:14 AM
29	I'm concerned about out environment and our silent sport tourism if you allow ATV/UTVs in. Silent sports keep our town alive.	9/16/2022 10:03 AM
30	Most people come here to get away from the noise and hectic pace of their lives at home. Certainly others come to participate in motorized sports. If you bring motorized sports into all areas, you offend the majority.	9/16/2022 9:19 AM
	aleas, you onend the majority.	

Too much emphasis is placed on motorized recreation. Bad for air quality, bad for noise, bad
for existing forests. Don't try to tell me 1 or 2 atvs parked in front of Lief's is bringing money
into the area. What they spend isn't enough for the restaurant to even turn on the lights or
fryers. Like all the trees being cut down and storage units being built; keep carving trails into
the forests and the natural beauty of the area will disappear.

9/16/2022 8:45 AM

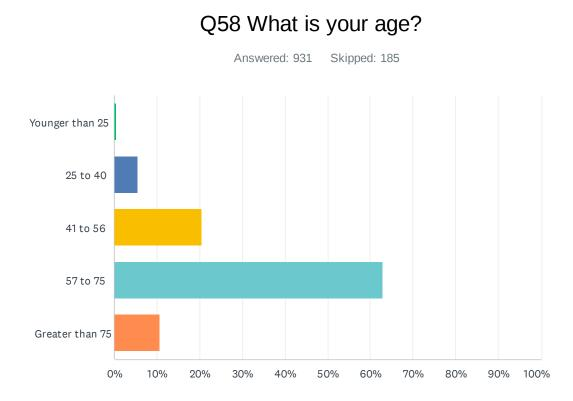
	the forests and the natural beauty of the area will disappear.	
233	We do not want ATV-UTV trails here.	9/16/2022 8:32 AM
234	I live in western Vilas county so I use state forest trails and Winman trails	9/16/2022 8:27 AM
235	I want to see more city parks and have dogs welcome.	9/15/2022 12:36 PM
236	UTV/ATV use of public roadways is not safe or suitable. Wake boats are destructive to shoreland and dangerous to other users, and regulations/ordinances should be considered and passed immediately.	9/15/2022 11:25 AM
237	I am concerned about ATVs on roads in the county. I have encountered them riding without regard for road rules.	9/15/2022 10:59 AM
238	ATV should be limited to trails and not the roads. Increase boat patrol on the chain. Reckless drivers have increased. Promote silent sports on the lakes with potential meet ups of kyakers, canoers, and paddleboarders. Consider imposing no motor boat hours on the chain during summer months ie after 8:00 as many of the smaller lakes have.	9/15/2022 9:20 AM
239	Love the Vilas County Trails app. Wish more of the county trails would show up in the AllTrails app as that app does a better job of tracking your movements	9/14/2022 4:16 PM
240	Thank you for this survey	9/14/2022 3:34 PM
241	The no wake buoys need to be updated along eagle river to protect the properties along the bends of the river. There are random spots that do not have no wake buoys for no apparent reason where they should have them or people have physically moved them to be in front of their properties. Also only some have flashing lights or the lights are out.	9/14/2022 2:29 PM
242	Need off-road bike and ATV access along hwy 70 between St Germain and Eagle River - particularly from Hwy 17 to Eagle River	9/14/2022 11:17 AM
243	Signage is very important for recreational sport and also for pedal bikers.	9/14/2022 11:12 AM
244	I believe Townships should determine whether to allow or not allow ATVs	9/13/2022 9:18 PM
245	I avoid using the big lake chains during the tourist season (memorial - labor day) because they're so inundated with motor/wake boats.	9/13/2022 10:06 AM
246	I would like to see the ATV routes limited to the areas of the county that can best support an off-road trail system and where there is the greatest interest in that type of recreation. I would also like to see the Bicycle trail system developed to connect Presque Isle to Winchester and the Heart of Vilas trail network.	9/13/2022 10:03 AM
247	no	9/12/2022 8:32 PM
248	Please reduce the focus on motorized sports. The county seems to be so focused on that that they aren't investing in non-motorized things like bike trails. We need to diversify to attract and keep a variety of residents and visitors. Heavy motorized use makes the area unattractive to many people. Although not an outdoor recreation, the Eagle River area, with it's older demographics, needs a swimming pool so that older folks have a another option for exercise in the winter.	9/12/2022 7:00 PM
249	No	9/12/2022 8:47 AM
250	Boat launch on Lower Nine Mile Lake is almost unusable.	9/11/2022 1:46 PM
251	The county should play a stronger role in bringing together various biking related groups in the county to develop and implement and implement an actual "living" bike faciliteis plan, rather than something on paper to say they have a "plan" and then ignore it and not put any resources toward it.	9/11/2022 11:32 AM
252	Designated Birdwatching areas are few and far between. The north woods needs more of these!	9/10/2022 9:41 PM
253	Update to 2022 styles	9/10/2022 11:12 AM

254	For years, silent sports have sustained the economy of the north woods. It's time to make them a priority once again. Enough trash, noise and superiority from motorized sportsters.	9/10/2022 10:54 AM
255	None	9/10/2022 10:50 AM
256	ATV racing and abuse is spoiling Vilas County as a naturally beautiful gem.	9/10/2022 8:52 AM
257	unregulated ATV and UTV use on our private road and also the disregard for ATV and UTV driving regulations in our area. They are a nuisance and dangerous.	9/10/2022 8:34 AM
258	would like to see some money spent on seeding the game trails on Villas County property. Everything seems to be spent on snowmobiles and ATV's. The game openings have not been maintained in along time	9/8/2022 8:20 PM
259	Being an equestrian and using the trails often I'm always very impressed with the courtesy and care taken by ATV drivers when we meet on the trail. I've never had an issue, ever!	9/8/2022 6:43 PM
260	Silent sports is kind of a funny term - is hunting a silent sport? golf? tennis? I guess so on all counts, right? Maybe the distinction is between motorized and nonmotorized sports.	9/8/2022 2:40 PM
261	None	9/8/2022 1:50 PM
262	Diversify county held land past just Conover	9/8/2022 12:29 PM
263	Some of the quest don't pertain to my use now but soul in the future.	9/8/2022 11:53 AM
264	Expanded horse trails that are not shared with ATV would be safer and more enjoyable	9/8/2022 10:07 AM
265	Don't mix horse trails with hunting or bicycles.	9/8/2022 9:35 AM
266	I would camp more at River road if trails were more sequided from other activities it is close to where I live but I feel uncomfortable riding some of the trail other than that the camp is fantastic.	9/8/2022 7:36 AM
267	Would love to see more trails in cavil as county for horseback riding and driving!	9/7/2022 7:50 PM
268	I travel all over this state and many others, traveling more than 30,000 miles per year hauling horses to ride. Give us a place to go, and we will come. But, please non motorized do not mix with motors.	9/7/2022 7:46 PM
269	Would like to see ATV/UTV use off the roads and policing be done for those race 2 and 3 abreast on townbroads.	9/7/2022 5:54 PM
270	I'd like to see more attention paid to controlling invasive plant species on all the trails. I'd like to see better posting for ATV routes in the County. IT should be roads are closed unless posted open in all areas where ATVs are allowed. That consistency would help to keep ATV's off roads/trails/ forest roads they aren't permitted to be on but claim not to realize that. I'd like to see some speed restriction on bike trails for e-bikes - at least when they are near other bikers and walkers. I'd like to see a county wide paddling map to encourage paddlers to use the whole county for multi day paddling trips with options for camping or staying in hotels. A start would be for Vilas County to upgrade it's cance camping sites on the Wisconsin River.	9/7/2022 4:36 PM
271	Sorry to beat a dead horse, but be really, really careful about further development and relentlessly pushing additional tourism. The Chain of Lakes has basically been ruined at this point, with far too many condos, docks, boat slips/lifts, and traffic. Why do you guys insist on continuing to bring more and more people Up North, when you're inevitably going to find, eventually, that the things you love about living in Vilas County are slowly being ruined, in large part because of your push for growth, development, and tourism? Makes zero sense.	9/7/2022 1:05 PM
272	Damage done to lakes due to wake boats/poor watercraft operators is increasing rapidly and more attention to this matter is urgently needed.	9/7/2022 1:04 PM
273	Horse trails need to be devolpedbeautiful camp area but need more trails accessible from trailhead	9/7/2022 10:55 AM
274	I would like to see additional single-track trails that allow equestrian use. Would love to see the development of a campground that allows equine.	9/7/2022 10:21 AM
275	Park and rec classes for yoga, paddle boarding would be nice	9/6/2022 9:49 PM
276	Dogs are part of the family and part of outdoor recreation. Very disappointed in the park	9/6/2022 5:13 PM

department for their lack of inclusion. Dogs are welcome in stores and restaurants but not at your parks in the great outdoors, doesn't make sense.

	your parks in the great outdoors, doesn't make sense.	
277	No	9/6/2022 4:29 PM
278	Maybe some of the campgrounds that aren't used much could add horse sites	9/6/2022 4:15 PM
279	Would really like to see improvements in the Equestrian Park. There are so many nice parks in Wisconsin tha we go to that have all the amenities. I would be really nice to have it close to home. The trails are beautiful, but we need more places to go. It would be nice to hook the towns up like they are doing with all the bike trails.	9/6/2022 2:10 PM
280	Thank you for organizing this I love this part of the state!	9/6/2022 1:42 PM
281	I don't like the traffic camera in town and what appears to be the presence of more police in the area. I don't know if there's been an influx of police fleeing major cities that defunded the police there but I don't like the extra presence there. It's a low crime area, I don't like seeing them, it feels like the city, I was so irritated when I saw that traffic camera and seeing multiple squad cars every time I drive through town we were talking about selling here and getting further out of town since things are obviously getting worse here. I want to feel like I'm in a small town, not a suburb of Chicago.	9/6/2022 12:58 PM
282	Can't say enough about torch lake campground. Gorgeous grounds, lovely bathrooms showers. We come annually from Arizona to enjoy the start of fall. We'll be there in a few weeks! Can't wait!	9/6/2022 12:01 PM
283	With the amount of people using the trails and boat launches etc. Vilas county should start charging for use.	9/6/2022 11:10 AM
284	Area Atv and snowmobile clubs bring a lot money to vilas county but very few get any type of funding to maintain or improve the overall experience and safety.	9/6/2022 7:57 AM
285	I would utilize ATV/UTV trails and routes if they were made available in Winchester, Manitowish Waters, Boulder Junction and Plum Lake. Quit discriminating against motorized sports in these areasthis is not a wilderness areaeveryone should be able to recreate lawfully.	9/5/2022 2:01 PM
286	Yes, I'll stay off the trails when the Internet becomes available in Phelps.	9/5/2022 1:02 PM
287	Yes, I'm a user of snowmobile and ATV trails. I'm not a user of silent sports, but support them. Use of the trails can be shared by all, don't like one group dictating how another operates.	9/5/2022 11:16 AM
288	Nope everything is taking good care of	9/5/2022 10:00 AM
289	You all are doing a marvelous job. We have gone to Vilas every summer and many fall dates for 36 years and brought our kids, now grandkids. The bike trails are outstanding, camping is great. New campground at Torch Lake including COVID preventive bathrooms/showersbrilliant. I am 68need electricity for health reasonscamped at Crystal, Muskie, Trout, Firefly for 30 years. Can't now because of need for electric. Haved camped at Torch since it openedmissed one year.Love to biketrails and roads. Just need some connectivity to avoid major highways.	9/5/2022 8:30 AM
290	Overall pretty satisfied with county forest recreational opportunities. Would like to see continued improvements at Oldenburg Sports Park.	9/4/2022 7:49 AM
291	Not called squaw lake anymore	9/4/2022 1:18 AM
292	Vilas County should acquire additional acreage for its County Forests, whenever contiguous acres become available from private sellers and where such acquisitions make sense from a management perspective. Such acres are of more value to the County (forest products, recreation opportunities, etc.) in public ownership than if left on the tax rolls and in private ownership.	9/3/2022 6:41 PM
293	We used the Heart of Vilas County bike trail in 2021 and really enjoyed it.	9/3/2022 5:39 PM
294	Torch Lake campground is wonderful. Nice large sites, well maintained, great hook-ups and privacy between sites.	9/3/2022 4:55 PM
295	none	9/3/2022 2:36 PM
296	Vilas county offers very good recreational opportunities compared to other counties.	9/3/2022 11:07 AM

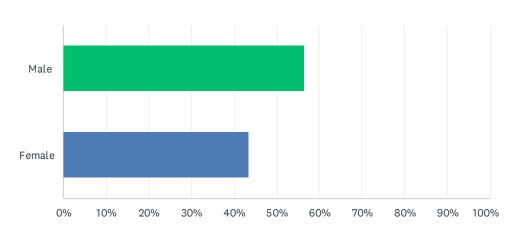
297	I love Vilas County, would like more silent spirt opportunities for RV campers	9/3/2022 6:32 AM
298	The dog restrictions are unreasonable	9/2/2022 8:00 PM
299	Would love to see more publicly owned ohm trails!!! My son and I are always looking for ohm trails to visit. We spend a lot of time in the areas with trails and love to explore the supporting communities.	9/2/2022 5:14 PM
300	We are very impressed with Torch Lake very nice Campground	9/2/2022 4:54 PM
301	It would be interesting to visit more of the list parks if not pulled in different directions. The hunting access is nice	9/2/2022 4:05 PM
302	Vilas county has done a wonderful job with torch lake campground.	9/2/2022 3:39 PM
303	The recreational system is not promoted enough as a whole. Unless you search it out, info about county parks, trails, etc., is not easily noticed or understood to even be a resource.	9/2/2022 1:37 PM
304	Love your County!!	9/2/2022 12:48 PM
305	We only visit Torch Lake for RV camping with our tiny house and we LOVE everything you folks are doing!	9/2/2022 12:26 PM
306	No	9/2/2022 11:53 AM
307	Torch Lake campground is very well planned. Love it!	9/2/2022 11:52 AM
308	the off road asphalt from Mercer to St Germain is a great asset	9/1/2022 11:11 PM
309	More non roadway atv trails. Winter ATV trails.	8/31/2022 6:20 PM
310	We would love to see bike trails in the town of Arbor Vitae. Especially one that connected to Boulder Jct's trails at the intersection of County M $\&$ N.	8/31/2022 3:04 PM
311	ATV & UTV are not regulated correctly or enough	8/29/2022 7:18 PM
312	update all facilities to include sports complex	8/29/2022 3:44 PM



ANSWER CHOICES	RESPONSES	
Younger than 25	0.43%	4
25 to 40	5.48%	51
41 to 56	20.41%	190
57 to 75	62.94%	586
Greater than 75	10.74%	100
TOTAL		931

## Q59 What is your gender?

Answered: 919 Skipped: 197



ANSWER CHOICES	RESPONSES	
Male	56.47%	519
Female	43.53%	400
TOTAL		919

## Q60 What zip code is your permanent residence?

Answered: 939 Skipped: 177

#	RESPONSES	DATE
1	53711	10/3/2022 10:21 AM
2	54521	10/3/2022 10:07 AM
3	53711	10/3/2022 10:05 AM
4	54545	10/3/2022 7:08 AM
5	53059	10/2/2022 10:47 PM
6	54521	10/2/2022 10:11 PM
7	54557	10/2/2022 3:45 PM
8	60010	10/2/2022 12:06 PM
9	52246	10/2/2022 10:32 AM
10	17403	10/2/2022 10:10 AM
11	54115	10/2/2022 10:03 AM
12	54414	10/2/2022 9:46 AM
13	53121	10/1/2022 11:16 PM
14	54521	10/1/2022 6:39 PM
15	60515	10/1/2022 5:40 PM
16	54521	10/1/2022 5:38 PM
17	54521	10/1/2022 3:47 PM
18	53086	10/1/2022 3:14 PM
19	53718	10/1/2022 2:14 PM
20	54521	10/1/2022 1:32 PM
21	54521	10/1/2022 12:07 PM
22	54171	10/1/2022 11:55 AM
23	54521	10/1/2022 11:40 AM
24	54521	10/1/2022 11:01 AM
25	53590	10/1/2022 10:46 AM
26	53533	10/1/2022 10:30 AM
27	61073	10/1/2022 10:24 AM
28	55410	10/1/2022 10:16 AM
29	53095	10/1/2022 9:57 AM
30	53572	10/1/2022 9:56 AM
31	53072	10/1/2022 9:54 AM
32	54557	10/1/2022 9:10 AM
33	54521	10/1/2022 8:59 AM

34	60510	10/1/2022 8:58 AM
35	54621	10/1/2022 8:54 AM
36	60102	10/1/2022 8:37 AM
37	54521	10/1/2022 8:32 AM
38	54403	10/1/2022 8:23 AM
39	54521	10/1/2022 8:19 AM
40	54521	10/1/2022 8:13 AM
41	54545	10/1/2022 6:24 AM
42	54646	10/1/2022 5:45 AM
43	54545	10/1/2022 4:17 AM
44	54545	9/30/2022 10:15 PM
45	61114	9/30/2022 8:17 PM
46	54521	9/30/2022 7:59 PM
47	54162	9/30/2022 5:45 PM
48	53005	9/30/2022 3:31 PM
49	53717	9/30/2022 3:15 PM
50	53562	9/30/2022 2:40 PM
51	53562	9/30/2022 1:40 PM
52	54403	9/30/2022 12:51 PM
53	54545	9/30/2022 11:22 AM
54	63122	9/30/2022 11:12 AM
55	53402	9/30/2022 11:10 AM
56	53717	9/30/2022 11:00 AM
57	77845	9/30/2022 10:54 AM
58	60119	9/30/2022 10:44 AM
59	84036	9/30/2022 10:44 AM
60	53586	9/30/2022 10:42 AM
61	54467	9/30/2022 10:32 AM
62	53189	9/30/2022 10:29 AM
63	54545	9/30/2022 10:20 AM
64	54545	9/30/2022 9:50 AM
65	54545	9/30/2022 8:38 AM
66	54568	9/30/2022 8:08 AM
67	54904	9/30/2022 8:05 AM
68	54538	9/30/2022 6:07 AM
69	54548	9/30/2022 5:46 AM
70	54557	9/30/2022 12:43 AM
71	54568	9/29/2022 11:40 PM

72	53189	9/29/2022 11:14 PM
73	54548	9/29/2022 7:55 PM
74	53562	9/29/2022 6:09 PM
75	54557	9/29/2022 5:17 PM
76	53402	9/29/2022 4:54 PM
77	54545	9/29/2022 3:20 PM
78	54568	9/29/2022 3:13 PM
79	54512	9/29/2022 2:01 PM
80	54557	9/29/2022 1:37 PM
81	53066	9/29/2022 1:32 PM
82	54554	9/29/2022 1:08 PM
83	54554	9/29/2022 12:44 PM
84	54568	9/29/2022 12:33 PM
85	54568	9/29/2022 11:46 AM
86	54557	9/29/2022 11:31 AM
87	60045	9/29/2022 11:17 AM
88	54545	9/29/2022 6:52 AM
89	60640	9/29/2022 5:44 AM
90	53538	9/28/2022 10:38 PM
91	60047	9/28/2022 9:42 PM
92	54512	9/28/2022 9:41 PM
93	54545	9/28/2022 9:30 PM
94	54701	9/28/2022 9:25 PM
95	54568	9/28/2022 8:43 PM
96	53154-6705	9/28/2022 7:03 PM
97	83712	9/28/2022 4:45 PM
98	53583	9/28/2022 3:43 PM
99	60148	9/28/2022 2:59 PM
100	49684	9/28/2022 12:40 PM
101	54519	9/27/2022 8:19 PM
102	54557	9/27/2022 6:31 PM
103	54519	9/27/2022 6:06 PM
104	54512	9/27/2022 5:46 PM
105	53045	9/27/2022 5:20 PM
106	54467	9/27/2022 3:48 PM
107	54545	9/27/2022 2:36 PM
108	54558	9/27/2022 2:35 PM
109	34285	9/27/2022 12:36 PM

110	54557	9/27/2022 11:58 AM
111	53222	9/27/2022 11:04 AM
112	54548	9/27/2022 10:35 AM
113	54545	9/27/2022 9:55 AM
114	53518	9/27/2022 9:53 AM
115	54545	9/27/2022 6:41 AM
116	53058	9/26/2022 8:54 PM
117	53058	9/26/2022 8:48 PM
118	54947	9/26/2022 8:32 PM
119	54557	9/26/2022 8:16 PM
120	54403	9/26/2022 7:49 PM
121	54403	9/26/2022 7:42 PM
122	34135	9/26/2022 6:47 PM
123	54558	9/26/2022 5:32 PM
124	54545	9/26/2022 5:20 PM
125	54545	9/26/2022 5:13 PM
126	54545	9/26/2022 4:29 PM
127	54545	9/26/2022 4:10 PM
128	53051	9/26/2022 3:51 PM
129	54545	9/26/2022 1:23 PM
130	54557	9/26/2022 11:32 AM
131	60096	9/26/2022 11:08 AM
132	54557	9/26/2022 10:36 AM
133	45243	9/26/2022 10:07 AM
134	54545	9/26/2022 10:02 AM
135	54557	9/26/2022 10:00 AM
136	60050	9/26/2022 9:53 AM
137	53095	9/26/2022 8:54 AM
138	54521	9/26/2022 6:11 AM
139	53040	9/26/2022 4:54 AM
140	60048	9/25/2022 10:27 PM
141	54545	9/25/2022 10:04 PM
142	54545	9/25/2022 9:20 PM
143	54512	9/25/2022 8:50 PM
144	54558	9/25/2022 8:16 PM
145	54545	9/25/2022 7:54 PM
146	54962	9/25/2022 7:42 PM
147	54545	9/25/2022 7:15 PM

148	54545	9/25/2022 6:06 PM
149	60137	9/25/2022 5:39 PM
150	54548	9/25/2022 5:17 PM
151	54548	9/25/2022 5:15 PM
152	54545	9/25/2022 4:08 PM
153	54512	9/25/2022 4:06 PM
154	53083	9/25/2022 3:47 PM
155	81507	9/25/2022 3:20 PM
156	60111	9/25/2022 1:41 PM
157	54558	9/25/2022 1:33 PM
158	54545	9/25/2022 9:25 AM
159	60030	9/25/2022 9:23 AM
160	54545	9/25/2022 8:38 AM
161	54545	9/25/2022 8:26 AM
162	54545	9/25/2022 8:21 AM
163	54545	9/25/2022 8:09 AM
164	54545	9/25/2022 7:40 AM
165	33921	9/25/2022 7:39 AM
166	77429	9/25/2022 7:39 AM
167	54645	9/25/2022 7:29 AM
168	53097	9/25/2022 7:17 AM
169	54545	9/25/2022 1:49 AM
170	55805	9/25/2022 12:53 AM
171	98118	9/25/2022 12:32 AM
172	54546	9/24/2022 11:20 PM
173	78638	9/24/2022 10:57 PM
174	54557	9/24/2022 10:53 PM
175	53704	9/24/2022 10:06 PM
176	54545	9/24/2022 9:36 PM
177	54545	9/24/2022 9:01 PM
178	54545	9/24/2022 8:45 PM
179	53213	9/24/2022 8:43 PM
180	33921	9/24/2022 8:38 PM
181	54557	9/24/2022 8:31 PM
182	53716	9/24/2022 8:27 PM
183	54557	9/24/2022 8:16 PM
184	54545	9/24/2022 8:15 PM
185	78156	9/24/2022 8:07 PM

186	54545	9/24/2022 7:48 PM
187	54547	9/24/2022 7:45 PM
188	54557	9/24/2022 7:36 PM
189	54545	9/24/2022 7:15 PM
190	54558	9/24/2022 1:53 PM
191	60527	9/24/2022 12:14 PM
192	54521	9/24/2022 11:53 AM
193	61107	9/24/2022 10:32 AM
194	60540	9/24/2022 9:09 AM
195	54534	9/24/2022 8:41 AM
196	53182	9/24/2022 8:05 AM
197	53094	9/23/2022 10:28 PM
198	54557	9/23/2022 10:11 PM
199	54501	9/23/2022 6:05 PM
200	60527-6178	9/23/2022 11:21 AM
201	54521	9/23/2022 11:02 AM
202	54558	9/23/2022 9:57 AM
203	54558	9/23/2022 9:07 AM
204	60540	9/23/2022 8:41 AM
205	53717	9/23/2022 8:19 AM
206	54521	9/23/2022 7:47 AM
207	60561	9/23/2022 6:50 AM
208	54521	9/23/2022 6:41 AM
209	53027	9/22/2022 10:20 PM
210	54557	9/22/2022 7:55 PM
211	54519	9/22/2022 7:16 PM
212	54512	9/22/2022 4:00 PM
213	81224	9/22/2022 3:59 PM
214	81224	9/22/2022 3:40 PM
215	55437	9/22/2022 3:00 PM
216	52003	9/22/2022 2:11 PM
217	53562	9/22/2022 1:59 PM
218	54501	9/22/2022 1:34 PM
219	60137'	9/22/2022 1:29 PM
220	94923	9/22/2022 1:06 PM
221	60411	9/22/2022 12:28 PM
222	55432	9/22/2022 12:00 PM
223	54558	9/22/2022 11:08 AM

224	60544	9/22/2022 10:42 AM
225	54171	9/22/2022 10:23 AM
226	54545	9/22/2022 9:54 AM
227	54519	9/22/2022 8:57 AM
228	54521	9/22/2022 8:49 AM
229	54558	9/22/2022 8:47 AM
230	54512	9/22/2022 8:37 AM
231	66666	9/22/2022 8:15 AM
232	54557	9/22/2022 7:23 AM
233	54558	9/22/2022 5:19 AM
234	80501	9/22/2022 5:18 AM
235	53013	9/21/2022 9:48 PM
236	22308	9/21/2022 9:41 PM
237	54512	9/21/2022 9:15 PM
238	54521	9/21/2022 7:44 PM
239	54403	9/21/2022 7:25 PM
240	54521	9/21/2022 6:40 PM
241	54560	9/21/2022 6:38 PM
242	63334	9/21/2022 6:36 PM
243	54481	9/21/2022 6:31 PM
244	54557	9/21/2022 6:12 PM
245	60169	9/21/2022 6:05 PM
246	32162	9/21/2022 5:23 PM
247	85718	9/21/2022 5:15 PM
248	53083	9/21/2022 5:00 PM
249	54557	9/21/2022 4:55 PM
250	60015	9/21/2022 4:42 PM
251	81507	9/21/2022 4:09 PM
252	53718	9/21/2022 4:04 PM
253	53527	9/21/2022 3:48 PM
254	53538	9/21/2022 3:45 PM
255	54539	9/21/2022 3:10 PM
256	54560	9/21/2022 3:01 PM
257	54521	9/21/2022 2:40 PM
258	54545	9/21/2022 2:23 PM
259	60068	9/21/2022 1:37 PM
260	60044p	9/21/2022 11:30 AM
261	60093	9/21/2022 10:56 AM

262	37179	9/21/2022 10:10 AM
263	54545	9/21/2022 10:01 AM
264	53402	9/21/2022 9:34 AM
265	23456	9/21/2022 9:28 AM
266	60073	9/21/2022 8:53 AM
267	54557	9/21/2022 8:53 AM
268	53548	9/21/2022 8:44 AM
269	54904	9/21/2022 8:10 AM
270	54512	9/21/2022 7:56 AM
271	53532	9/21/2022 7:27 AM
272	54406	9/21/2022 6:55 AM
273	54904	9/21/2022 6:37 AM
274	54557	9/21/2022 6:17 AM
275	60093	9/21/2022 6:12 AM
276	53151	9/21/2022 12:17 AM
277	54557	9/20/2022 11:52 PM
278	60083	9/20/2022 9:51 PM
279	54558	9/20/2022 9:05 PM
280	54540	9/20/2022 8:37 PM
281	54545	9/20/2022 8:22 PM
282	34102	9/20/2022 8:20 PM
283	54557	9/20/2022 8:08 PM
284	54545	9/20/2022 8:05 PM
285	63105	9/20/2022 7:48 PM
286	54557	9/20/2022 7:47 PM
287	53705	9/20/2022 7:30 PM
288	60491	9/20/2022 7:02 PM
289	53572	9/20/2022 6:08 PM
290	54937	9/20/2022 6:02 PM
291	54562	9/20/2022 5:55 PM
292	54557	9/20/2022 5:55 PM
293	53711	9/20/2022 5:43 PM
294	53705	9/20/2022 5:39 PM
295	54501	9/20/2022 5:34 PM
296	93105	9/20/2022 5:28 PM
297	53021	9/20/2022 5:07 PM
298	60048	9/20/2022 4:22 PM
299	54558	9/20/2022 4:16 PM

300	53029	9/20/2022 4:01 PM
301	53818	9/20/2022 3:43 PM
302	54901	9/20/2022 3:22 PM
303	80304	9/20/2022 3:19 PM
304	54558	9/20/2022 3:16 PM
305	54942	9/20/2022 3:08 PM
306	53593	9/20/2022 2:56 PM
307	54130	9/20/2022 2:32 PM
308	54557	9/20/2022 2:20 PM
309	54452	9/20/2022 2:03 PM
310	54701	9/20/2022 1:49 PM
311	53705	9/20/2022 1:26 PM
312	53217	9/20/2022 1:18 PM
313	54558	9/20/2022 12:51 PM
314	53020	9/20/2022 12:26 PM
315	54558	9/20/2022 12:06 PM
316	60081	9/20/2022 11:54 AM
317	54558	9/20/2022 11:44 AM
318	54560	9/20/2022 11:34 AM
319	60004	9/20/2022 11:27 AM
320	60026	9/20/2022 10:33 AM
321	54557	9/20/2022 10:33 AM
322	72756	9/20/2022 10:23 AM
323	54557	9/20/2022 10:19 AM
324	60010	9/20/2022 10:17 AM
325	53716	9/20/2022 10:13 AM
326	46845	9/20/2022 10:13 AM
327	54557	9/20/2022 10:05 AM
328	54558	9/20/2022 10:03 AM
329	54557	9/20/2022 9:47 AM
330	54540	9/20/2022 9:44 AM
331	54531	9/20/2022 9:43 AM
332	60010	9/20/2022 9:36 AM
333	54554	9/20/2022 9:36 AM
334	53125	9/20/2022 9:28 AM
335	54557	9/20/2022 9:19 AM
336	53716	9/20/2022 9:10 AM
337	54557	9/20/2022 9:08 AM

338	54557	9/20/2022 9:04 AM
339	60050	9/20/2022 8:56 AM
340	54558	9/20/2022 8:49 AM
341	54568	9/20/2022 8:44 AM
342	54557	9/20/2022 8:41 AM
343	56444	9/20/2022 8:40 AM
344	53005	9/20/2022 8:36 AM
345	54512	9/20/2022 8:35 AM
346	53211	9/20/2022 8:32 AM
347	59714	9/20/2022 8:24 AM
348	54545	9/20/2022 8:21 AM
349	48130	9/20/2022 8:18 AM
350	54601	9/20/2022 8:15 AM
351	54560	9/20/2022 8:13 AM 9/20/2022 8:14 AM
352	54557	9/20/2022 8:14 AM 9/20/2022 8:10 AM
353	60540	9/20/2022 8:10 AM 9/20/2022 8:05 AM
354	54557	9/20/2022 8:05 AM
		9/20/2022 7:53 AM
355	54558	
356	54558	9/20/2022 7:51 AM
357	53189	9/20/2022 7:49 AM
358	53083	9/20/2022 7:35 AM
359	53715	9/20/2022 7:34 AM
360	54545	9/20/2022 7:29 AM
361	53578	9/20/2022 7:18 AM
362	54545	9/20/2022 6:56 AM
363	54557	9/20/2022 6:43 AM
364	53714	9/20/2022 6:28 AM
365	60045	9/20/2022 4:34 AM
366	54545	9/20/2022 3:52 AM
367	54601	9/20/2022 3:17 AM
368	53211	9/20/2022 3:03 AM
369	54545	9/20/2022 1:42 AM
370	54557	9/19/2022 11:47 PM
371	60185	9/19/2022 11:01 PM
372	54560	9/19/2022 10:48 PM
373	54557	9/19/2022 10:29 PM
374	54545	9/19/2022 10:29 PM
375	53092	9/19/2022 10:22 PM

376	54956	9/19/2022 10:11 PM
377	54557	9/19/2022 10:10 PM
378	54512	9/19/2022 10:02 PM
379	54545	9/19/2022 9:55 PM
380	54557	9/19/2022 9:54 PM
381	33914.	9/19/2022 9:53 PM
382	54557	9/19/2022 9:52 PM
383	60045	9/19/2022 9:51 PM
384	54512	9/19/2022 9:40 PM
385	54501	9/19/2022 9:36 PM
386	53072	9/19/2022 9:30 PM
387	54557	9/19/2022 9:29 PM
388	54130	9/19/2022 9:21 PM
389	53578	9/19/2022 9:04 PM
390	60093	9/19/2022 9:03 PM
391	53070	9/19/2022 9:01 PM
392	53597	9/19/2022 9:00 PM
393	53072	9/19/2022 8:58 PM
394	53095	9/19/2022 8:53 PM
395	54557/ 60611	9/19/2022 8:47 PM
396	54547	9/19/2022 8:47 PM
397	85016	9/19/2022 8:43 PM
398	53523	9/19/2022 8:43 PM
399	54557	9/19/2022 8:42 PM
400	54545	9/19/2022 8:42 PM
401	54557	9/19/2022 8:42 PM
402	55437	9/19/2022 8:42 PM
403	53092	9/19/2022 8:41 PM
404	60045	9/19/2022 8:41 PM
405	53557	9/19/2022 8:39 PM
406	54557	9/19/2022 8:37 PM
407	54501	9/19/2022 8:37 PM
408	53105	9/19/2022 8:26 PM
409	54982	9/19/2022 7:28 PM
410	54115	9/19/2022 6:52 PM
411	54521	9/19/2022 5:05 PM
411 412	54521 53186	9/19/2022 5:05 PM 9/19/2022 4:36 PM

414	60047	9/19/2022 4:03 PM
415	54130	9/19/2022 3:42 PM
416	54521	9/19/2022 2:52 PM
417	54923	9/19/2022 2:38 PM
418	60564	9/19/2022 2:29 PM
419	53038	9/19/2022 1:56 PM
420	83001	9/19/2022 1:46 PM
421	54521	9/19/2022 1:32 PM
422	54311	9/19/2022 1:09 PM
423	49855	9/19/2022 12:55 PM
424	54304	9/19/2022 12:54 PM
425	54521	9/19/2022 12:40 PM
426	54403	9/19/2022 12:36 PM
427	53701	9/19/2022 11:42 AM
428	54558	9/19/2022 11:35 AM
429	53185	9/19/2022 11:16 AM
430	33701	9/19/2022 11:10 AM
431	54521	9/19/2022 11:05 AM
432	54554	9/19/2022 10:49 AM
433	53012	9/19/2022 10:29 AM
434	49855	9/19/2022 10:18 AM
435	53726	9/19/2022 10:09 AM
436	54521	9/19/2022 9:53 AM
437	54130	9/19/2022 9:31 AM
438	22101	9/19/2022 9:27 AM
439	94027	9/19/2022 9:26 AM
440	54558	9/19/2022 9:04 AM
441	54558	9/19/2022 8:49 AM
442	54558	9/19/2022 8:47 AM
443	54558	9/19/2022 8:29 AM
444	54521	9/19/2022 8:26 AM
445	49935	9/19/2022 8:20 AM
446	53181	9/19/2022 8:15 AM
447	54558	9/19/2022 7:36 AM
448	54554	9/19/2022 7:08 AM
449	78254	9/19/2022 2:34 AM
450	30307	9/18/2022 10:58 PM
451	54521	9/18/2022 10:40 PM

452	54521	9/18/2022 9:59 PM
453	54558	9/18/2022 9:33 PM
454	53095	9/18/2022 8:54 PM
455	61073	9/18/2022 7:44 PM
456	61740	9/18/2022 7:24 PM
457	54484	9/18/2022 7:23 PM
458	54913	9/18/2022 7:20 PM
459	54220	9/18/2022 7:18 PM
460	60659	9/18/2022 7:02 PM
461	54521	9/18/2022 6:51 PM
462	54521	9/18/2022 6:19 PM
463	54913	9/18/2022 6:09 PM
464	54952	9/18/2022 5:12 PM
465	53597	9/18/2022 4:49 PM
466	54560	9/18/2022 4:36 PM
467	54558	9/18/2022 4:00 PM
468	54558	9/18/2022 3:52 PM
469	33967	9/18/2022 3:48 PM
470	54558	9/18/2022 3:34 PM
471	54403	9/18/2022 2:32 PM
472	54558	9/18/2022 2:22 PM
473	60532	9/18/2022 1:59 PM
474	11111	9/18/2022 1:49 PM
475	53074	9/18/2022 1:47 PM
476	54558	9/18/2022 1:40 PM
477	54467	9/18/2022 1:32 PM
478	54521	9/18/2022 12:52 PM
479	54935	9/18/2022 12:37 PM
480	53132	9/18/2022 11:55 AM
481	54558	9/18/2022 11:31 AM
482	54558	9/18/2022 11:18 AM
483	54521	9/18/2022 11:16 AM
484	53012	9/18/2022 10:42 AM
485	54558	9/18/2022 10:38 AM
486	54560	9/18/2022 10:36 AM
487	54558	9/18/2022 10:08 AM
488	54512	9/18/2022 9:47 AM
489	53711	9/18/2022 9:34 AM

490	53095	9/18/2022 9:28 AM
491	53711	9/18/2022 9:17 AM
492	54558	9/18/2022 9:12 AM
493	54568	9/18/2022 8:57 AM
494	54126	9/18/2022 8:56 AM
495	53066	9/18/2022 8:38 AM
496	54558	9/18/2022 8:36 AM
497	53217	9/18/2022 8:25 AM
498	54558	9/18/2022 8:22 AM
499	54558	9/18/2022 8:17 AM
500	54558	9/18/2022 8:15 AM
501	54455	9/18/2022 8:13 AM
502	82055	9/18/2022 7:52 AM
503	54558	9/18/2022 7:45 AM
504	53051	9/18/2022 7:37 AM
505	53711	9/18/2022 7:12 AM
506	60457	9/18/2022 7:11 AM
507	53189	9/18/2022 7:01 AM
508	60558	9/18/2022 6:36 AM
509	54558	9/18/2022 6:06 AM
510	60047	9/18/2022 6:02 AM
511	54467	9/18/2022 5:11 AM
512	54558	9/17/2022 11:08 PM
513	60126	9/17/2022 11:01 PM
514	54558	9/17/2022 10:48 PM
515	54313	9/17/2022 10:46 PM
516	54558	9/17/2022 10:39 PM
517	53185	9/17/2022 10:30 PM
518	54558	9/17/2022 10:21 PM
519	53182	9/17/2022 10:14 PM
520	54558	9/17/2022 10:00 PM
521	54521	9/17/2022 9:59 PM
522	54558	9/17/2022 9:22 PM
523	60035	9/17/2022 9:17 PM
524	53005	9/17/2022 9:02 PM
525	54558	9/17/2022 8:57 PM
526	54558	9/17/2022 8:51 PM
527	53228	9/17/2022 8:50 PM

528	54512	9/17/2022 8:38 PM
529	54245	9/17/2022 8:36 PM
530	54521	9/17/2022 8:35 PM
531	61729	9/17/2022 8:24 PM
532	outside WI, but we spend almost half the year in Preque Isle.	9/17/2022 8:23 PM
533	66213	9/17/2022 8:21 PM
534	53066	9/17/2022 8:12 PM
535	54521	9/17/2022 7:58 PM
536	54512	9/17/2022 7:50 PM
537	53089	9/17/2022 7:46 PM
538	54558	9/17/2022 7:32 PM
539	54558	9/17/2022 7:26 PM
540	54558	9/17/2022 7:25 PM
540	54558	9/17/2022 7:25 PM 9/17/2022 7:05 PM
542	54558	9/17/2022 6:49 PM
543	54558	9/17/2022 6:48 PM
544	53209	9/17/2022 6:42 PM
545	54558	9/17/2022 6:36 PM
546	53024	9/17/2022 6:23 PM
547	54558	9/17/2022 6:10 PM
548	54558	9/17/2022 5:45 PM
549	54521	9/17/2022 5:45 PM
550	53072	9/17/2022 5:43 PM
551	60014	9/17/2022 5:43 PM
552	54558	9/17/2022 5:42 PM
553	60084	9/17/2022 5:32 PM
554	53018	9/17/2022 5:26 PM
555	54558	9/17/2022 5:24 PM
556	61008	9/17/2022 5:21 PM
557	45056	9/17/2022 5:14 PM
558	54558	9/17/2022 5:05 PM
559	54558	9/17/2022 5:04 PM
560	54558	9/17/2022 5:04 PM
561	54558	9/17/2022 4:55 PM
562	54558	9/17/2022 4:54 PM
563	54558	9/17/2022 4:51 PM
564	54558	9/17/2022 4:50 PM
565	54521	9/17/2022 3:31 PM

566	54512	9/17/2022 3:08 PM
567	54568	9/17/2022 2:44 PM
568	53092	9/17/2022 12:11 PM
569	54521	9/17/2022 10:43 AM
570	54512	9/17/2022 8:29 AM
571	54557	9/17/2022 8:08 AM
572	54512	9/17/2022 7:26 AM
573	54557	9/16/2022 9:28 PM
574	53563	9/16/2022 9:28 PM
575	54547	9/16/2022 8:35 PM
576	54540	9/16/2022 7:22 PM
577	54540	9/16/2022 6:40 PM
578	54554	9/16/2022 6:31 PM
579	92130	9/16/2022 6:30 PM
580	48103	9/16/2022 6:22 PM
581	54512	9/16/2022 5:28 PM
582	54512	9/16/2022 5:25 PM
583	54512	9/16/2022 4:53 PM
584	54545	9/16/2022 4:48 PM
585	54545	9/16/2022 4:35 PM
586	54512	9/16/2022 4:33 PM
587	54558	9/16/2022 4:32 PM
588	60201	9/16/2022 3:57 PM
589	54554	9/16/2022 3:49 PM
590	54512	9/16/2022 3:03 PM
591	54521	9/16/2022 2:47 PM
592	54554	9/16/2022 2:11 PM
593	54512	9/16/2022 1:41 PM
594	53217	9/16/2022 1:22 PM
595	54554	9/16/2022 1:22 PM
596	54554	9/16/2022 1:16 PM
597	54554	9/16/2022 1:02 PM
598	97225	9/16/2022 1:00 PM
599	53037	9/16/2022 12:40 PM
600	53562	9/16/2022 12:35 PM
601	53503	9/16/2022 12:33 PM
602	53072	9/16/2022 12:31 PM
603	54554	9/16/2022 12:27 PM

604	54455	9/16/2022 12:22 PM
605	54545	9/16/2022 12:11 PM
606	60062	9/16/2022 11:49 AM
607	27705	9/16/2022 11:37 AM
608	54558	9/16/2022 11:32 AM
609	60614	9/16/2022 11:08 AM
610	54513	9/16/2022 11:07 AM
611	54561	9/16/2022 10:48 AM
612	54545	9/16/2022 10:40 AM
613	60477	9/16/2022 10:23 AM
614	54512	9/16/2022 10:22 AM
615	60053	9/16/2022 10:14 AM
616	36535	9/16/2022 10:03 AM
617	54512	9/16/2022 9:59 AM
618	54561	9/16/2022 9:58 AM
619	55442	9/16/2022 9:35 AM
620	54512	9/16/2022 9:19 AM
621	53158-3738	9/16/2022 8:58 AM
622	54521	9/16/2022 8:45 AM
623	54512	9/16/2022 8:32 AM
624	54512	9/16/2022 8:29 AM
625	54512	9/16/2022 8:27 AM
626	54401	9/16/2022 6:49 AM
627	60487	9/15/2022 9:35 PM
628	54558	9/15/2022 9:30 PM
629	61611	9/15/2022 8:03 PM
630	54521	9/15/2022 12:36 PM
631	54512	9/15/2022 11:25 AM
632	53704	9/15/2022 10:59 AM
633	53214, however we have been spending more than half of our time in the Northwoods	9/15/2022 9:20 AM
634	54521	9/14/2022 9:47 PM
635	54521	9/14/2022 9:34 PM
636	54929	9/14/2022 7:51 PM
637	61705	9/14/2022 7:17 PM
638	54521	9/14/2022 4:16 PM
639	53589	9/14/2022 3:52 PM
640	54521	9/14/2022 3:34 PM
641	60613	9/14/2022 2:29 PM

642	54521	9/14/2022 12:40 PM
643	54521	9/14/2022 11:47 AM
644	53073	9/14/2022 11:21 AM
645	54521	9/14/2022 11:17 AM
646	54521	9/14/2022 11:12 AM
647	53597	9/14/2022 11:00 AM
648	54557	9/14/2022 1:18 AM
649	60096	9/13/2022 10:14 PM
650	54554	9/13/2022 9:26 PM
651	54557	9/13/2022 9:18 PM
652	54558	9/13/2022 2:47 PM
653	53066	9/13/2022 2:13 PM
654	65802	9/13/2022 10:27 AM
655	54512	9/13/2022 10:06 AM
656	54557	9/13/2022 10:03 AM
657	54452	9/12/2022 8:32 PM
658	55369	9/12/2022 7:04 PM
659	54521	9/12/2022 7:00 PM
660	54562	9/12/2022 6:55 PM
661	53156	9/12/2022 4:06 PM
662	54521	9/12/2022 3:18 PM
663	33920	9/12/2022 10:49 AM
664	54521	9/12/2022 9:31 AM
665	54521	9/12/2022 8:47 AM
666	61084	9/12/2022 7:33 AM
667	54521	9/12/2022 5:58 AM
668	54521	9/11/2022 10:47 PM
669	54901	9/11/2022 9:17 PM
670	60005	9/11/2022 8:20 PM
671	54521	9/11/2022 8:11 PM
672	54501	9/11/2022 7:17 PM
673	53035	9/11/2022 6:53 PM
674	54494	9/11/2022 6:51 PM
675	54642	9/11/2022 6:44 PM
676	54130	9/11/2022 6:16 PM
677	60614	9/11/2022 4:57 PM
678	60084	9/11/2022 1:46 PM
679	545221	9/11/2022 12:42 PM

680	54911	9/11/2022 12:07 PM
681	54521	9/11/2022 11:32 AM
682	53046	9/11/2022 9:06 AM
683	54944	9/10/2022 9:41 PM
684	54521	9/10/2022 9:19 PM
685	53719	9/10/2022 8:14 PM
686	54521	9/10/2022 6:55 PM
687	54113	9/10/2022 6:33 PM
688	54521	9/10/2022 6:29 PM
689	54915	9/10/2022 5:55 PM
690	54521	9/10/2022 5:35 PM
691	53072	9/10/2022 3:54 PM
692	53718	9/10/2022 3:14 PM
693	54521	9/10/2022 1:25 PM
694	54554	9/10/2022 12:53 PM
695	53072	9/10/2022 12:46 PM
696	53029	9/10/2022 12:22 PM
697	54521	9/10/2022 11:55 AM
698	54521	9/10/2022 11:42 AM
699	54521	9/10/2022 11:38 AM
700	37931	9/10/2022 11:12 AM
701	54521	9/10/2022 10:59 AM
702	54521	9/10/2022 10:54 AM
703	54521	9/10/2022 10:50 AM
704	53072	9/10/2022 10:35 AM
705	54522	9/10/2022 10:29 AM
706	54521	9/10/2022 9:51 AM
707	54521	9/10/2022 9:23 AM
708	56082	9/10/2022 8:52 AM
709	54521	9/10/2022 8:34 AM
710	54521	9/10/2022 8:34 AM
711	61231	9/10/2022 8:20 AM
712	53105 moving to Eagle River fall 2023	9/10/2022 8:14 AM
713	53012	9/10/2022 8:14 AM
714	54519	9/9/2022 11:22 PM
715	54474	9/9/2022 9:53 PM
716	54966	9/9/2022 1:26 PM
717	54159	9/9/2022 8:35 AM

718	54521	9/9/2022 8:30 AM
719	49969	9/9/2022 8:22 AM
720	54519	9/9/2022 7:35 AM
721	54424	9/8/2022 11:05 PM
722	54521	9/8/2022 8:20 PM
723	54501	9/8/2022 6:43 PM
724	54521	9/8/2022 2:40 PM
725	54519	9/8/2022 2:14 PM
726	54521	9/8/2022 1:50 PM
727	54560	9/8/2022 12:29 PM
728	54771	9/8/2022 11:53 AM
729	54521	9/8/2022 11:18 AM
730	53027	9/8/2022 10:50 AM
731	54554	9/8/2022 10:45 AM
732	54904	9/8/2022 10:07 AM
733	54656	9/8/2022 9:38 AM
734	54411	9/8/2022 9:35 AM
735	54452	9/8/2022 7:36 AM
736	54501	9/7/2022 8:07 PM
737	54568	9/7/2022 7:50 PM
738	54615	9/7/2022 7:46 PM
739	54521	9/7/2022 5:54 PM
740	54521	9/7/2022 5:43 PM
741	54554	9/7/2022 5:32 PM
742	54554	9/7/2022 4:36 PM
743	60515	9/7/2022 2:22 PM
744	53705	9/7/2022 2:01 PM
745	60045	9/7/2022 1:05 PM
746	60439	9/7/2022 1:04 PM
747	53144	9/7/2022 12:27 PM
748	54540	9/7/2022 12:22 PM
749	53144	9/7/2022 12:21 PM
750	54452	9/7/2022 11:10 AM
751	54409	9/7/2022 10:55 AM
752	54568	9/7/2022 10:52 AM
753	54981	9/7/2022 10:37 AM
754	54521	9/7/2022 10:31 AM
755	54558	9/7/2022 10:28 AM

756	53538	9/7/2022 10:21 AM
757	54521	9/7/2022 8:37 AM
758	54542	9/7/2022 8:34 AM
759	53089	9/7/2022 8:29 AM
760	54736	9/7/2022 8:04 AM
761	54442	9/7/2022 6:23 AM
762	54554	9/7/2022 5:45 AM
763	53597	9/6/2022 10:26 PM
764	53092	9/6/2022 9:49 PM
765	53059	9/6/2022 9:29 PM
766	54554	9/6/2022 9:21 PM
767	54521	9/6/2022 8:56 PM
768	61065	9/6/2022 8:38 PM
769	54915	9/6/2022 8:35 PM
770	53078	9/6/2022 8:07 PM
771	53129	9/6/2022 7:43 PM
772	32720	9/6/2022 7:04 PM
773	54947	9/6/2022 6:56 PM
774	54521	9/6/2022 6:53 PM
775	54554	9/6/2022 6:46 PM
776	54554	9/6/2022 6:23 PM
777	54548	9/6/2022 6:04 PM
778	54115	9/6/2022 5:50 PM
779	54554	9/6/2022 5:30 PM
780	54512	9/6/2022 5:28 PM
781	53590	9/6/2022 5:13 PM
782	54174	9/6/2022 5:07 PM
783	53027	9/6/2022 4:53 PM
784	54540	9/6/2022 4:29 PM
785	54540	9/6/2022 4:15 PM
786	55331	9/6/2022 3:56 PM
787	54554	9/6/2022 3:41 PM
788	53219	9/6/2022 2:59 PM
789	53226	9/6/2022 2:58 PM
790	54311	9/6/2022 2:58 PM
791	54403	9/6/2022 2:21 PM
792	54501	9/6/2022 2:10 PM
793	53012	9/6/2022 2:01 PM

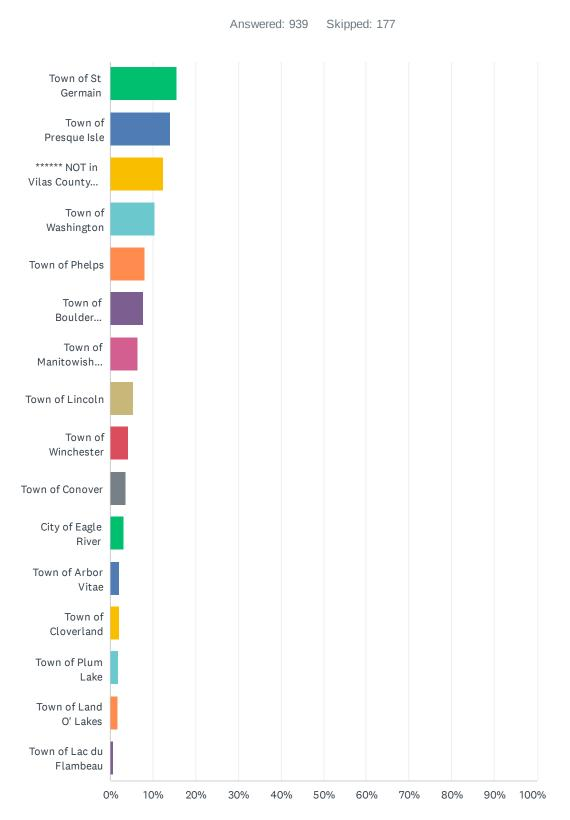
794	54942	9/6/2022 1:47 PM
795	54162	9/6/2022 1:42 PM
796	60190	9/6/2022 1:34 PM
797	54521	9/6/2022 1:29 PM
798	54519	9/6/2022 1:16 PM
799	54521	9/6/2022 1:11 PM
800	60416 but looking to relocate to Eagle River	9/6/2022 1:11 PM
801	60655	9/6/2022 12:58 PM
802	53188	9/6/2022 12:58 PM
803	34275	9/6/2022 12:46 PM
804	85020	9/6/2022 12:01 PM
805	53150	9/6/2022 11:10 AM
806	57501	9/6/2022 10:48 AM
807	54173	9/6/2022 9:23 AM
808	53150	9/6/2022 8:39 AM
809	54519	9/6/2022 8:18 AM
810	54554	9/6/2022 8:01 AM
811	61073	9/6/2022 7:57 AM
812	54521	9/6/2022 7:57 AM
813	54554	9/6/2022 7:52 AM
814	54554	9/6/2022 7:46 AM
815	54401	9/6/2022 7:45 AM
816	54554	9/6/2022 7:42 AM
817	54554	9/6/2022 7:33 AM
818	60558	9/6/2022 7:30 AM
819	54540	9/6/2022 7:26 AM
820	54554	9/6/2022 7:19 AM
821	60056	9/6/2022 7:12 AM
822	54115	9/6/2022 6:55 AM
823	54501	9/6/2022 6:55 AM
824	54554	9/6/2022 6:52 AM
825	62629	9/6/2022 6:51 AM
826	60050	9/6/2022 6:25 AM
827	54554	9/6/2022 6:24 AM
828	60142	9/6/2022 6:11 AM
829	54540	9/6/2022 6:11 AM
830	54519	9/6/2022 6:10 AM
831	60439	9/5/2022 11:15 PM

832	54554	9/5/2022 9:45 PM
833	53072	9/5/2022 9:21 PM
834	54904	9/5/2022 7:40 PM
835	53081	9/5/2022 7:24 PM
836	54519	9/5/2022 6:07 PM
837	54558	9/5/2022 4:34 PM
838	53202	9/5/2022 4:30 PM
839	54557	9/5/2022 2:01 PM
840	54554	9/5/2022 1:02 PM
841	54519	9/5/2022 11:16 AM
842	97123	9/5/2022 11:03 AM
843	60005	9/5/2022 10:00 AM
844	54658	9/5/2022 8:30 AM
845	54216	9/4/2022 11:12 PM
846	53050	9/4/2022 10:38 PM
847	5r904	9/4/2022 8:56 PM
848	54521	9/4/2022 5:00 PM
849	54558	9/4/2022 10:41 AM
850	54521	9/4/2022 7:49 AM
851	54621	9/4/2022 1:18 AM
852	53045	9/3/2022 10:05 PM
853	54952	9/3/2022 9:52 PM
854	54401	9/3/2022 9:43 PM
855	54519	9/3/2022 6:41 PM
856	53188	9/3/2022 5:39 PM
857	61081-9119	9/3/2022 5:06 PM
858	53597	9/3/2022 4:55 PM
859	54521	9/3/2022 4:29 PM
860	61434	9/3/2022 2:42 PM
861	54521	9/3/2022 2:36 PM
862	54554	9/3/2022 2:21 PM
863	54568	9/3/2022 12:43 PM
864	53005	9/3/2022 11:07 AM
865	92870	9/3/2022 8:23 AM
866	53051	9/3/2022 7:57 AM
867	54658	9/3/2022 6:32 AM
868	54558	9/2/2022 10:42 PM
869	54558	9/2/2022 10:33 PM

870	54521	9/2/2022 10:21 PM
871	54521	9/2/2022 8:00 PM
872	54751	9/2/2022 7:24 PM
873	54521	9/2/2022 5:47 PM
874	53964	9/2/2022 5:22 PM
875	53022	9/2/2022 5:14 PM
876	53543	9/2/2022 5:02 PM
877	54313	9/2/2022 4:54 PM
878	53183	9/2/2022 4:46 PM
879	54025	9/2/2022 4:46 PM
880	54161	9/2/2022 4:27 PM
881	54428	9/2/2022 4:05 PM
882	53073	9/2/2022 4:03 PM
883	54558	9/2/2022 3:55 PM
884	53565	9/2/2022 3:50 PM
885	53066	9/2/2022 3:44 PM
886	54409	9/2/2022 3:39 PM
887	54521	9/2/2022 3:12 PM
888	49855	9/2/2022 3:10 PM
889	61434	9/2/2022 2:52 PM
890	54568	9/2/2022 2:47 PM
891	54956	9/2/2022 2:44 PM
892	54521	9/2/2022 2:19 PM
893	53132	9/2/2022 1:49 PM
894	54406	9/2/2022 1:45 PM
895	53040	9/2/2022 1:40 PM
896	54521	9/2/2022 1:37 PM
897	53546	9/2/2022 1:32 PM
898	54554	9/2/2022 1:26 PM
899	54568	9/2/2022 1:23 PM
900	61088	9/2/2022 12:49 PM
901	54171	9/2/2022 12:48 PM
902	54656	9/2/2022 12:39 PM
903	54511	9/2/2022 12:32 PM
904	54519	9/2/2022 12:31 PM
905	54521	9/2/2022 12:28 PM
906	61103	9/2/2022 12:27 PM
907	53012	9/2/2022 12:27 PM

908	60102	9/2/2022 12:26 PM
909	54521	9/2/2022 12:25 PM
910	34481	9/2/2022 12:25 PM
911	53139	9/2/2022 12:17 PM
912	53555	9/2/2022 12:07 PM
913	53562	9/2/2022 12:04 PM
914	54521	9/2/2022 11:59 AM
915	54981	9/2/2022 11:59 AM
916	54501	9/2/2022 11:53 AM
917	60002	9/2/2022 11:52 AM
918	54947	9/2/2022 11:51 AM
919	54519	9/2/2022 11:42 AM
920	54521	9/2/2022 11:04 AM
921	54521	9/2/2022 11:01 AM
922	54540	9/2/2022 10:52 AM
923	54545	9/2/2022 9:06 AM
924	54557	9/2/2022 8:34 AM
925	54568	9/1/2022 11:11 PM
926	54540	9/1/2022 3:08 PM
927	54558	9/1/2022 12:15 PM
928	54554	9/1/2022 8:49 AM
929	54568	9/1/2022 8:20 AM
930	54548	9/1/2022 7:20 AM
931	54568	8/31/2022 6:20 PM
932	54568	8/31/2022 3:04 PM
933	54512	8/30/2022 11:21 AM
934	54521	8/29/2022 7:18 PM
935	54521	8/29/2022 3:44 PM
936	54548	8/29/2022 2:50 PM
937	54568	8/27/2022 8:39 AM
938	54521	8/26/2022 4:22 PM
939	54519	8/26/2022 11:23 AM

# Q61 What municipality is your VILAS COUNTY home or summer home located?



ANSWER CHOICES	RESPONSES	
Town of St Germain	15.55%	146
Town of Presque Isle	14.06%	132
****** NOT in Vilas County. ******	12.46%	117
Town of Washington	10.44%	98
Town of Phelps	8.20%	77
Town of Boulder Junction	7.77%	73
Town of Manitowish Waters	6.39%	60
Town of Lincoln	5.32%	50
Town of Winchester	4.26%	40
Town of Conover	3.73%	35
City of Eagle River	3.30%	31
Town of Arbor Vitae	2.13%	20
Town of Cloverland	2.13%	20
Town of Plum Lake	1.92%	18
Town of Land O' Lakes	1.70%	16
Town of Lac du Flambeau	0.64%	6
TOTAL		939